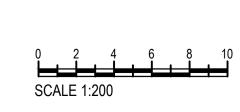
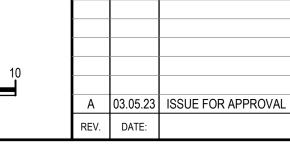


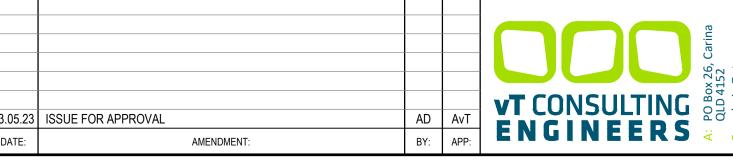
**LEGEND** —— EXISTING PROPERTY BOUNDARY EXISTING EASEMENT BOUNDARY **EXISTING CONTOUR - MAJOR** — — — EXISTING CONTOUR - MINOR DEMOLISHED BUILDING EXISTING BUILDING — · · · — · · · — EXISTING KERB AND CHANNEL — · — · — EXISTING KERB EXISTING RETAINING WALL EXISTING STORMWATER DRAINAGE RW — EXISTING ROOFWATER DRAINAGE **EXISTING SEWER EXISTING WATER EXISTING ELECTRICAL** EXISTING ELEC. OVERHEAD **EXISTING COMMUNICATIONS** X X X X ABANDON EXISTING SERVICE PROPERTY BOUNDARY EASEMENT BOUNDARY CONTOUR - MAJOR — — — 1.20— — CONTOUR - MINOR BUILDING ---- EARTHWORKS BOTTOM OF BATTER RETAINING WALL — // — // — FENCE - TYPE 1 STORMWATER DRAINAGE ---- ROOFWATER DRAINAGE ---- SUBSOIL DRAIN **SEWER** \_\_\_\_\_ W \_\_\_\_ W \_\_\_\_ WATER EXISTING SURFACE LEVEL (ESL) + RL0.00 FINISHED SURFACE LEVEL (FSL) NEW CROSSOVER HATCH NEW FOOTPATH HATCH

LAYOUT PLAN











	SCALE:	AS SHOWN	DRAWN:	AD	PROJE
	SHEET SIZE	: A1	DESIGN:	ZL	
MS	DATUM:	AHD	CHECKED:	ZL	
EL	COPYRIGHT: THIS DOCUMENT IS AND SHALL REMAIN THE PROPERTY OF VT CONSULTING ENGINEERS. THIS DOCUMENT MAY ONLY BE USED FOR THE PURPOSE FOR WHICH IT WAS COMMISSIONED AND IN		APPROVED:		DRAWI
	ACCORDANCE W	/ITH THE TERMS OF ENGAGEMENT.			

CHILDCARE DEVELOPMENT 61 DARLEY STREET, MONA VALE

22379

REV.:

DRAWING No.: P300 PRELIMINARY

AWING TITLE: PRELIMINARY SERVICES LAYOUT PLAN ACCORDANCE WITH THE TERMS OF ENGAGEMENT.
UNAUTHORISED USE OF THIS DOCUMENT IN ANY
FORM WHATSOEVER IS PROHIBITED. ©