10-12 BOONDAH ROAD AND 6 JACKSON ROAD AND BOONDAH PLAYING FIELDS - PLANNING PROPOSAL

WARRIEWOOD

Project Number 219071

10-12 BOONDAH RD AND 6 JACKSONS RD, WARRIEWOOD

Date Plotted 23-Aug-19 12:22:45 PM

COVER PAGE PP-000



EXISTING VIEW FROM BOONDAH ROAD

Project Number 219071

WARRIEWOOD
10-12 BOONDAH RD AND 6 JACKSONS RD, WARRIEWOOD

Date Plotted 23-Aug-19 12:22:46 PM
Date Issued 23.08.19

EXISTING BOONDAH ROAD

PP-001



ARTIST IMPRESSION FROM BOONDAH ROAD

WARRIEWOOD
10-12 BOONDAH RD AND 6 JACKSONS RD, WARRIEWOOD

Date Plotted 23-Aug-19 12:22:46 PM

INDICATIVE BOONDAH ROAD PLANNING PROPOSAL



1. SITE



2. ADJOINING RESIDENTIAL DEVELOPMENT



3. ADJOINING RESIDENTIAL DEVELOPMENT



4. NEAR-BY PLAYING FIELDS



5. ADJOINING SHOPPING CENTRE (WARRIEWOOD SQUARE)



6. NEAR-BY B-LINE BUS STOP (PITTWATER ROAD)



7. NEAR-BY BUS STOPS (JACKSONS ROAD)





Date Plotted 23-Aug-19 12:22:47 PM Date Issued 23.08.19

Project Number 219071





Project Number 219071

Status		
Date Plotted	23-Aug-19 12:22:48 PM	 PN
Date Issued	23.08.19	(Y ,)
Scale	@A3	
سئسا		 0mm

EXISTING AERIAL

PP-005



Project Number 219071

Date Plotted 23-Aug-19 12:22:49 PM Date Issued 23.08.19

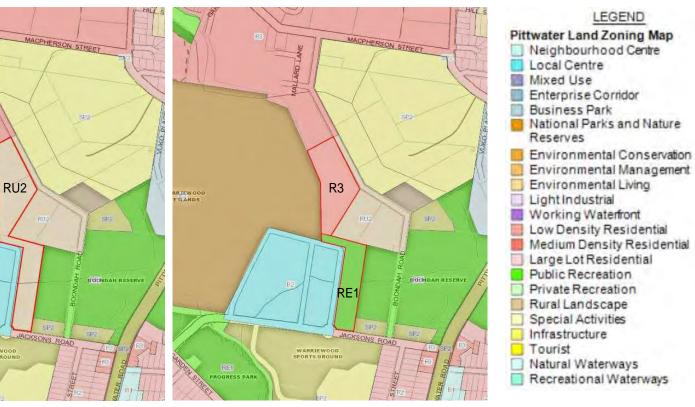
SITE ANALYSIS DIAGRAM

PP-006

BUCHAN



SITE LOCATION - AERIAL



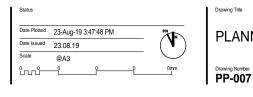
CURRENT LAND ZONING PROPOSED LAND ZONING R3(MEDIUM DENSITY RESIDENTIAL & RE1(PUBLIC RECREATION) RU2(RURAL LANDSCAPE)



8.5m

8.5m

Project Number 219071



PLANNING CONTROL

15m

PROPOSED HEIGHT LIMIT

15m

BUCHAN

LEGEND

AREA 1, Refer to Clause 4.3(2C)
AREA 2, Refer to Clause 4.3(2C)
AREA 3, Refer to Clause 4.3(2C)

AREA 4, Refer to Clause 4.3(2C) AREA 5, Refer to Clause 4.3(2E) AREA 6, Refer to Clause 4.3(2F) Pittwater Height of Buildings

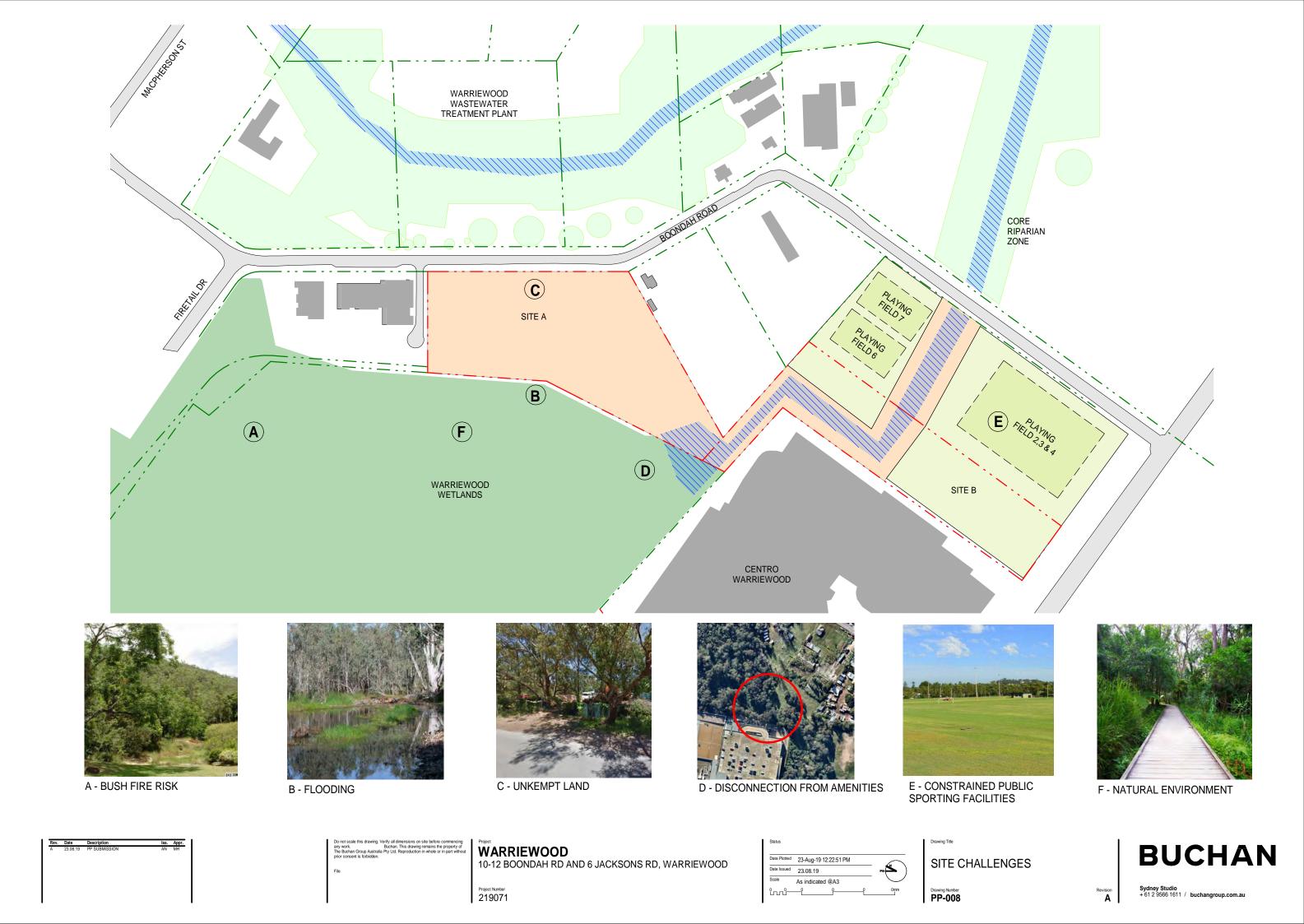
Pittwater Height of Buildings

Area Map

■ B

C ■ G ■ H 8 K 10.5 L

11 M 11.5 N 13








A - BUSHFIRE RISK REDUCED VEGETATION, SETBACK AND MAINTENANCE



B - RAISED ROAD RL TO FPL



C - REVITALISED LANDSCAPE



D - NEW ADDITIONAL PLAYING FIELDS



E - BUSH OUTLOOK

PP-009

Oo not scale this drawing. Verify all dimensions on site before commencing any work. Buchan. This drawing remains the property of The Buchan Group Australia Pty Ltd. Reproduction in whole or in part with prior consent is forbidden.

WARRIEWOOD
10-12 BOONDAH RD AND 6 JACKSONS RD, WARRIEWOOD

Date Pictied 23-Aug-19 12:23:01 PM

Date Issued 23.08.19

Scale As indicated @A3

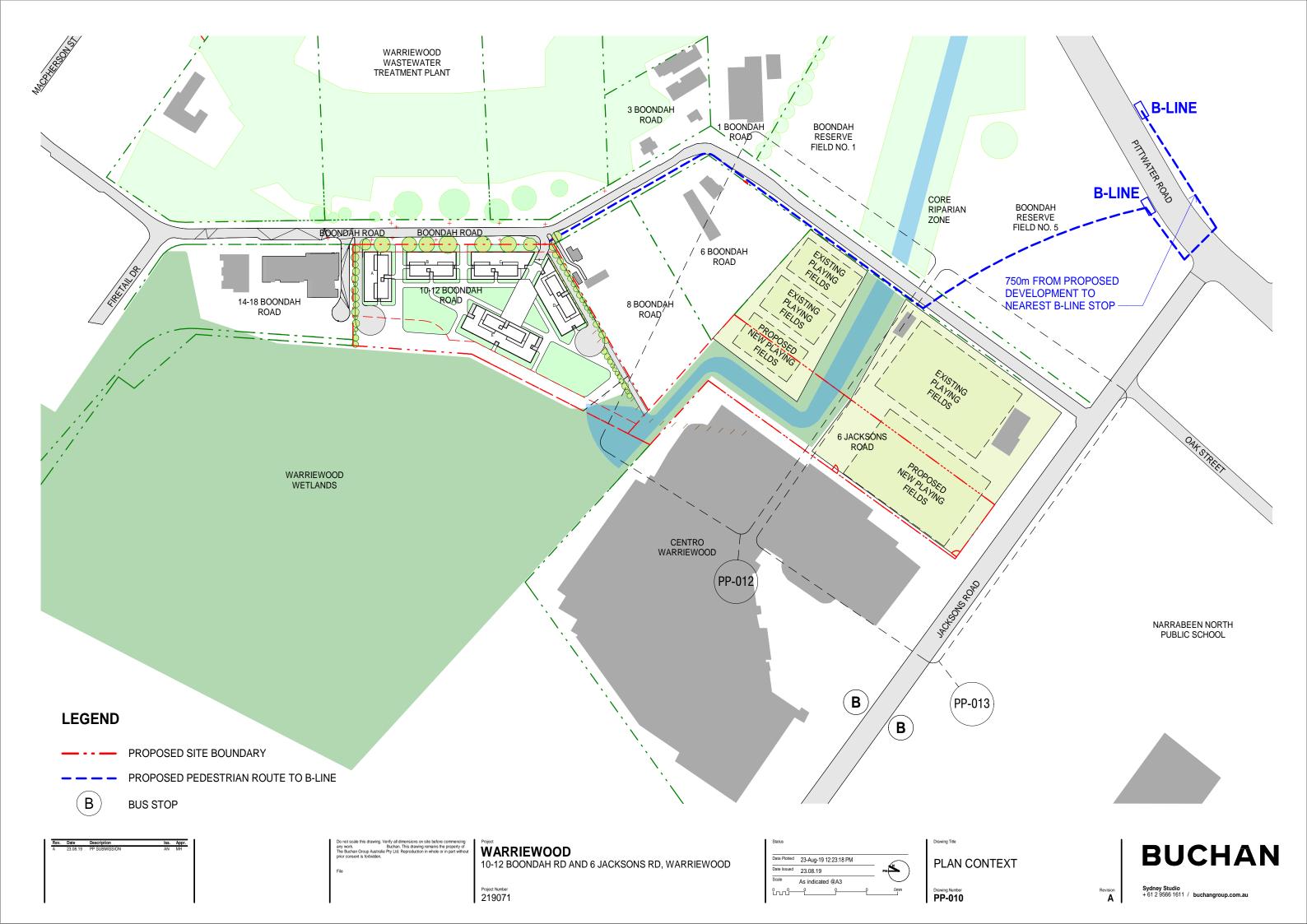
SITE OPPORTUNITIES

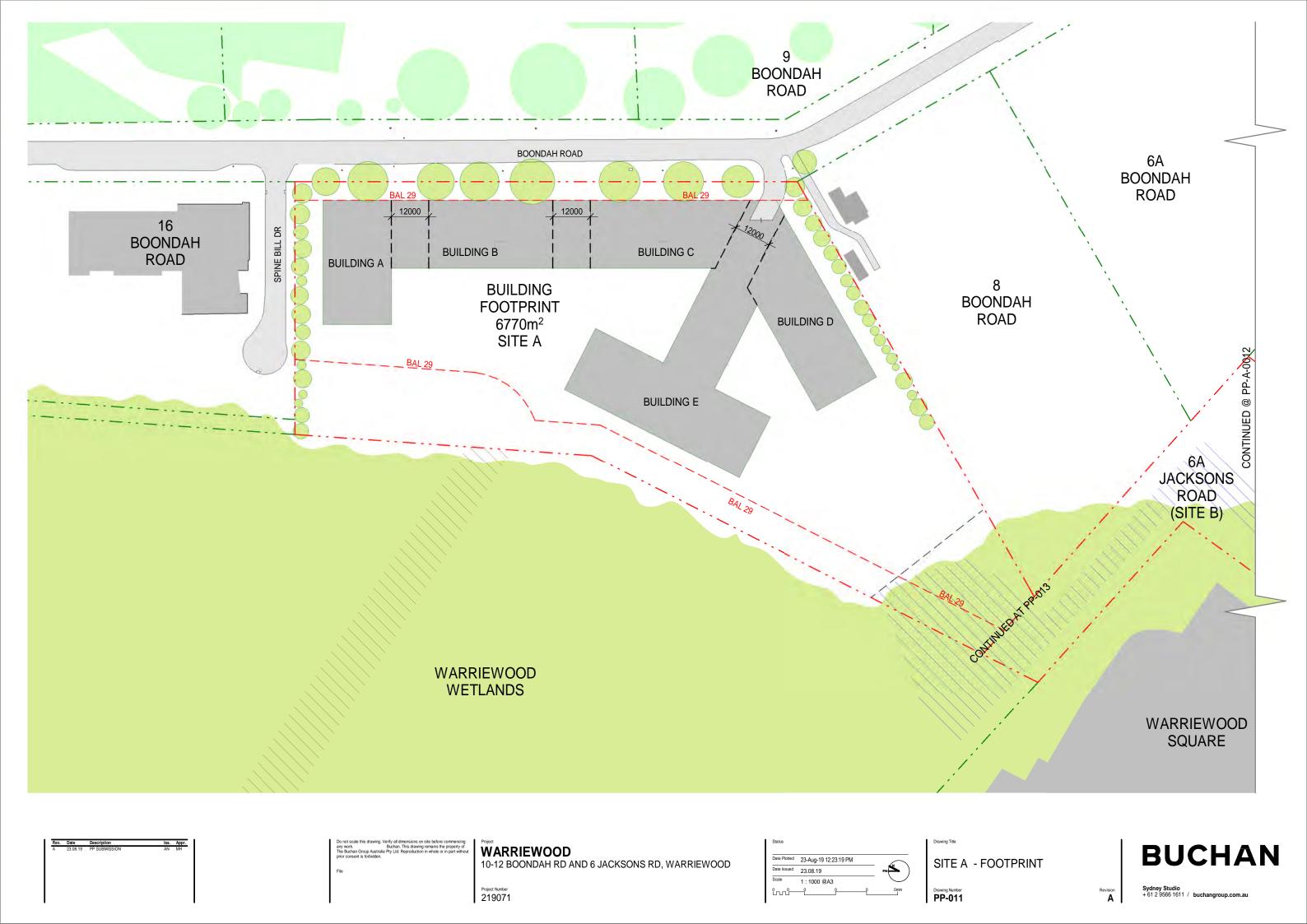
BUCHAN

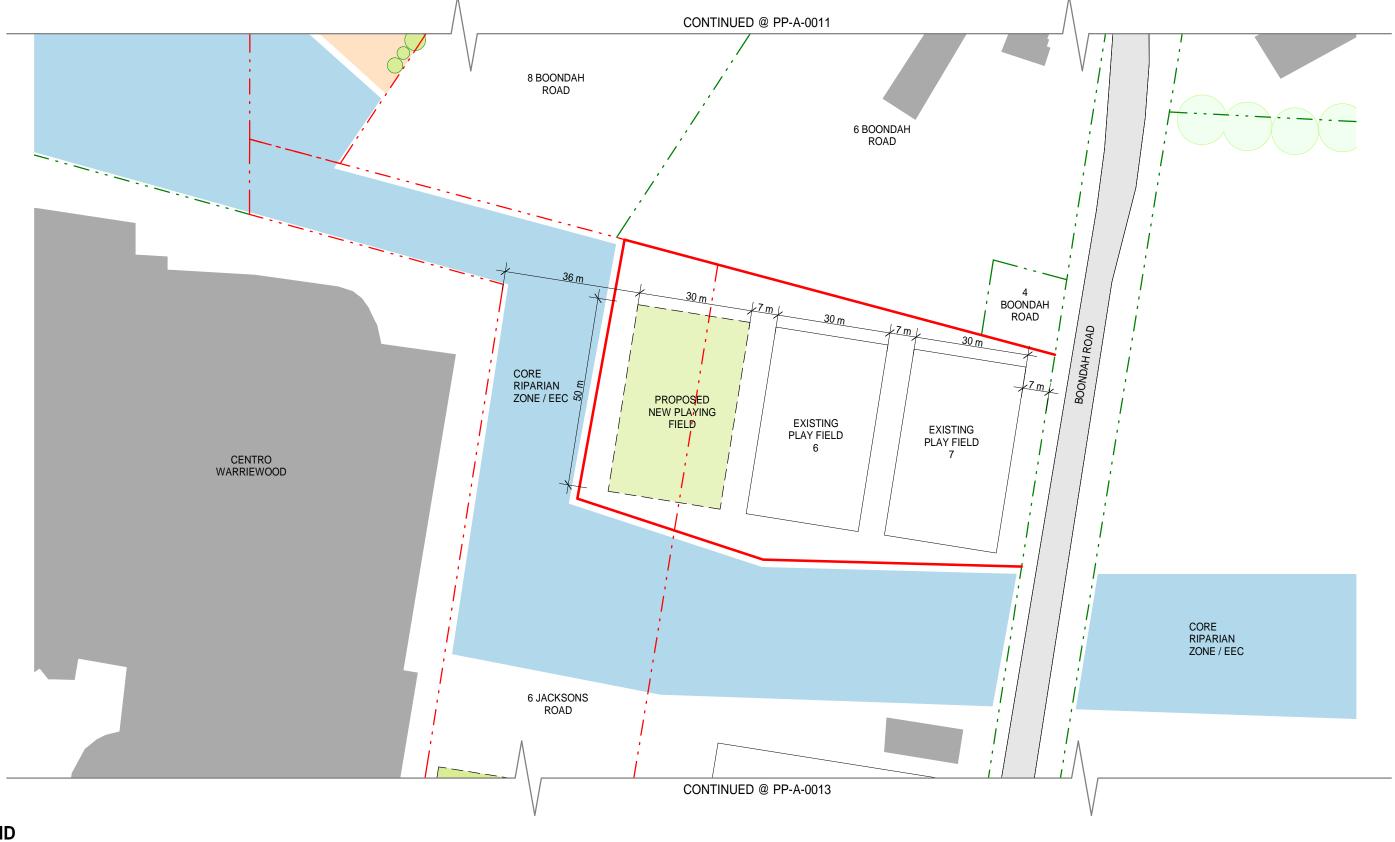
Sydney Studio + 61 2 9566 1611 / buchangroup.com.au



Project Number 219071







LEGEND

PROPOSED SITE BOUNDARY

SOCCER FIELD AND BUFFER ZONES

CORE RIPARIAN ZONE /
ENDANGERED ECOLOGICAL
COMMUNITY

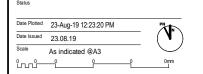
PERIMETER FENCE



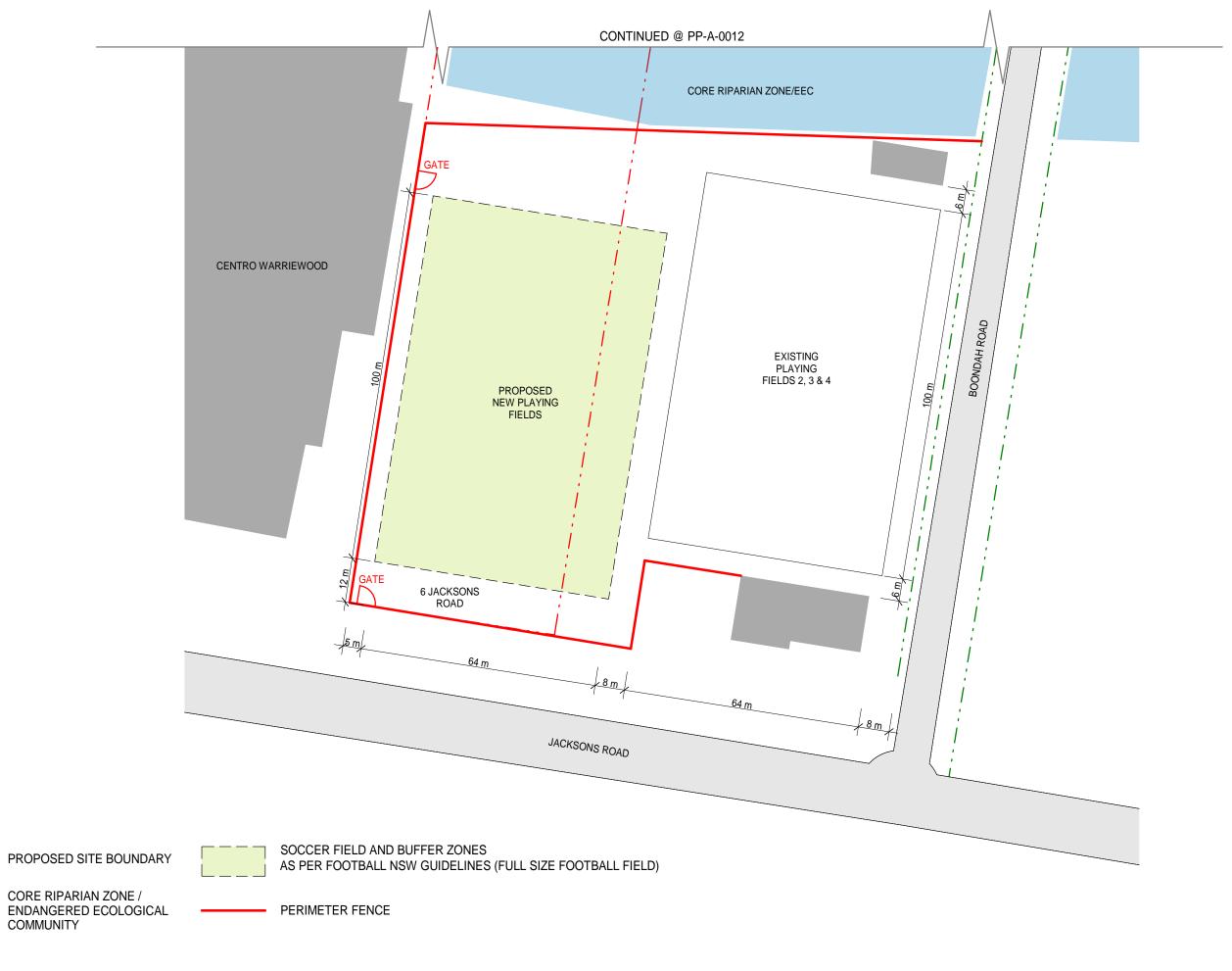
Do not scale this drawing. Verify all dimensions on site before commencing any work. Buchan. This drawing remains the property of The Buchan Group Australia Pty Ltd. Reproduction in whole or in part witho prior consent is forbidden.

> Project Number 219071

WARRIEWOOD
10-12 BOONDAH RD AND 6 JACKSONS RD, WARRIEWOOD



BOONDAH RESERVE 6,7 - NEW FIELD CONCEPT
Drawing Number PP-012





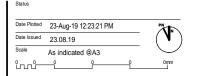
LEGEND

Dollini state us uramig, venirja uniteristrio un rape teoride comerciary work.

Buchan. This drawing remains the property of The Buchan Group Australia Pty Ltd. Reproduction in whole or in part with prior consent is forbidden.

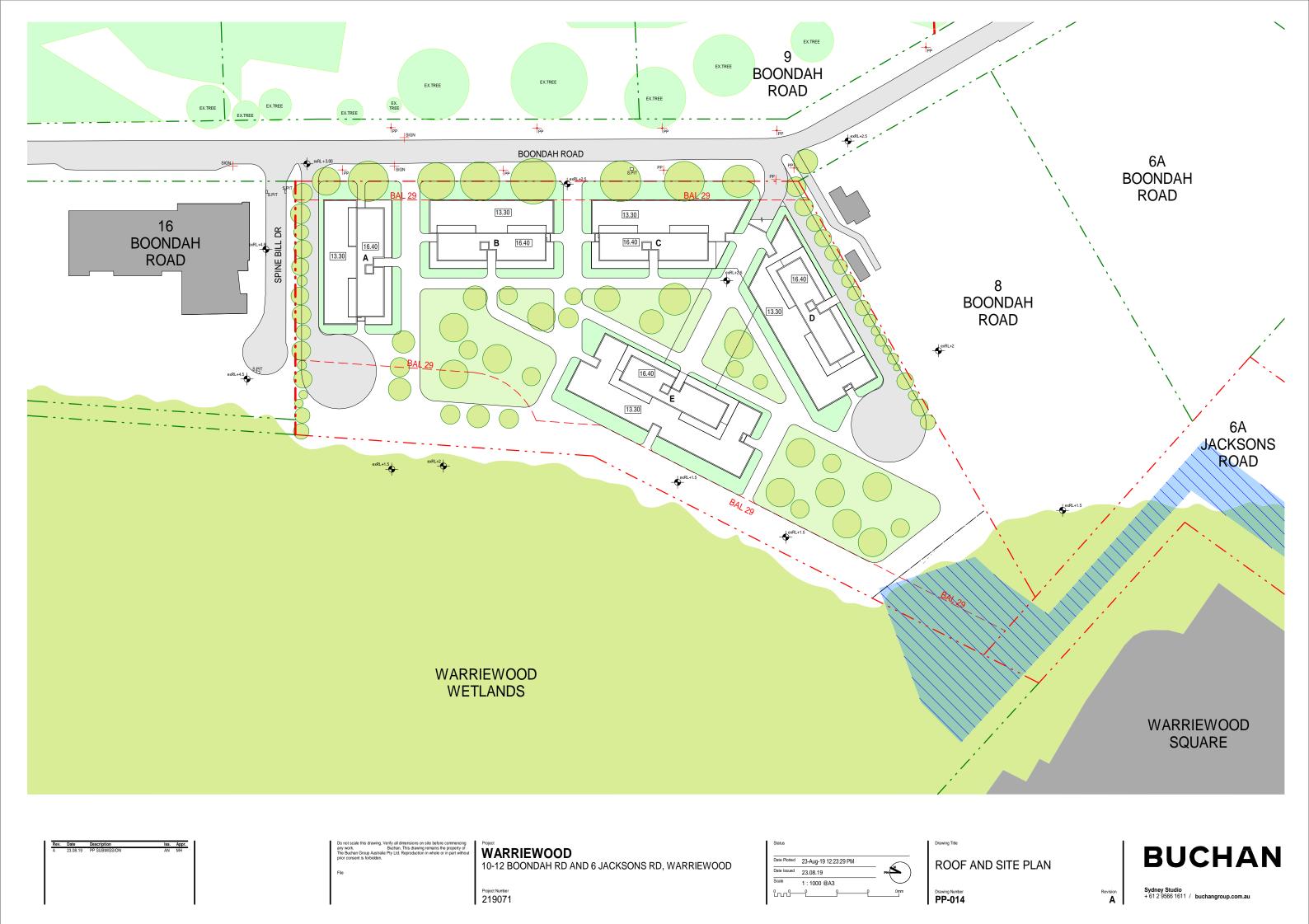
WARRIEWOOD
10-12 BOONDAH RD AND 6 JACKSONS RD, WARRIEWOOD

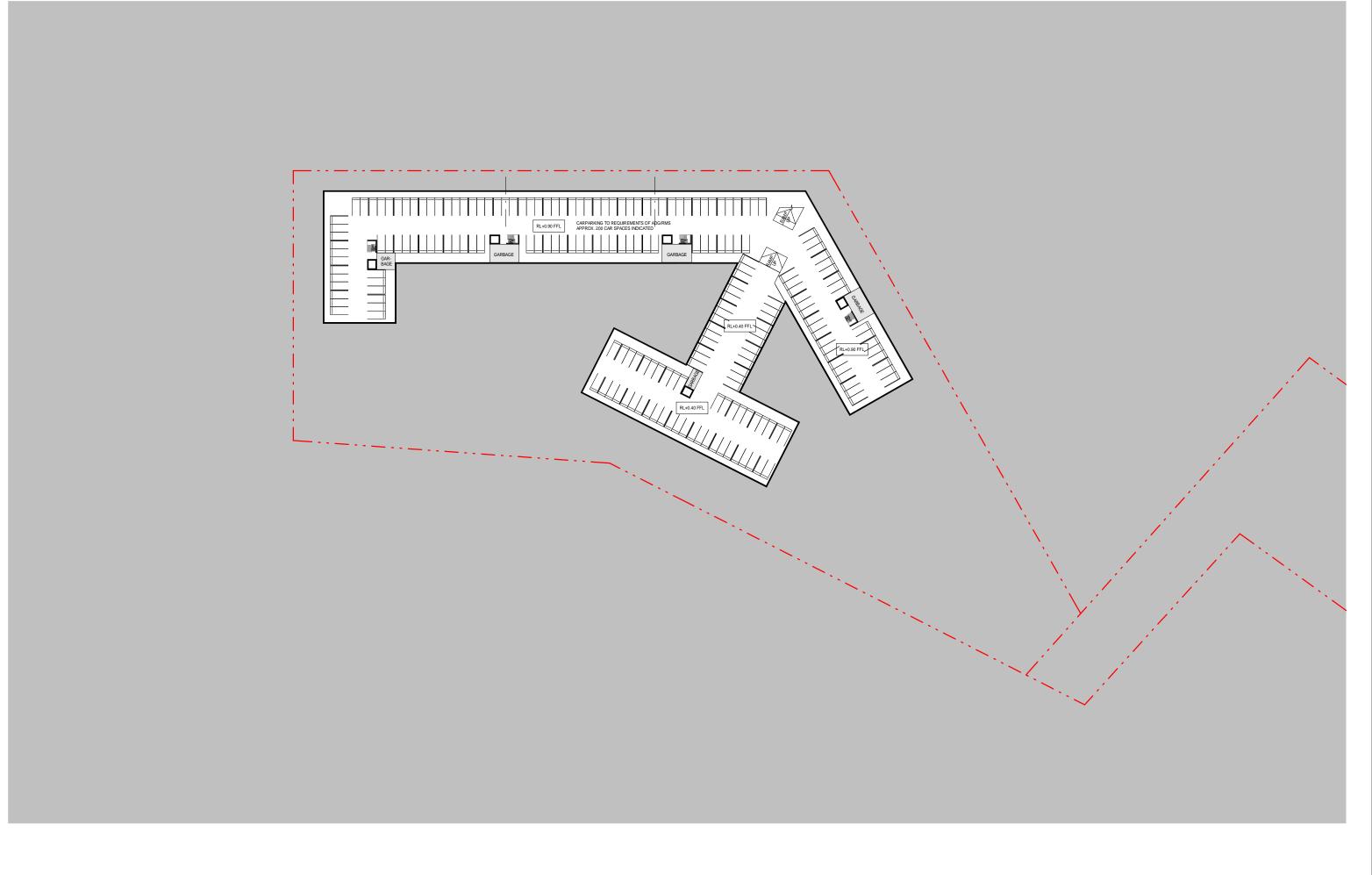
Project Number 219071 Date Issued 23.08.19
Scale As indicated @A3



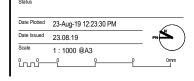
BOONDAH RESERVE 2,3,4 - NEW FIELD CONCEPT
Drawing Number PP-013

BUCHAN





Project Number 219071



BASEMENT PLAN

PP-015

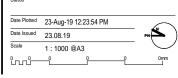
BUCHAN





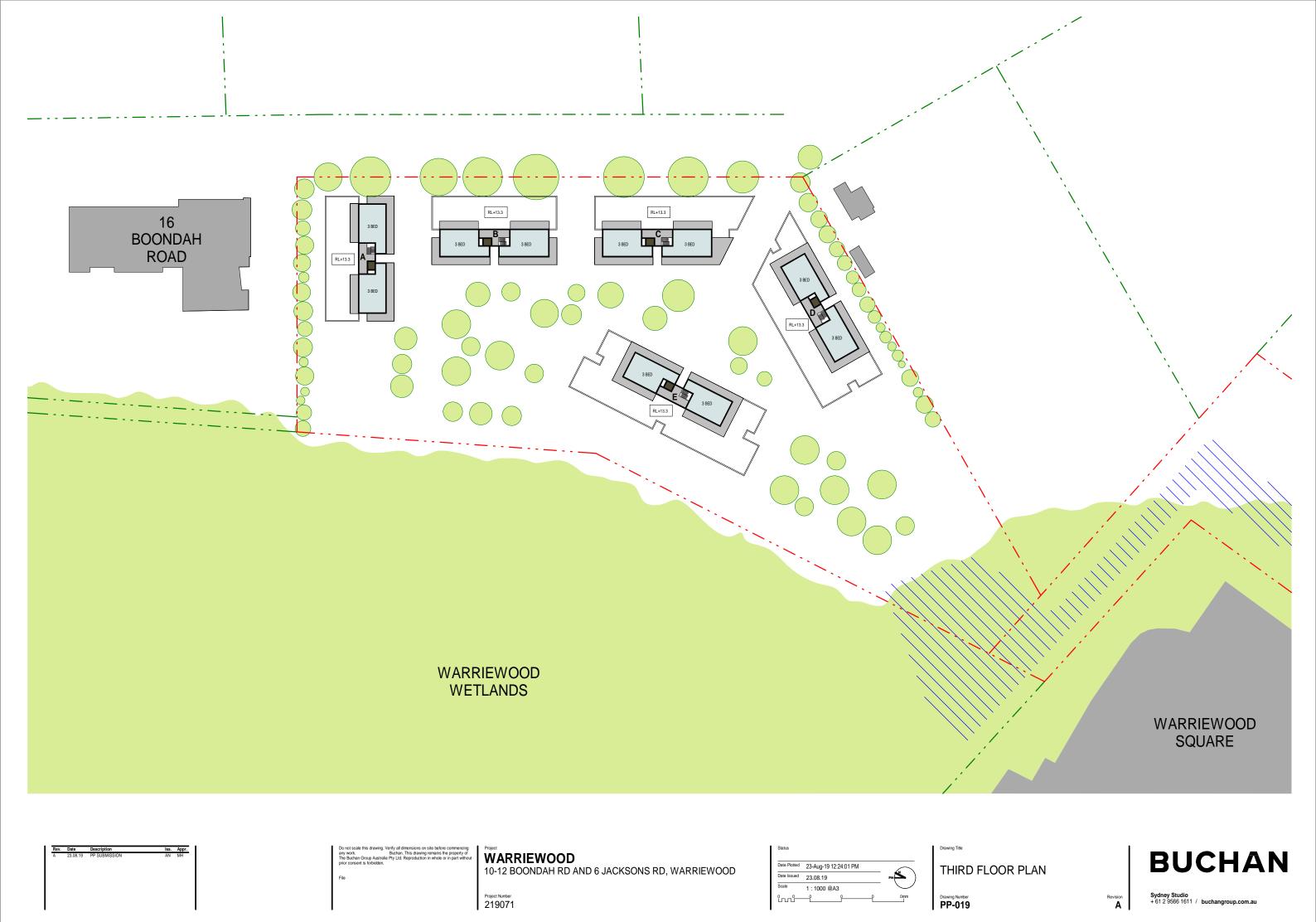


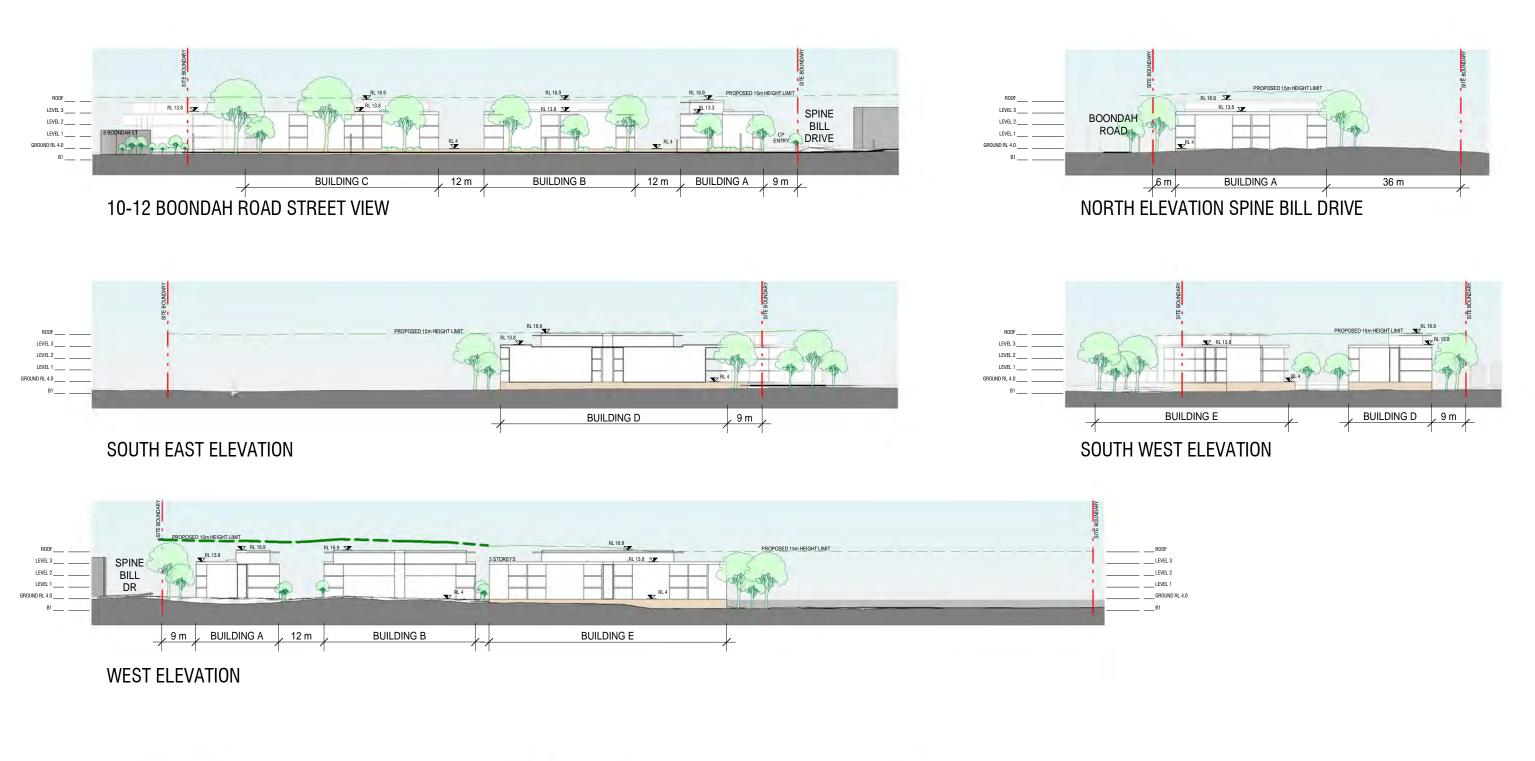
Project Number 219071

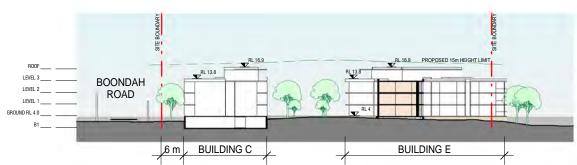


SECOND FLOOR PLAN

PP-018

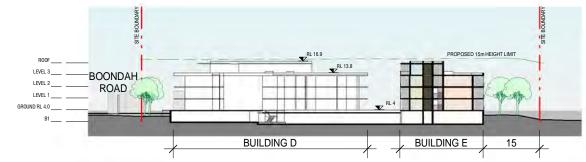






SECTION BETWEEN BUILDING B AND BUILDING C



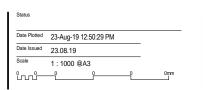


SECTION BETWEEN BUILDING C & D AND THROUGH BUILDING E



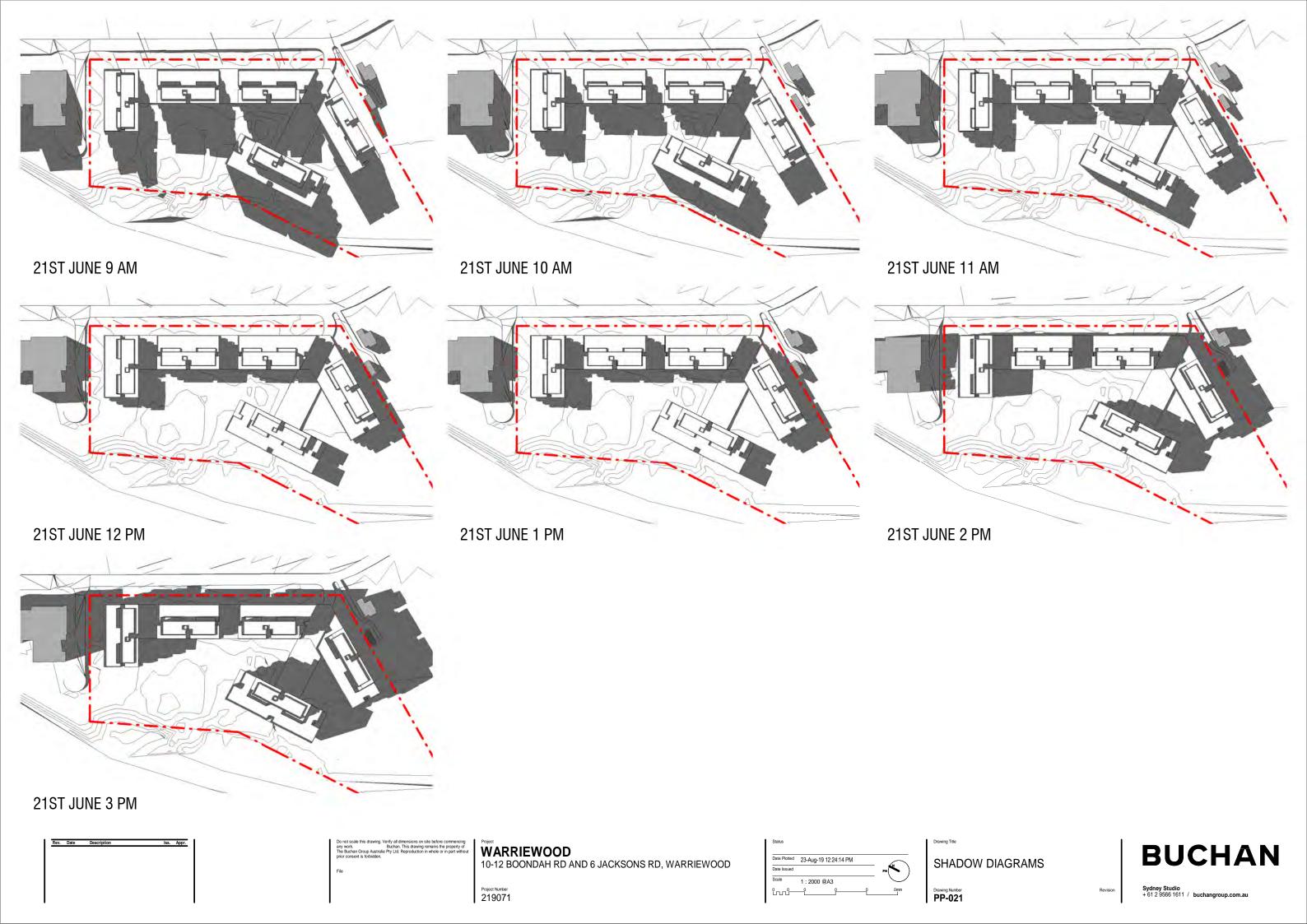


WARRIEWOOD 10-12 BOONDAH RD AND 6 JACKSONS RD, WARRIEWOOD Project Number 219071



ELEVATIONS / SECTIONS PP-020






SEPP65

BUILDINGS	Carspaces	1bed	2bed	3bed	TOTAL
	Appr.NSA	55 m²	85 m²	120 m ²	
	%	10%	58%	32%	
Building A		0	12	8	20
Building B		0	12	8	20 20
Building C		0	15	8	23
Building D		6	15	8	29
Building E		6	18	8	23 29 32
TOTAL		12	72	40	124

	Solar			X-Vent	
No. of 3hrs+	%	Complies	No. X-vent	%	Complies
17	85%	YES	14	70%	YES
16	80%	YES	14	70%	YES
19	83%	YES	14	61%	YES
21	72%	YES	20	69%	YES
32	100%	YES	20	63%	YES
105	84%	YES	82	66%	YES

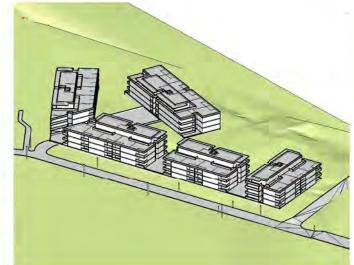
RMS Cars per unit 60 Totals 158

CARSPACES Resident spaces			Cars 158	
TOTAL			183	

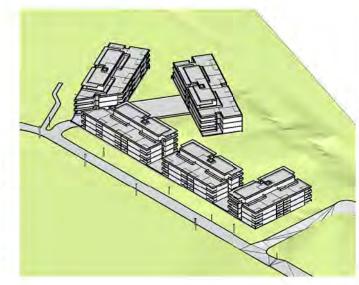




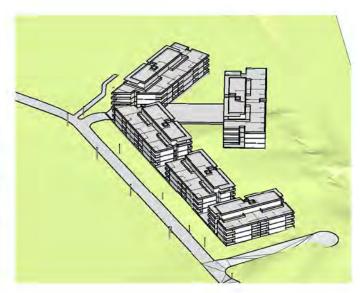
JUNE 21st 9 AM



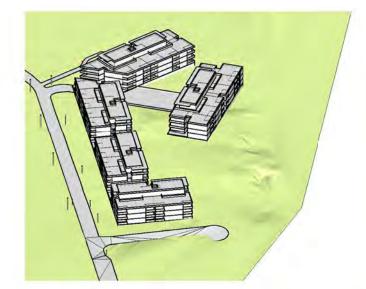
JUNE 21st 10 AM



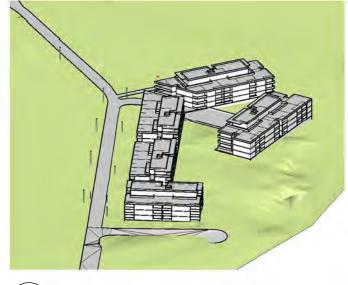
JUNE 21st 11 AM



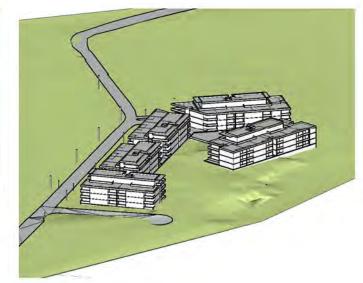
JUNE 21st 12 PM



JUNE 21st 1 PM



VFS 2 PM



VFS 3 PM

Project Number 219071

WARRIEWOOD
10-12 BOONDAH RD AND 6 JACKSONS RD, WARRIEWOOD

Date Plotted 23-Aug-19 12:24:27 PM Date Issued 23.08.19 @A3

SEPP65

BUCHAN

PP-023