CERTIFICATION OF SHADOW DIAGRAMS FOR 54 McCARRS CREEK ROAD, CHURCH POINT

I hereby certify that the shadow diagrams submitted with this proposal are:

lean Stanant

- in accordance with the Survey (prepared by a registered Surveyor) which forms part of this development application;
- drawn to true north;
- indicate shadow cast by the proposal at 9am, 12pm and 3pm on 21 June (winter solstice):
- indicate the shadow cast by existing buildings and structures on the site and on surrounding development.

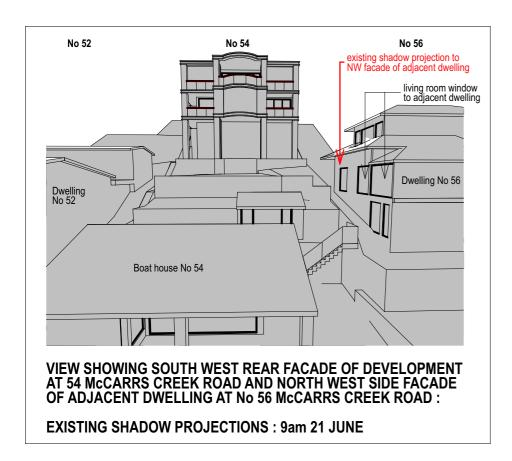
Drawn by

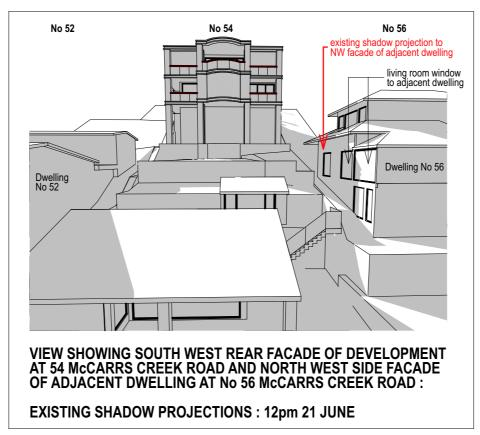
Jean Stewart

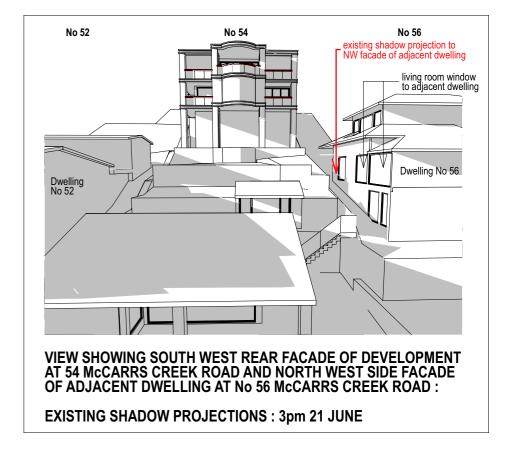
jsa@bigpond.net.au

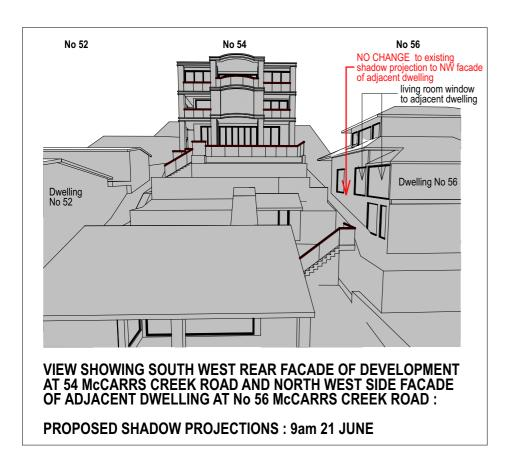
Stewart Design Studio

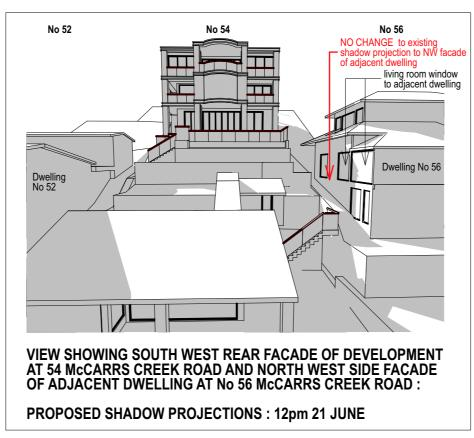
Qualification: (Bachelor of Architecture [University of Natal, South Africa])

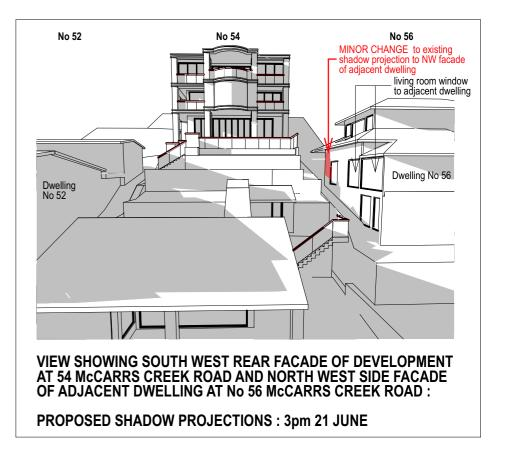












DA APPLICATION:

SHADOW PROJECTIONS: WINTER SOLSTICE

PROPOSED ALTERATIONS AND ADDITIONS TO EXISTING DWELLING AT 54 McCARRS CREEK ROAD, CHURCH POINT

Scale: 1:100

