


ACTION PLANS

m: 0426 957 518 e:operations@actionplans.com.au w: www.actionplans.com.au

s drawing is the copyright of Action Plans and not be altered, reproduced on insmitted in any form or by any means in part or in whole with the written DEVELOPMENT APPLICATION not scale measure from drawings. Figured dimensions are to be used only The Builder/contractor/owner is to ensure that the approved boundary setbacks and approved levels are confirmed and set out by a registered Surveyor prior to components.
All errors and omissions are to be verified by the Builder/Contractor referred to the designer prior to the commencement of works.



_EXISTING RL PROPOSED RL **Brett Jeffries**

PROJECT ADDRESS

9 Taminga Street,

Bayview NSW 2104

DA03

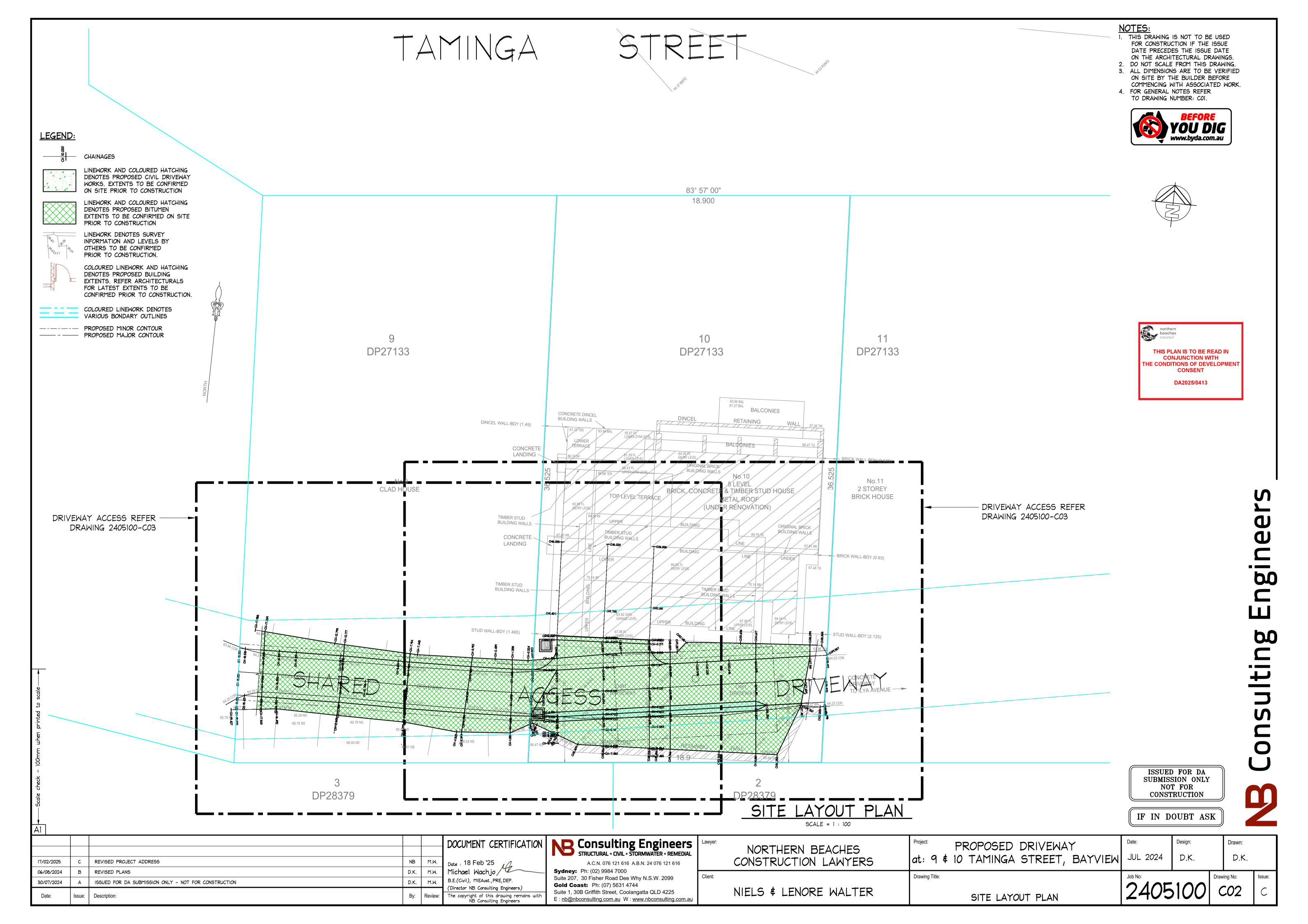
DATE

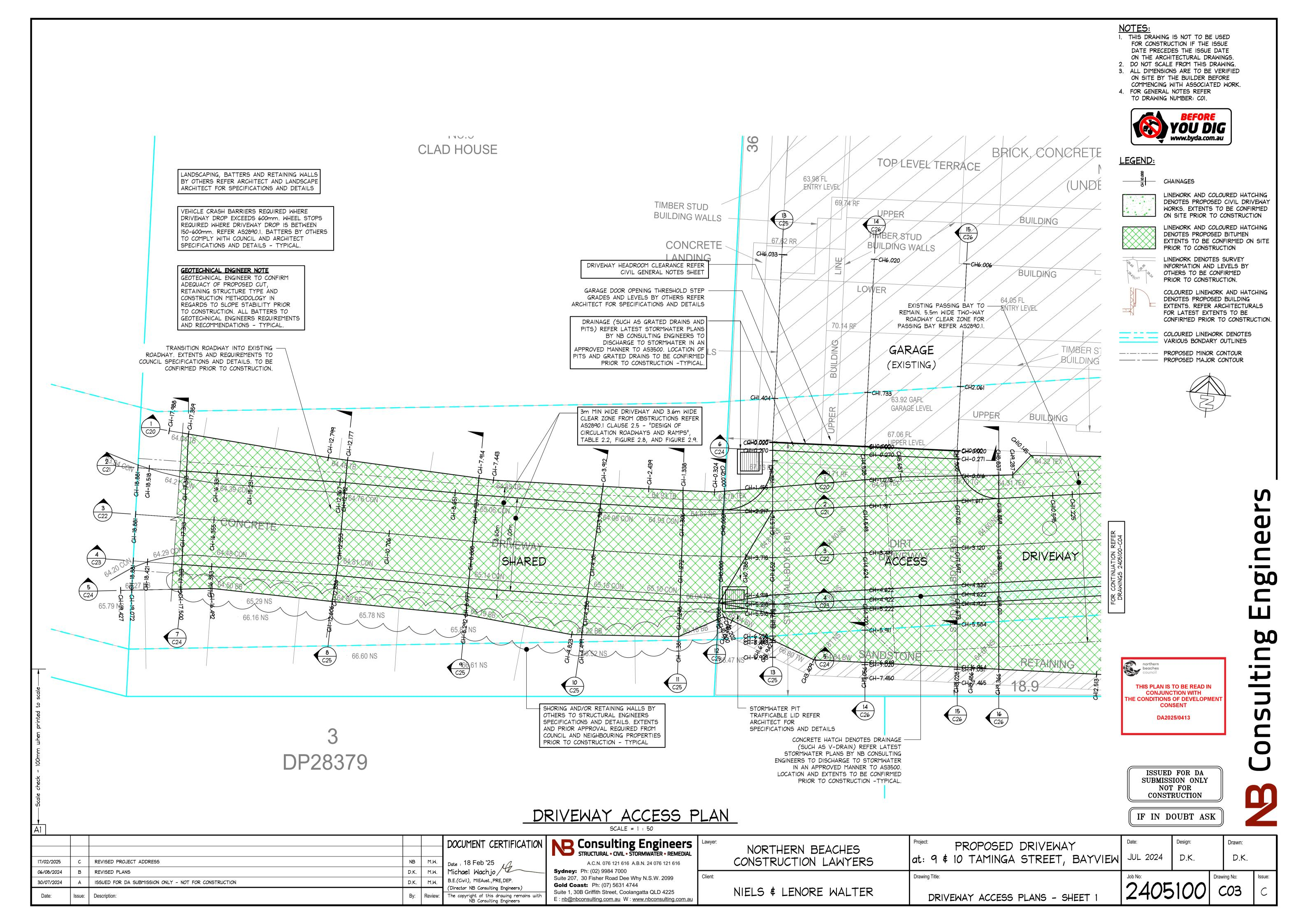
SITE PLAN

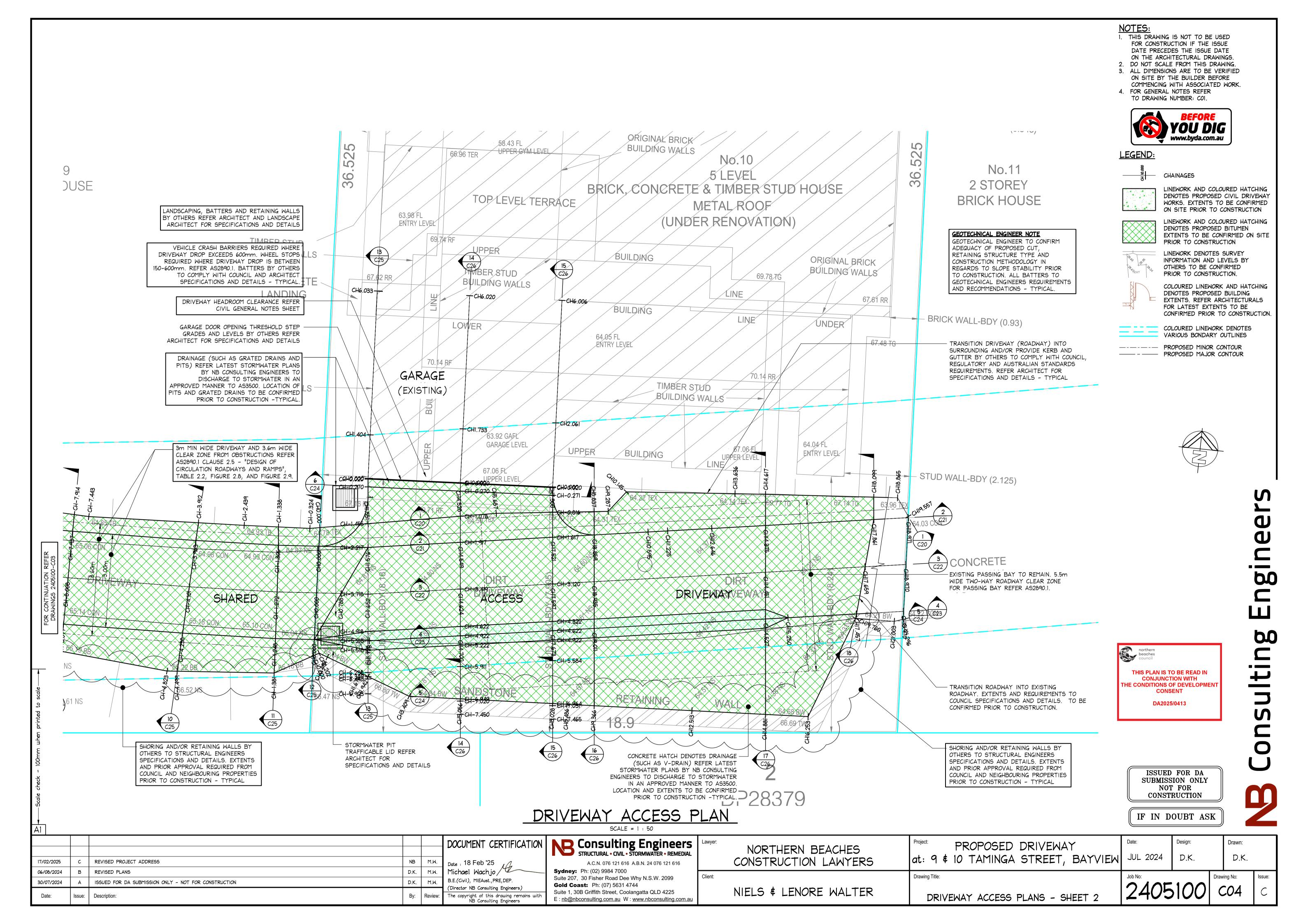
NOTES REGARDING BOUNDARY

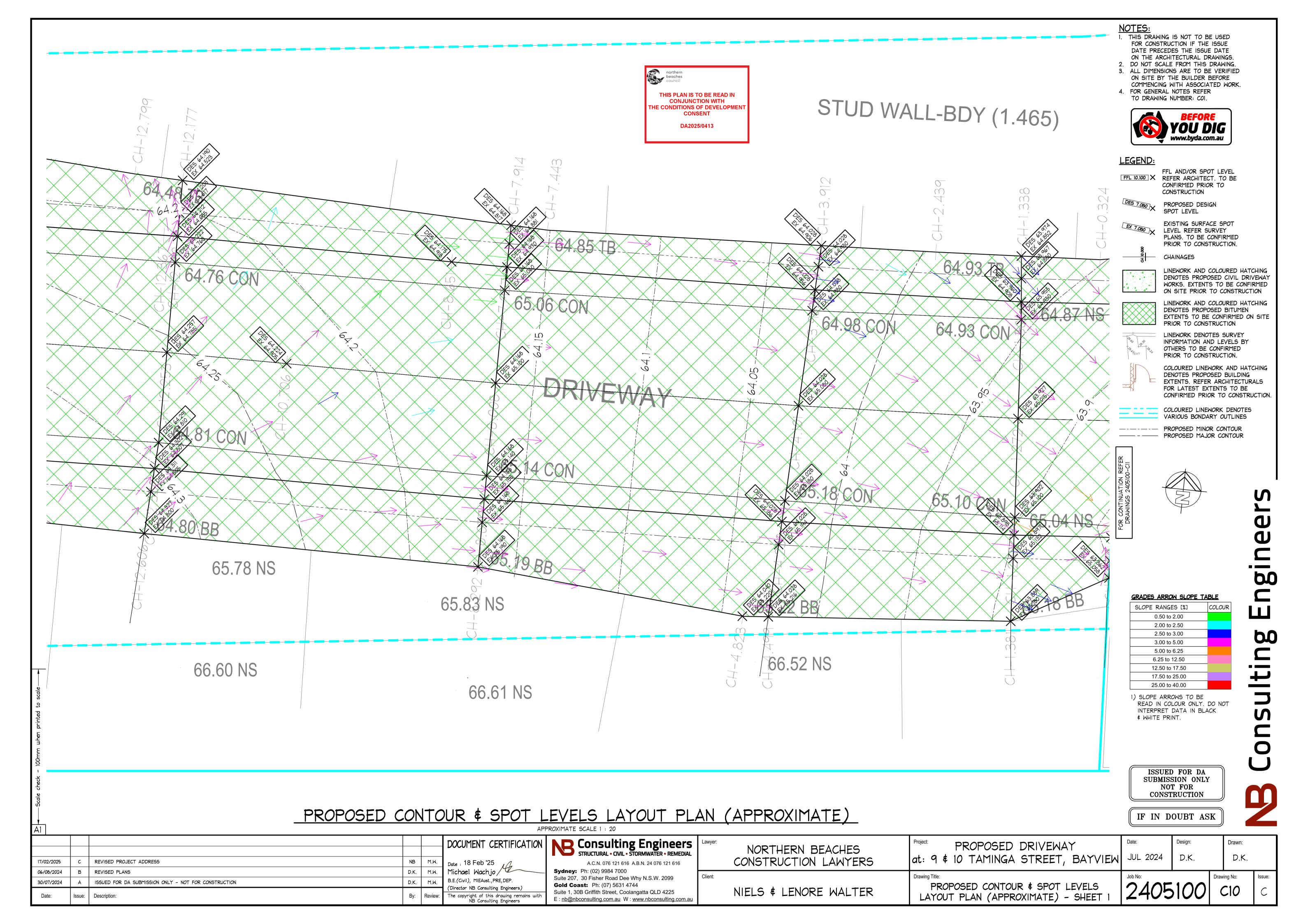
SCALE Tuesday, 15 April 2025 1:200 @A3

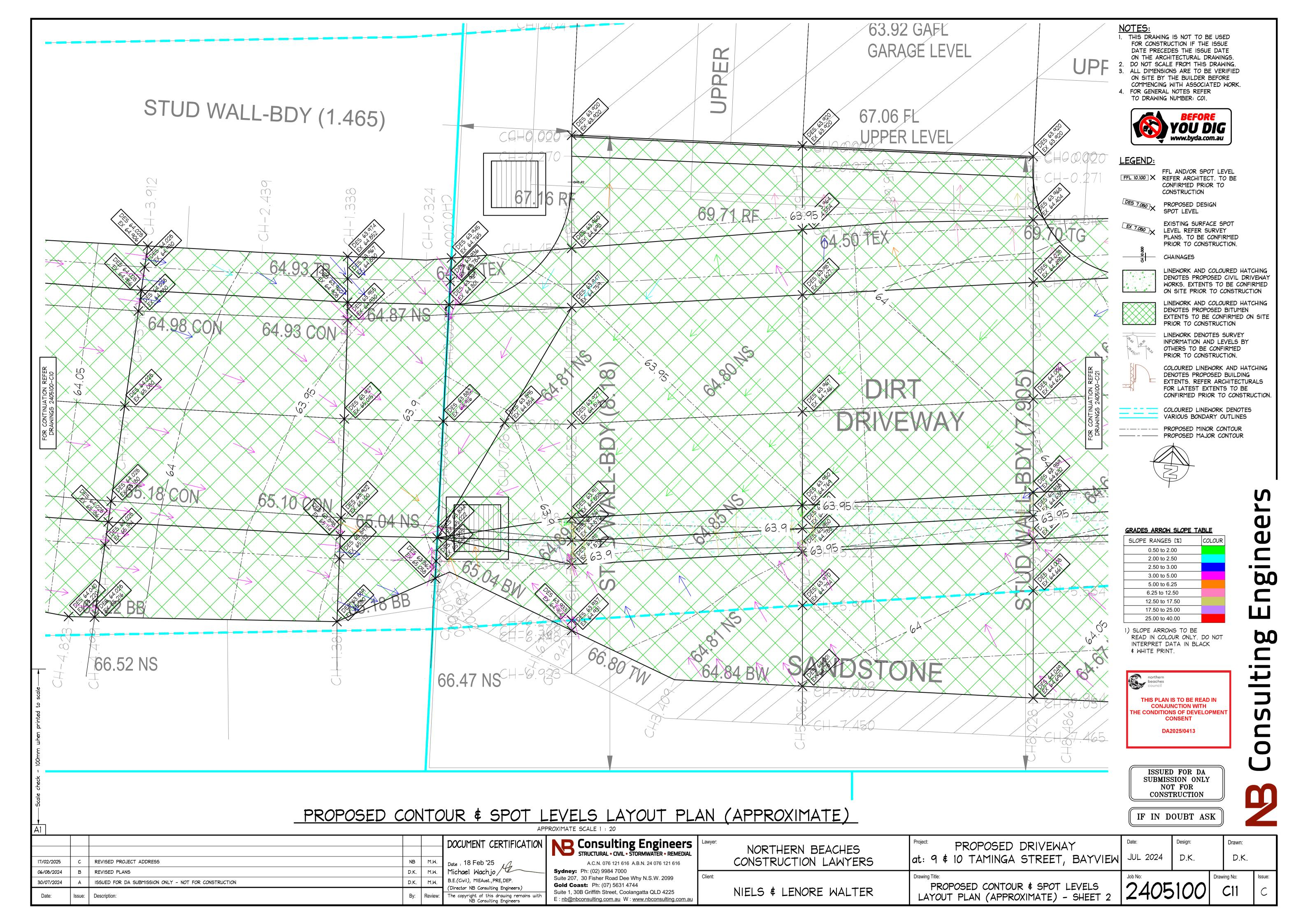












1. THIS DRAWING IS NOT TO BE USED FOR CONSTRUCTION IF THE ISSUE

DATE PRECEDES THE ISSUE DATE ON THE ARCHITECTURAL DRAWINGS. 2. DO NOT SCALE FROM THIS DRAWING. 3. ALL DIMENSIONS ARE TO BE VERIFIED ON SITE BY THE BUILDER BEFORE

COMMENCING WITH ASSOCIATED WORK. 4. FOR GENERAL NOTES REFER TO DRAWING NUMBER: COI.



B85 PROFILE

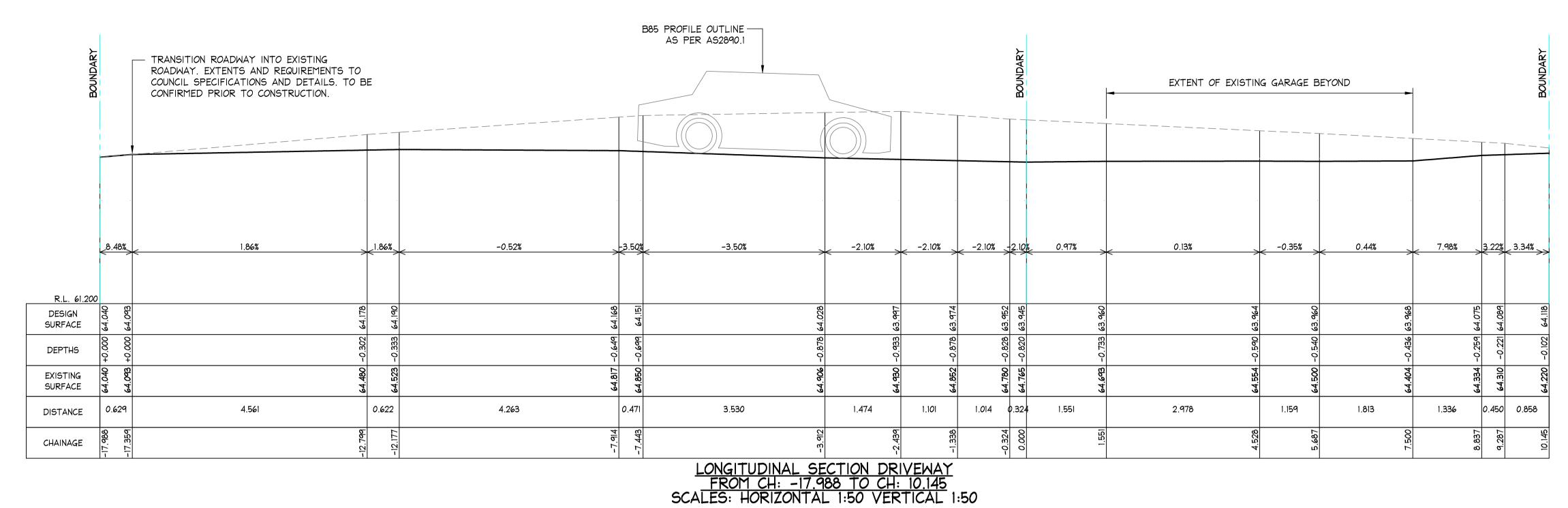
NOTE: NOT TO SCALE - DO NOT SCALE

920


Width : 1870
Track : 1770
Lock to Lock Time : 6.0
Steering Angle : 34.1

GEOTECHNICAL ENGINEER NOTE

GEOTECHNICAL ENGINEER TO CONFIRM ADEQUACY OF PROPOSED CUT, RETAINING STRUCTURE TYPE AND CONSTRUCTION METHODOLOGY IN REGARDS TO SLOPE STABILITY PRIOR TO CONSTRUCTION. ALL BATTERS TO GEOTECHNICAL ENGINEERS REQUIREMENTS AND RECOMMENDATIONS - TYPICAL.



SECTION



LONGITUDINAL SECTION DRIVEWAY
FROM CH: 10.145 TO CH: 19.557
SCALES: HORIZONTAL 1:50 VERTICAL 1:50 SECTION

THIS PLAN IS TO BE READ IN CONJUNCTION WITH THE CONDITIONS OF DEVELOPMENT CONSENT DA2025/0413

> ISSUED FOR DA SUBMISSION ONLY NOT FOR CONSTRUCTION

	IF	IN	DOUBT	ASK
_				

A1													
					DOCUMENT CERTIFICATION	Consulting Engineers	Lawyer:	NODILIEDN DEACHEC	Project: PROPOSED DRIVEWAY	Date:	Design:	Drawn:	
						STRUCTURAL • CIVIL • STORMWATER • REMEDIAL		NORTHERN BEACHES		III 2024	D.K.	l nk	
17/02/2025	С	REVISED PROJECT ADDRESS	NB	M.W.	Date: 18 Feb '25	A.C.N. 076 121 616 A.B.N. 24 076 121 616		CONSTRUCTION LAWYERS	at: 9 \$ 10 TAMINGA STREET, BAYVIEW	301 2024	D.N.	D.K.	
06/08/2024	В	REVISED PLANS	D.K.	M.W.	Michael Wachjo	Sydney: Ph: (02) 9984 7000	Client:		Drawing Title:	loh No:	<u>'</u>	Drawing No:	leene.
30/07/2024	А	ISSUED FOR DA SUBMISSION ONLY - NOT FOR CONSTRUCTION	D.K.	M.W.	B.E.(Civil), MIEAust.,PRE,DEP.	Suite 207, 30 Fisher Road Dee Why N.S.W. 2099 Gold Coast: Ph: (07) 5631 4744	Ollerit.		Drawing Title:	100 10E			13306.
Date:	Issue:	Description:	Ву:	Review:	(Director NB Consulting Engineers) The copyright of this drawing remains with NB Consulting Engineers	Suite 1, 30B Griffith Street, Coolangatta QLD 4225 E: nb@nbconsulting.com.au W: www.nbconsulting.com.au		NIELS & LENORE WALTER	LONGITUDINAL SECTIONS - SHEET 1	2405		C20	C

920 2800

 Width
 : 1870

 Track
 : 1770

 Lock to Lock Time
 : 6.0

 Steering Angle
 : 34.1

 GEOTECHNICAL ENGINEER NOTE GEOTECHNICAL ENGINEER TO CONFIRM ADEQUACY OF PROPOSED CUT, RETAINING STRUCTURE TYPE AND CONSTRUCTION METHODOLOGY IN REGARDS TO SLOPE STABILITY PRIOR TO CONSTRUCTION. ALL BATTERS TO GEOTECHNICAL ENGINEERS REQUIREMENTS AND RECOMMENDATIONS - TYPICAL. IF IN DOUBT ASK Design: Drawn: JUL 2024 D.K. D.K.

NOTES:

- 1. THIS DRAWING IS NOT TO BE USED FOR CONSTRUCTION IF THE ISSUE DATE PRECEDES THE ISSUE DATE ON THE ARCHITECTURAL DRAWINGS. 2. DO NOT SCALE FROM THIS DRAWING.
- 3. ALL DIMENSIONS ARE TO BE VERIFIED ON SITE BY THE BUILDER BEFORE COMMENCING WITH ASSOCIATED WORK. 4. FOR GENERAL NOTES REFER



B85 PROFILE NOTE: NOT TO SCALE - DO NOT SCALE

THIS PLAN IS TO BE READ IN CONJUNCTION WITH THE CONDITIONS OF DEVELOPMENT CONSENT

DA2025/0413

ISSUED FOR DA SUBMISSION ONLY NOT FOR CONSTRUCTION

 					
					DOCUMENT CERTIFICATION
17/02/2025	С	REVISED PROJECT ADDRESS	NB	M.W.	Date: 18 Feb '25
06/08/2024	В	REVISED PLANS	D.K.	M.W.	Date: 18 Feb '25 Michael Wachjo
30/07/2024	А	ISSUED FOR DA SUBMISSION ONLY - NOT FOR CONSTRUCTION	D.K.	M.W.	B.E.(Civil), MIEAust., PRE, DEP.
Deter		Description			(Director NB Consulting Engineers)

B85 PROFILE OUTLINE -AS PER AS2890.1

-1.03%

0.714

-3.52%

3.974

LONGITUDINAL SECTION DRIVEWAY
FROM CH: -18.881 TO CH: 8.859
SCALES: HORIZONTAL 1:50 VERTICAL 1:50

-2.53%

2.657

SECTION

-2.53%

1.306

TRANSITION ROADWAY INTO EXISTING

CONFIRMED PRIOR TO CONSTRUCTION.

-6.04%

3.486

0.00%

1.110

ROADWAY. EXTENTS AND REQUIREMENTS TO COUNCIL SPECIFICATIONS AND DETAILS. TO BE

1.22%

1.576

-1.*0*3%

3.541

TRANSITION ROADWAY INTO EXISTING

CONFIRMED PRIOR TO CONSTRUCTION.

9.50%

1.204

R.L. 61.200

DESIGN

SURFACE

DEPTHS

EXISTING

SURFACE

DISTANCE

CHAINAGE

_ -1.00% _

0.982

-1.00%

1.100

ROADWAY. EXTENTS AND REQUIREMENTS TO COUNCIL SPECIFICATIONS AND DETAILS. TO BE

-1.00%

2.864

64.675 64.685

	$\overline{}$
ION	Consulting Enginee STRUCTURAL • CIVIL • STORMWATER • REME
	A.C.N. 076 121 616 A.B.N. 24 076 121 616
	Sydney: Ph: (02) 9984 7000
	Suite 207, 30 Fisher Road Dee Why N.S.W. 2099
	A IIA 4 DI (07) 5004 4744

LONGITUDINAL SECTION DRIVEWAY
FROM CH: 8.859 TO CH: 18.971
SCALES: HORIZONTAL 1:50 VERTICAL 1:50

PERS EMEDIAL 616	Lawyer:	NORTHERN BEACHES CONSTRUCTION LAWYERS
9	Client:	
_		NUCLO & LENODE LIALTED

Gold Coast: Ph: (07) 5631 4744 NIELS & LENORE WALTER Suite 1, 30B Griffith Street, Coolangatta QLD 4225 By: Review: The copyright of this drawing remains with NB Consulting Engineers Issue: Description: E: nb@nbconsulting.com.au W: www.nbconsulting.com.au

3.28%

R.L. 61.400

SURFACE

DEPTHS

SURFACE

DISTANCE

CHAINAGE

3.28%

0.630

3.28%

3.28%

1.729

EXTENT OF EXISTING GARAGE BEYOND

1.37%

2.972

2.58%

1.338

1.37%

2.972

LONGITUDINAL SECTIONS - SHEET 2

ADEQUACY OF PROPOSED CUT, RETAINING STRUCTURE TYPE AND CONSTRUCTION METHODOLOGY IN REGARDS TO SLOPE STABILITY PRIOR TO CONSTRUCTION. ALL BATTERS TO GEOTECHNICAL ENGINEERS REQUIREMENTS AND RECOMMENDATIONS - TYPICAL.

1. THIS DRAWING IS NOT TO BE USED FOR CONSTRUCTION IF THE ISSUE DATE PRECEDES THE ISSUE DATE ON THE ARCHITECTURAL DRAWINGS. 2. DO NOT SCALE FROM THIS DRAWING. 3. ALL DIMENSIONS ARE TO BE VERIFIED ON SITE BY THE BUILDER BEFORE COMMENCING WITH ASSOCIATED WORK.

4. FOR GENERAL NOTES REFER

B85 PROFILE

Width : 1870
Track : 1770
Lock to Lock Time : 6.0
Steering Angle : 34.1

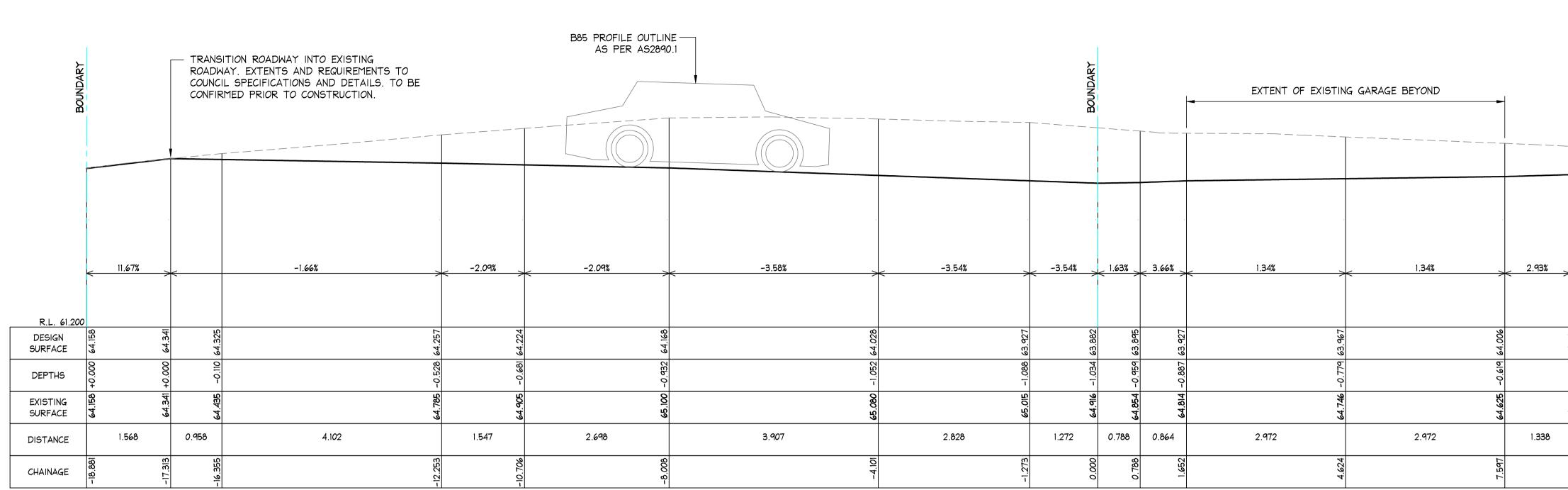
GEOTECHNICAL ENGINEER NOTE

GEOTECHNICAL ENGINEER TO CONFIRM


920

NOTE: NOT TO SCALE - DO NOT SCALE

TO DRAWING NUMBER: COI.



LONGITUDINAL SECTION DRIVEWAY
FROM CH: -18.881 TO CH: 8.935
SCALES: HORIZONTAL 1:50 VERTICAL 1:50 SECTION



THIS PLAN IS TO BE READ IN CONJUNCTION WITH THE CONDITIONS OF DEVELOPMENT CONSENT DA2025/0413 LONGITUDINAL SECTION DRIVEWAY
FROM CH: 8.935 TO CH: 18.970
SCALES: HORIZONTAL 1:50 VERTICAL 1:50

DOCUMENT CERTIFICATION	BC
Date: 18 Feb '25 Michael Wach jo	Sydney: P

N	Consulting Engineer
	STRUCTURAL • CIVIL • STORMWATER • REMED
	A.C.N. 076 121 616 A.B.N. 24 076 121 616
	Sydney: Ph: (02) 9984 7000
	Suite 207, 30 Fisher Road Dee Why N.S.W. 2099

NORTHERN BEACHE CONSTRUCTION LAWY					
Client:					
	NIELG & LENODE MALTER				

Project at:		\$	ROPOSE: TAMING			/IEW
Drawin	a Title:					

 DRIVEWA' STREET,	Y BAYVIEW	

	Date:	Desig
IEW	JUL 2024	D.

D.K.

17/02/2025 REVISED PROJECT ADDRESS Michael Wachjo/ D.K. 06/08/2024 B.E.(Civil), MIEAust., PRE, DEP. ISSUED FOR DA SUBMISSION ONLY - NOT FOR CONSTRUCTION 30/07/2024 (Director NB Consulting Engineers) The copyright of this drawing remains with NB Consulting Engineers Description: Issue:

Gold Coast: Ph: (07) 5631 4744 Suite 1, 30B Griffith Street, Coolangatta QLD 4225 E: nb@nbconsulting.com.au W: www.nbconsulting.com.au

NIELS & LENORE WALTER

LONGITUDINAL SECTIONS - SHEET 3

ISSUED FOR DA

SUBMISSION ONLY NOT FOR CONSTRUCTION

IF IN DOUBT ASK

GEOTECHNICAL ENGINEER TO CONFIRM

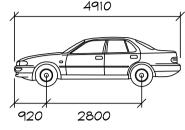
1. THIS DRAWING IS NOT TO BE USED FOR CONSTRUCTION IF THE ISSUE DATE PRECEDES THE ISSUE DATE ON THE ARCHITECTURAL DRAWINGS.

2. DO NOT SCALE FROM THIS DRAWING. 3. ALL DIMENSIONS ARE TO BE VERIFIED ON SITE BY THE BUILDER BEFORE COMMENCING WITH ASSOCIATED WORK.

4. FOR GENERAL NOTES REFER TO DRAWING NUMBER: COI.



B85 PROFILE NOTE: NOT TO SCALE - DO NOT SCALE



Width : 1870
Track : 1770
Lock to Lock Time : 6.0
Steering Angle : 34.1

GEOTECHNICAL ENGINEER NOTE

ADEQUACY OF PROPOSED CUT, RETAINING STRUCTURE TYPE AND CONSTRUCTION METHODOLOGY IN REGARDS TO SLOPE STABILITY PRIOR TO CONSTRUCTION. ALL BATTERS TO GEOTECHNICAL ENGINEERS REQUIREMENTS AND RECOMMENDATIONS - TYPICAL.

_ -1.80% -1.8*0*% -3.14% -3.65% -4.34% -4.34% 1.00% 1.30% 1.30% 3.07% 3.07% 4.017 0.960 4.259 3.839 2.991 1.247 1.729 2.926 2.972 1.338 LONGITUDINAL SECTION DRIVEWAY
FROM CH: -18.881 TO CH: 9.011
SCALES: HORIZONTAL 1:50 VERTICAL 1:50

> TRANSITION ROADWAY INTO EXISTING -ROADWAY. EXTENTS AND REQUIREMENTS TO B85 PROFILE OUTLINE -COUNCIL SPECIFICATIONS AND DETAILS. TO BE AS PER AS2890.1 CONFIRMED PRIOR TO CONSTRUCTION. 3.07% _ 10.31% _ 3.40% -8.29% 4.33 R.L. 61.200 SURFACE SURFACE 1.263 5.516 0.723 2.207 CHAINAGE LONGITUDINAL SECTION DRIVEWAY
> FROM CH: 9.011 TO CH: 18.970
> SCALES: HORIZONTAL 1:50 VERTICAL 1:50

B85 PROFILE OUTLINE -AS PER AS2890.1

- TRANSITION ROADWAY INTO EXISTING

CONFIRMED PRIOR TO CONSTRUCTION.

10.29% 9.79%

1.108

R.L. 61.200

DESIGN

SURFACE

DEPTHS

EXISTING SURFACE

DISTANCE

CHAINAGE

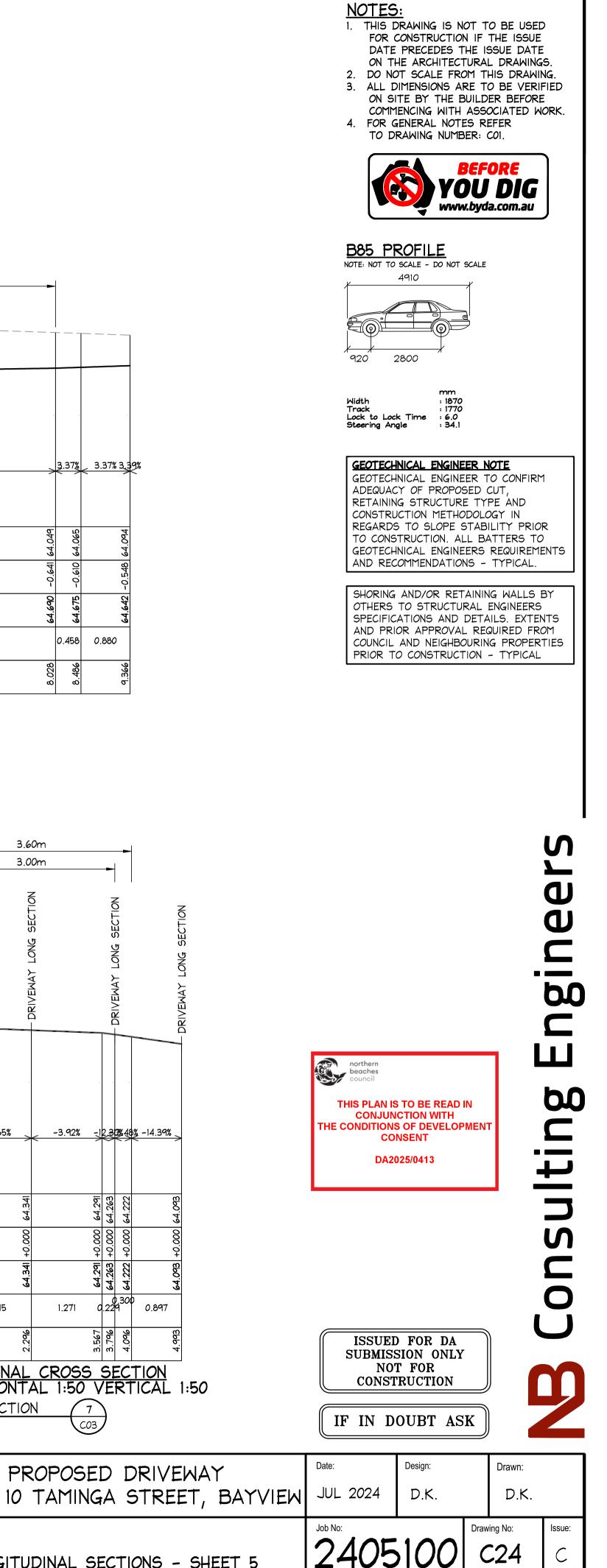
ROADWAY, EXTENTS AND REQUIREMENTS TO COUNCIL SPECIFICATIONS AND DETAILS. TO BE

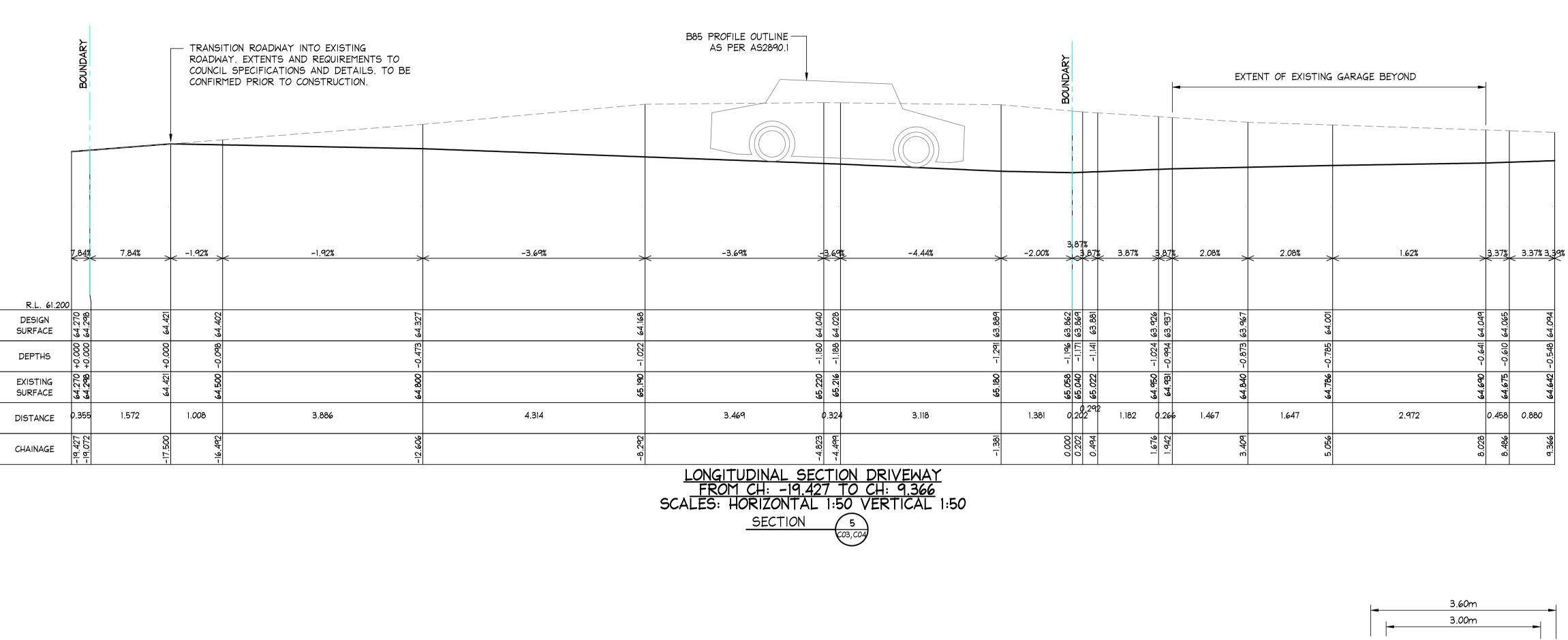
> THIS PLAN IS TO BE READ IN CONJUNCTION WITH THE CONDITIONS OF DEVELOPMENT CONSENT DA2025/0413


EXTENT OF EXISTING GARAGE BEYOND

ISSUED FOR DA SUBMISSION ONLY NOT FOR CONSTRUCTION

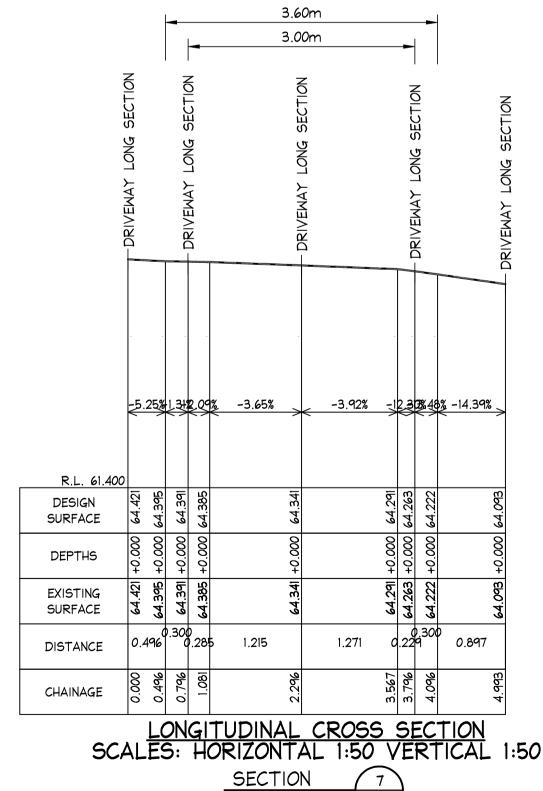
A				SECTION 4				IF IN D	OUBT ASI	K	
1	/02/2025 C REVISED PROJECT ADDRESS NB		DOCUMENT CERTIFICATION Date: 18 Feb '25	Consulting Engineers STRUCTURAL • CIVIL • STORMWATER • REMEDIAL A.C.N. 076 121 616 A.B.N. 24 076 121 616	Lawyer:	NORTHERN BEACHES CONSTRUCTION LAWYERS	Project: PROPOSED DRIVEWAY at: 9 \$ 10 TAMINGA STREET, BAYVIEW	Date: JUL 2024	Design: D.K.	Drawn:	
	D.K.	M.W.	117	Sydney: Ph: (02) 9984 7000 Suite 207, 30 Fisher Road Dee Why N.S.W. 2099 Gold Coast: Ph: (07) 5631 4744	Client:		Drawing Title:	Job No:		_	Issue:
	Date: Issue: Description: By:	Review:	The copyright of this drawing remains with NB Consulting Engineers	Suite 1, 30B Griffith Street, Coolangatta QLD 4225 E: nb@nbconsulting.com.au W: www.nbconsulting.com.au		NIELS & LENORE WALTER	LONGITUDINAL SECTIONS - SHEET 4	2405		C23	







SECTION



DOCUMENT CERTIFICATION _{Date} : 18 Feb '25 Michael Wachjo 17/02/2025 REVISED PROJECT ADDRESS 06/08/2024 REVISED PLANS B.E.(Civil), MIEAust., PRE, DEP. ISSUED FOR DA SUBMISSION ONLY - NOT FOR CONSTRUCTION 30/07/2024

SECTION

3.39%

2.368

3.39%

1.372

LONGITUDINAL SECTION DRIVEWAY
FROM CH: 9.366 TO CH: 21.296
SCALES: HORIZONTAL 1:50 VERTICAL 1:50

TRANSITION ROADWAY INTO EXISTING

CONFIRMED PRIOR TO CONSTRUCTION.

-0.51%

3.507

ROADWAY. EXTENTS AND REQUIREMENTS TO COUNCIL SPECIFICATIONS AND DETAILS. TO BE

B85 PROFILE OUTLINE -AS PER AS2890.1

3.39%

3.147

DESIGN

SURFACE

DEPTHS

EXISTING

SURFACE

DISTANCE

CHAINAGE

Description:

(Director NB Consulting Engineers) The copyright of this drawing remains with NB Consulting Engineers

-8.04% \$.169

1.243

Consulting Engineers

STRUCTURAL • CIVIL • STORMWATER • REMEDIAL A.C.N. 076 121 616 A.B.N. 24 076 121 616 **Sydney:** Ph: (02) 9984 7000 Suite 207, 30 Fisher Road Dee Why N.S.W. 2099 **Gold Coast:** Ph: (07) 5631 4744 Suite 1, 30B Griffith Street, Coolangatta QLD 4225

E: nb@nbconsulting.com.au W: www.nbconsulting.com.au

NORTHERN BEACHES CONSTRUCTION LAWYERS

at: 9 \$ 10 TAMINGA STREET, BAYVIEW Drawing Title: NIELS \$ LENORE WALTER

LONGITUDINAL SECTIONS - SHEET 5

