

SITE STATISTICS

SITE AREA: 9342 SQ.M

GFA: 2046.6 SQ.M (EXCL. LIFTS, STAIRS AND BASEMENT)
SITE COVERAGE: 3340.7 SQ.M (35.8%) (INCL DRIVEWAY,
BUILDINGS, BIN ROOM, FOOTPATHS AND ALL HARD SURFACE)

NATURALLY LANDSCAPED AREA: 6001.3 SQ.M (>50%)

LANDSCAPING IN PLANTERS: 47.6 SQ.M

LOWER BUILDING

32x BOARDING ROOMS (EACH ROOM INCL. ENSUITE)

19x CAR PARKING SPACES (2 x ACCESSIBLE)

4x EXTERNAL VISITOR SPACES 8x MOTOR BIKES SPACES

32x RACKS FOR BICYCLES

4x COMMON AREA TOTAL 216.2 SQ.M

UPPER BUILDING

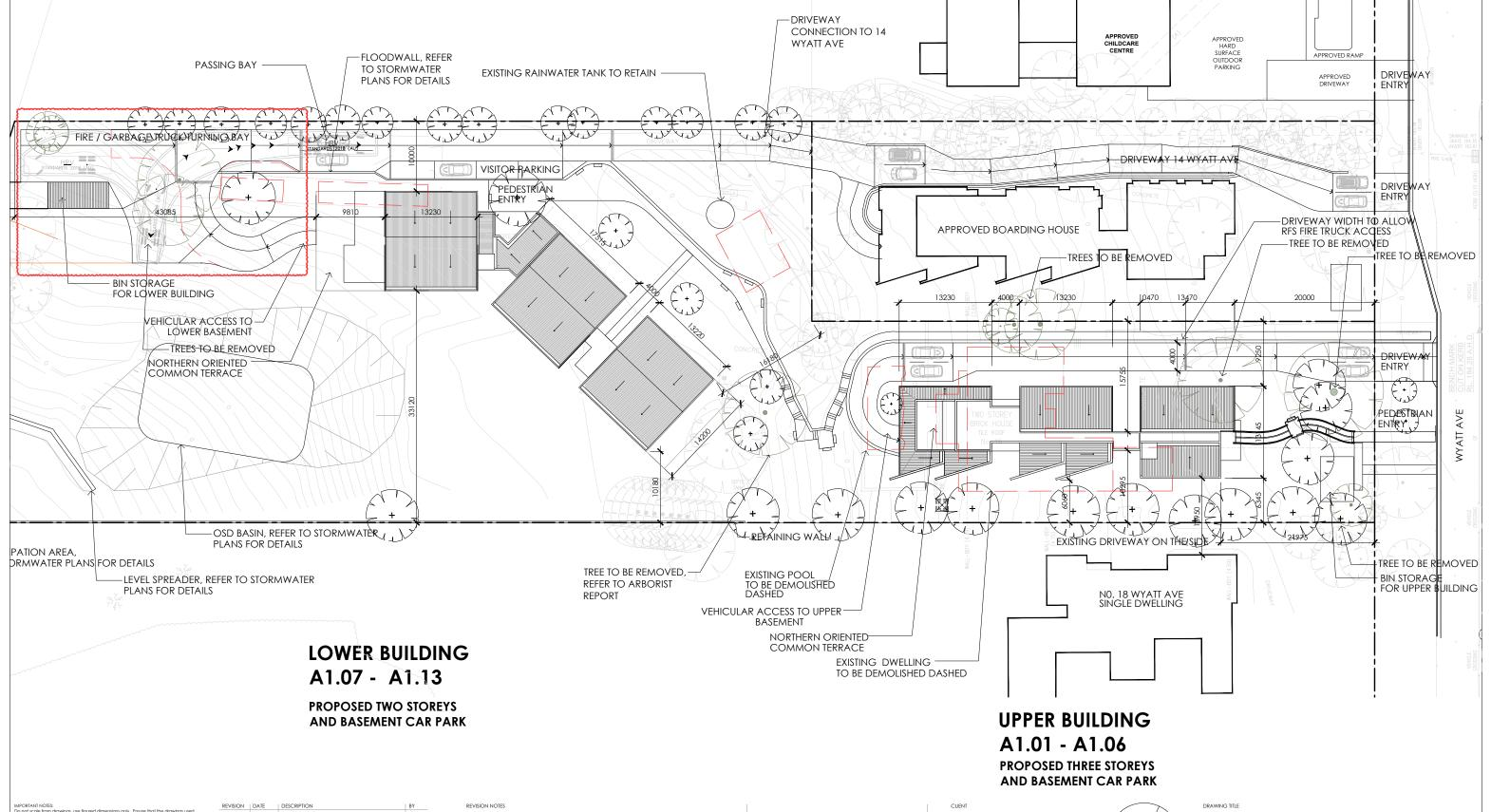
22x BOARDING ROOMS (EACH ROOM INCL. ENSUITE)
1x MANAGERS ROOM (WITH ENSUITE)

11x CAR PARKING SPACES (2 x ACCESSIBLE)

5x MOTOR BIKES SPACES

23x RACKS FOR BICYCLES

2x COMMON AREA TOTAL 126.9 Q.M



Do not scale from drawings, use figured dimensions only. Ensure that the drawings used carry the latest revision no. Read in conjunction with consultant engineers drawings - reconstruct (frowing list

All discrepancies to be brought to the attention of the Architect.
 Larger scale drawings and written dimensions take precedence.
 The Estuarine Planning Level is min 3.1m AHD. All levels to AHD.

The Estuarine Planning Level is min 3.1m AHD. All levels to AHD.
 This drawing is copyright and the property of the author, and must not be retained, copor used without the express authority of Platform Architects Pty Ltd.

 REVISION
 DATE
 DESCRIPTION
 BY

 0
 Jan '21
 CONCEPT DRAWINGS
 OH

 P1
 Apr '21
 PRELIMINARY ISSUE
 OH

 DA02
 Apr '21
 DA ISSUE
 BG

 DA03
 09/04/21
 DA ISSUE
 BG/OH

 DA04
 08/12/21
 DA ISSUE
 PH/OH

 DA05
 13/05/22
 DA ISSUE
 PH

ISSUED FOR DA LODGMENT NOT FOR CONSTRUCTION

platform

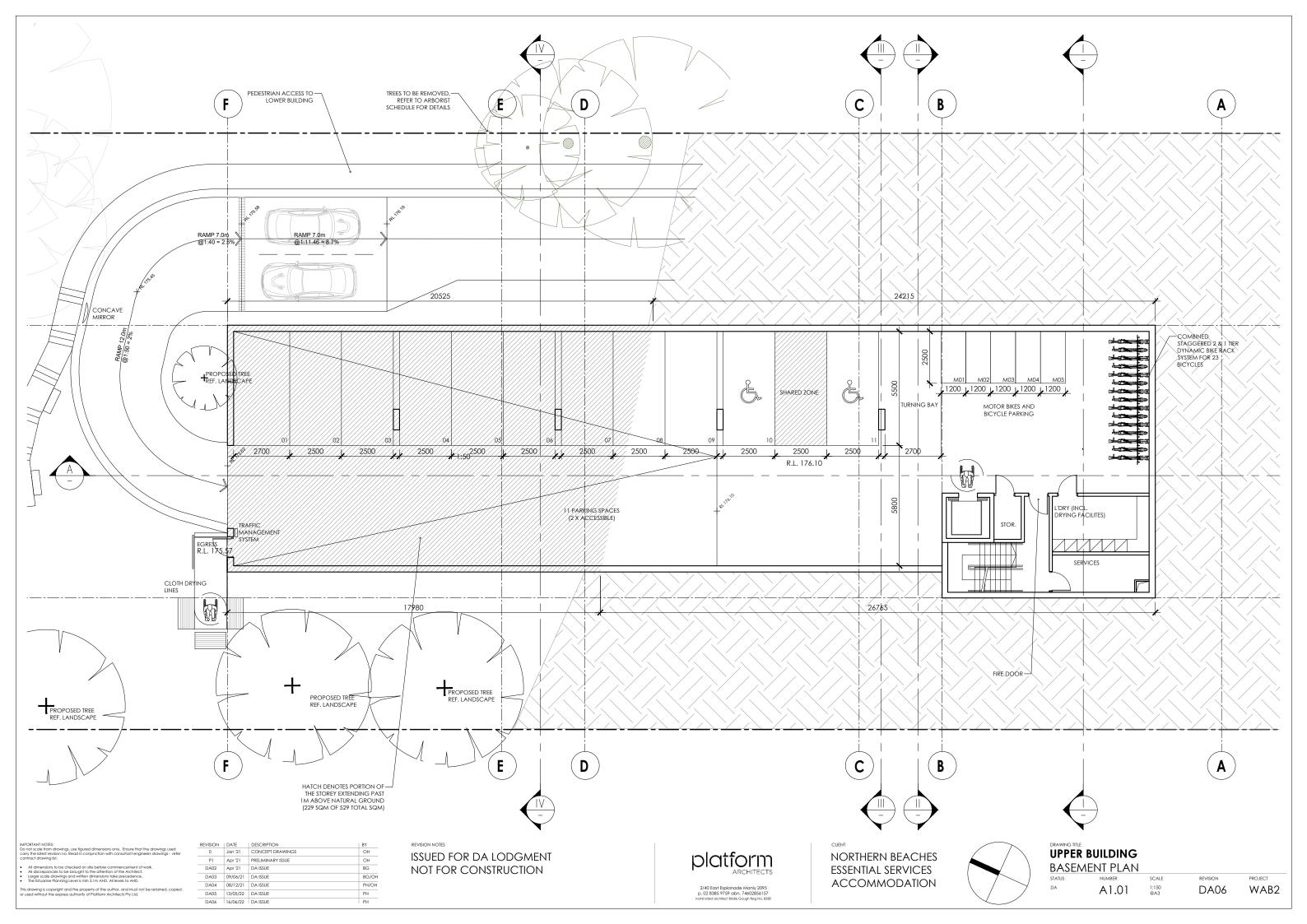
NORTHERN BEACHES ESSENTIAL SERVICES ACCOMMODATION

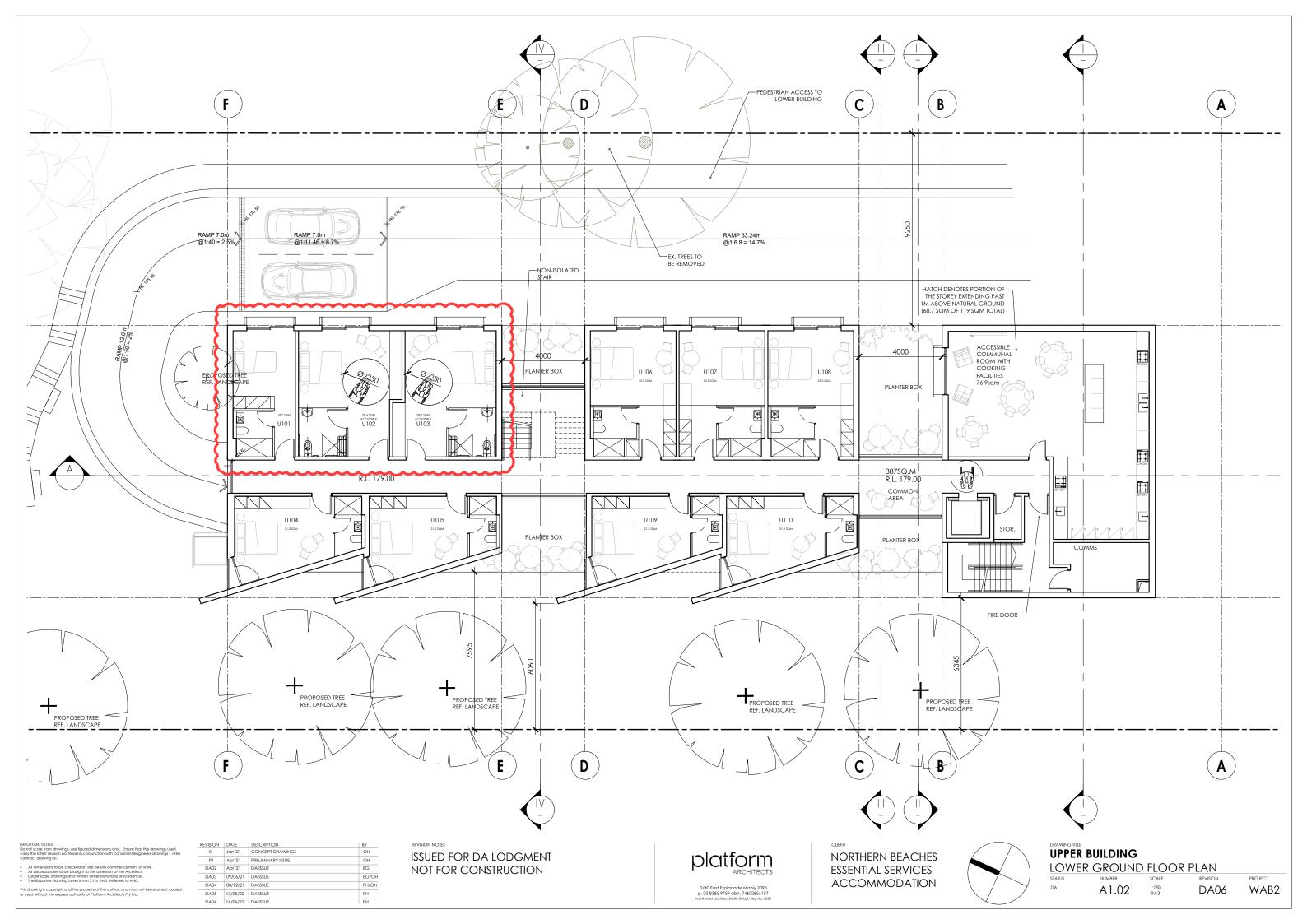


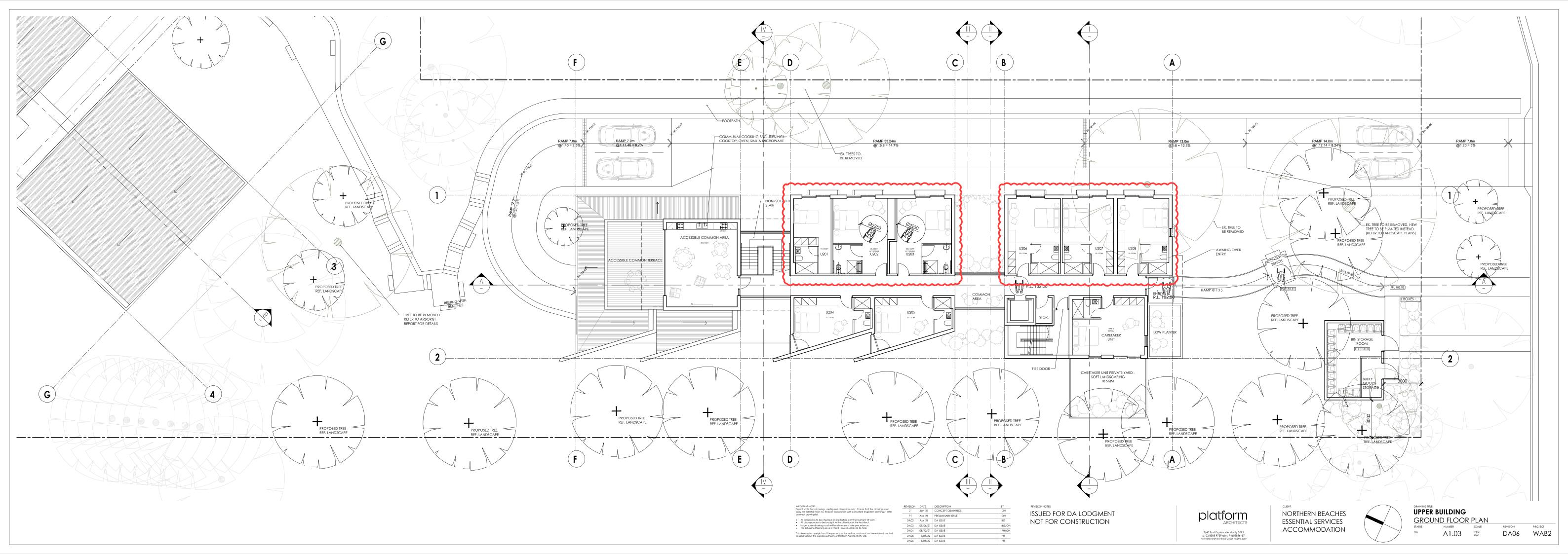
SITE PLAN

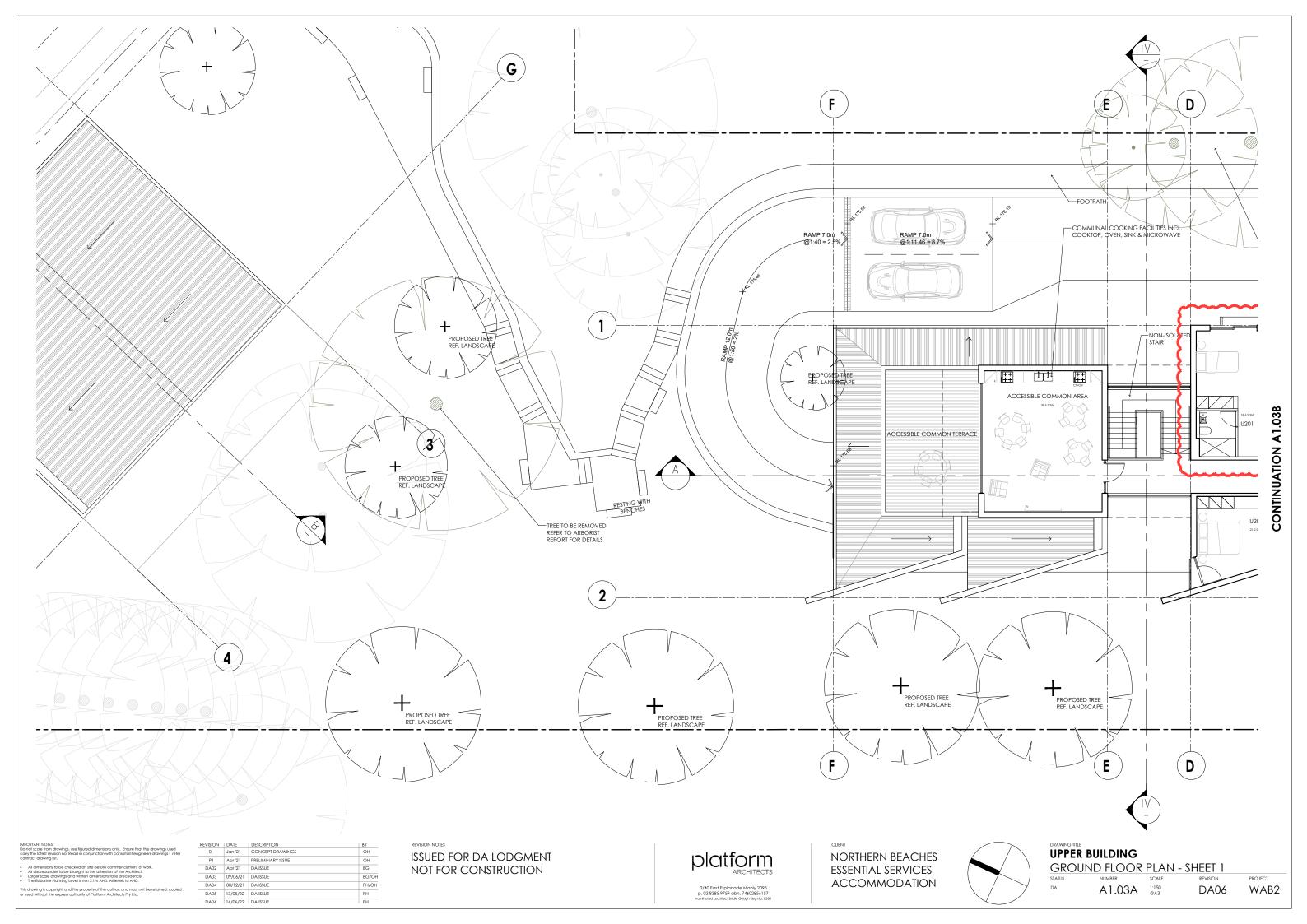
NUMBER SCALE REVISION PROJECT
A0.02 1:500 DA06 WAB2

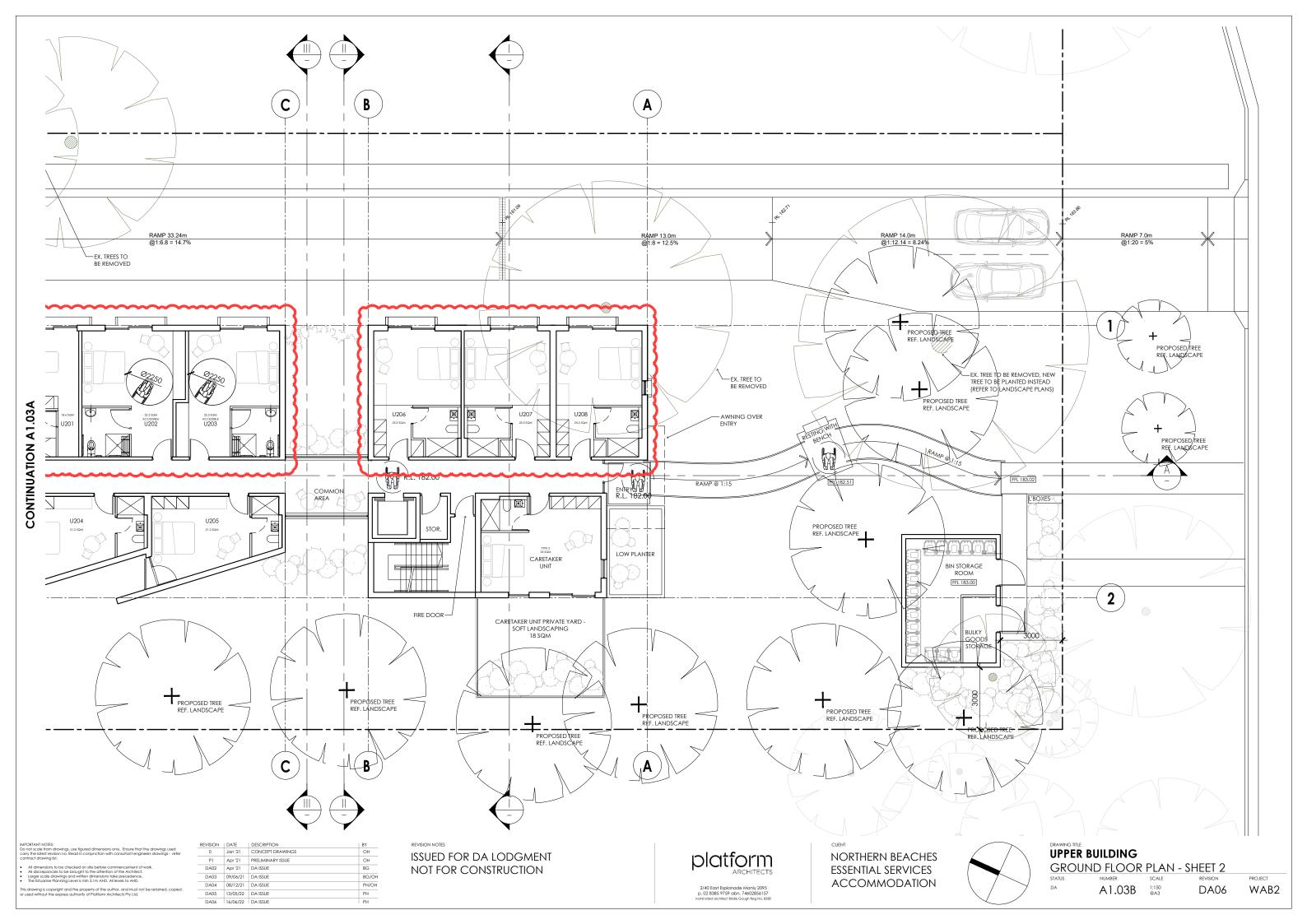
All dimensions to be checked on site before commencement of w
 All discrepancies to be brought to the attention of the Architect.

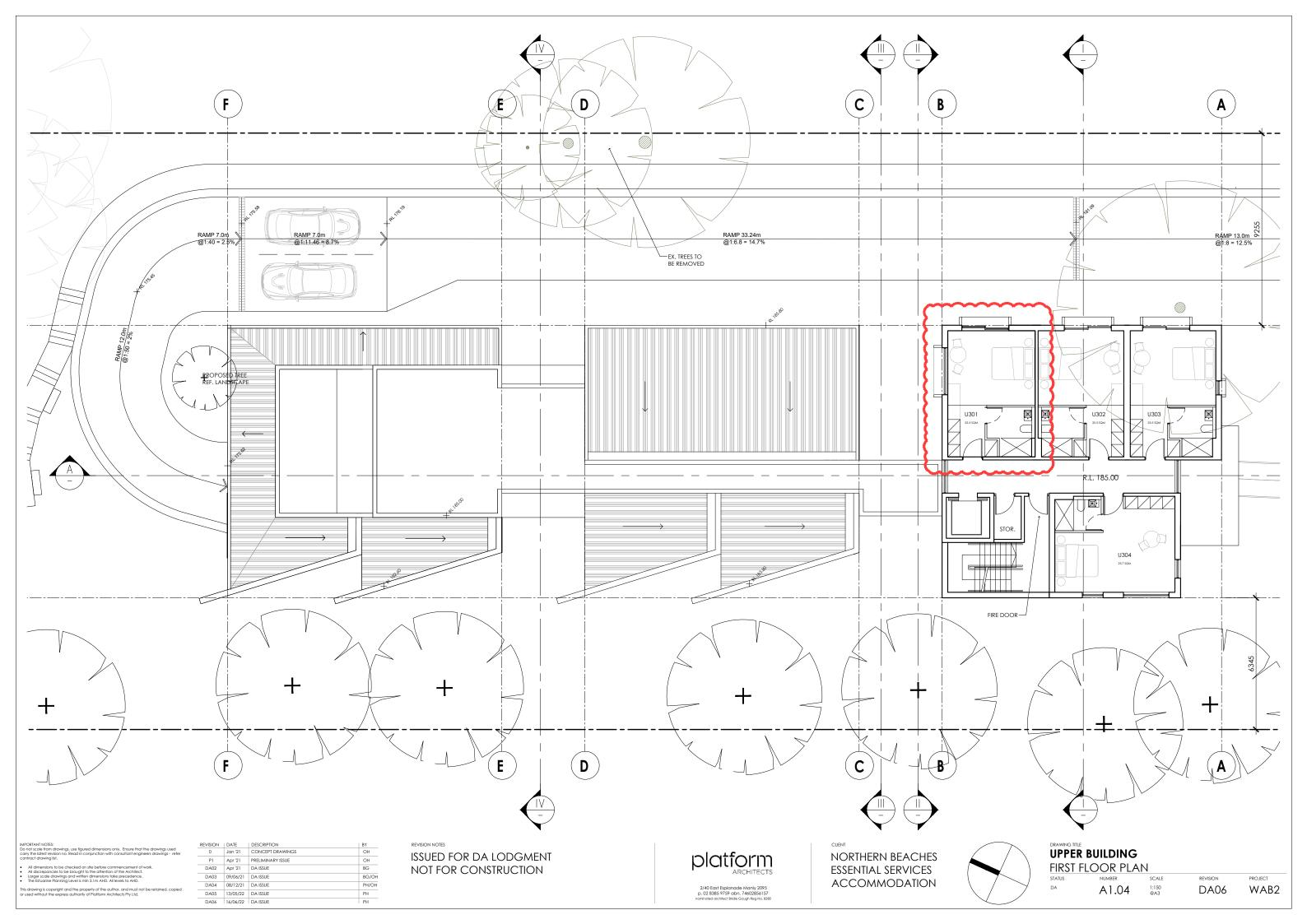


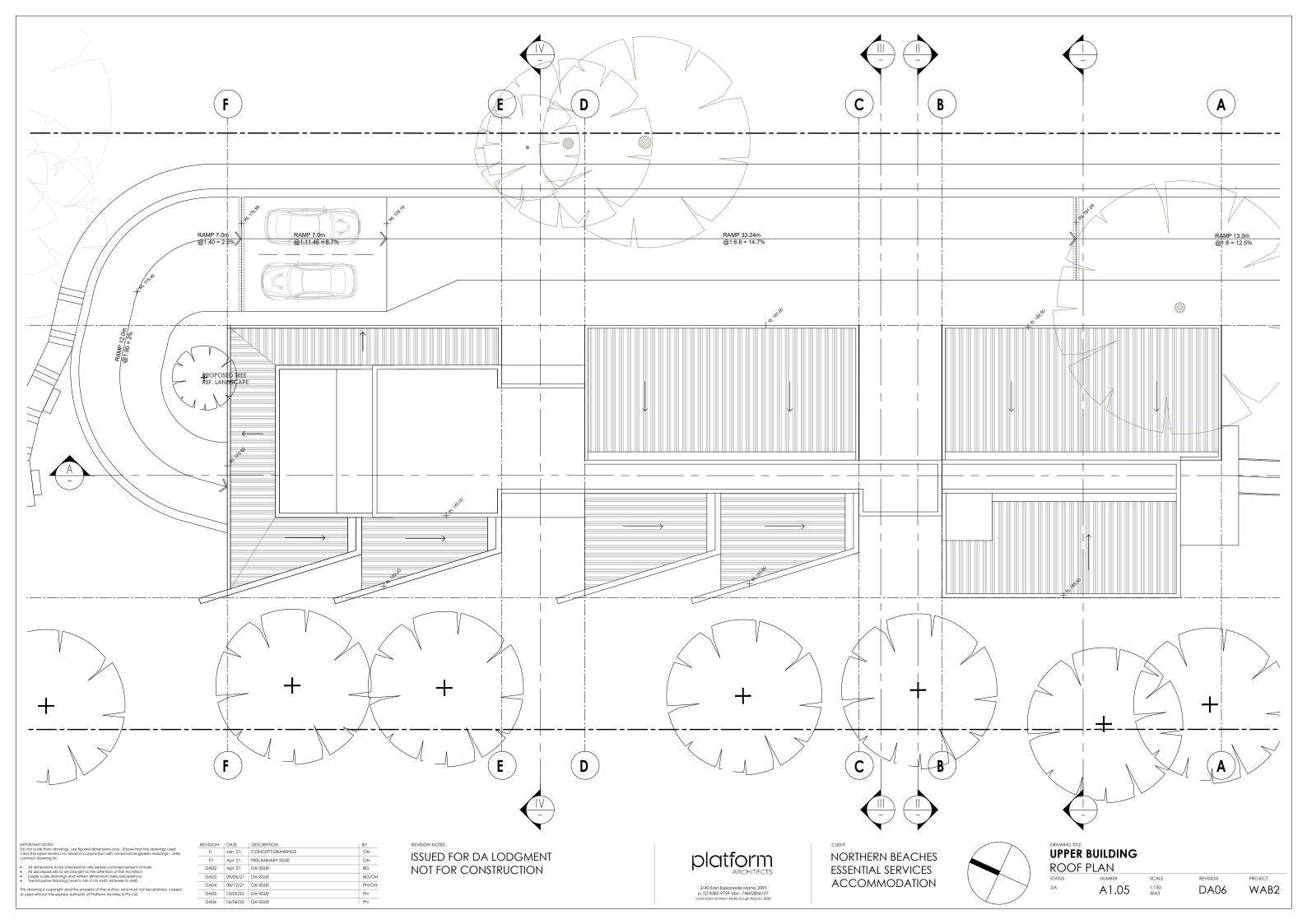


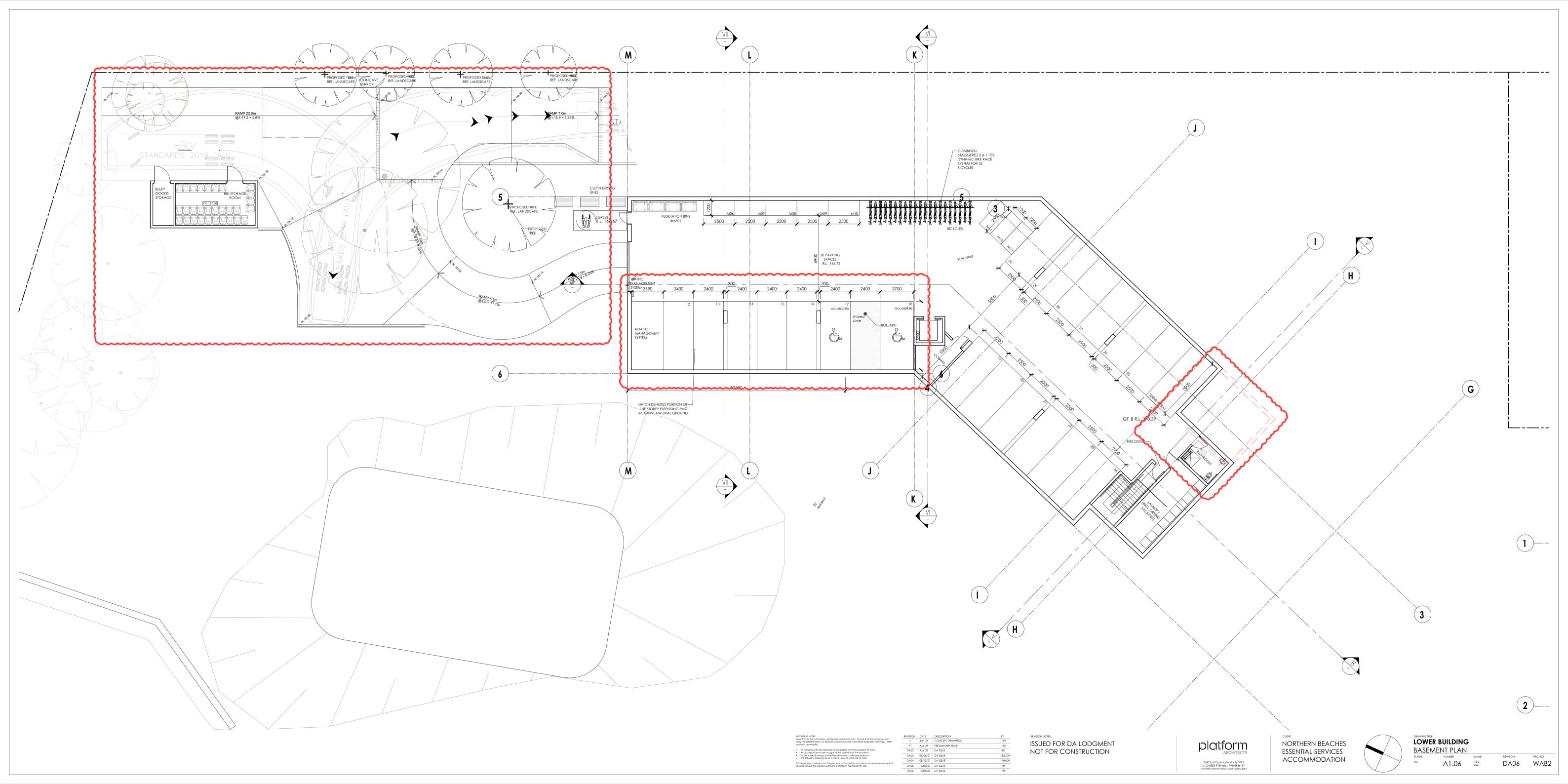


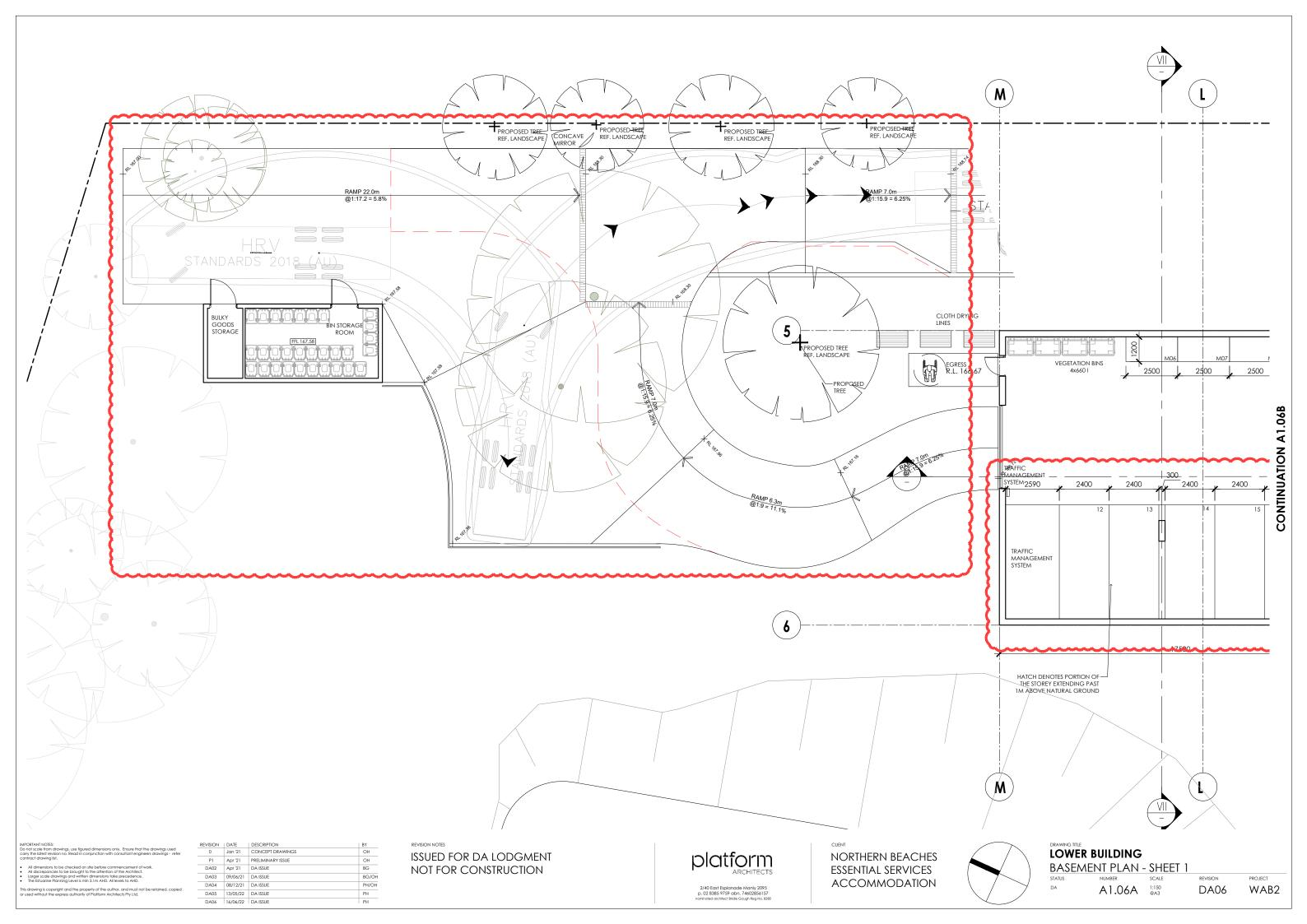


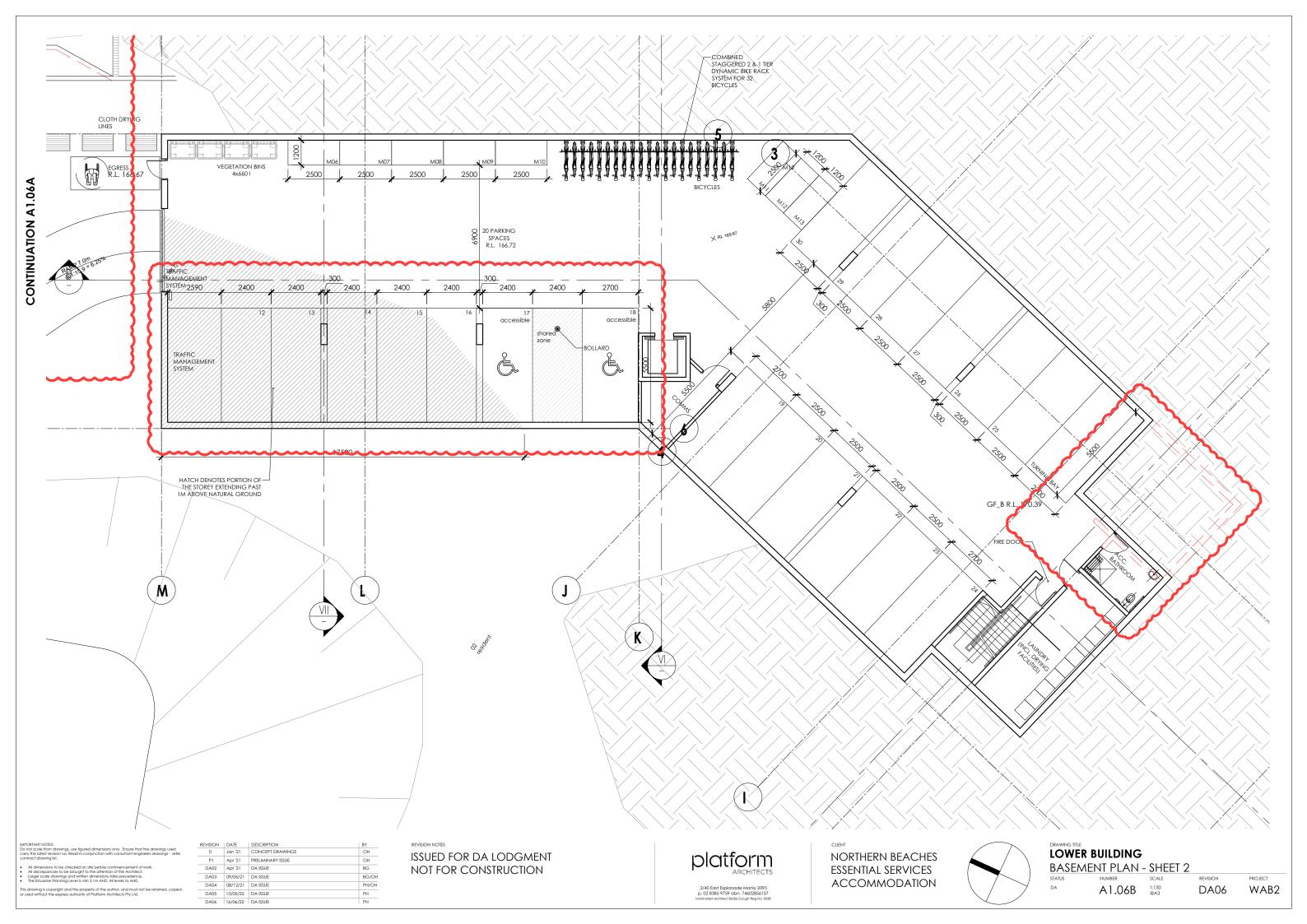


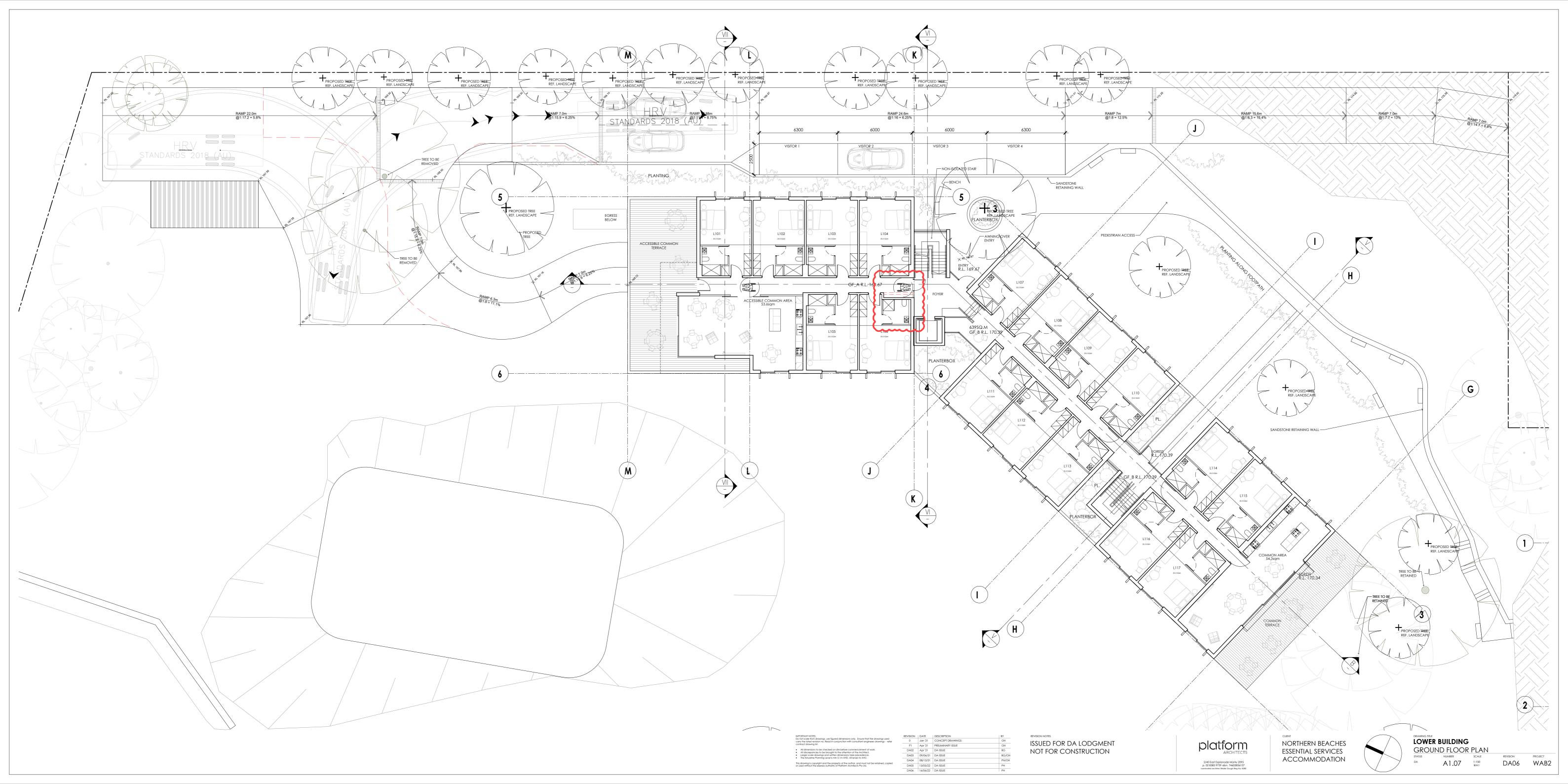


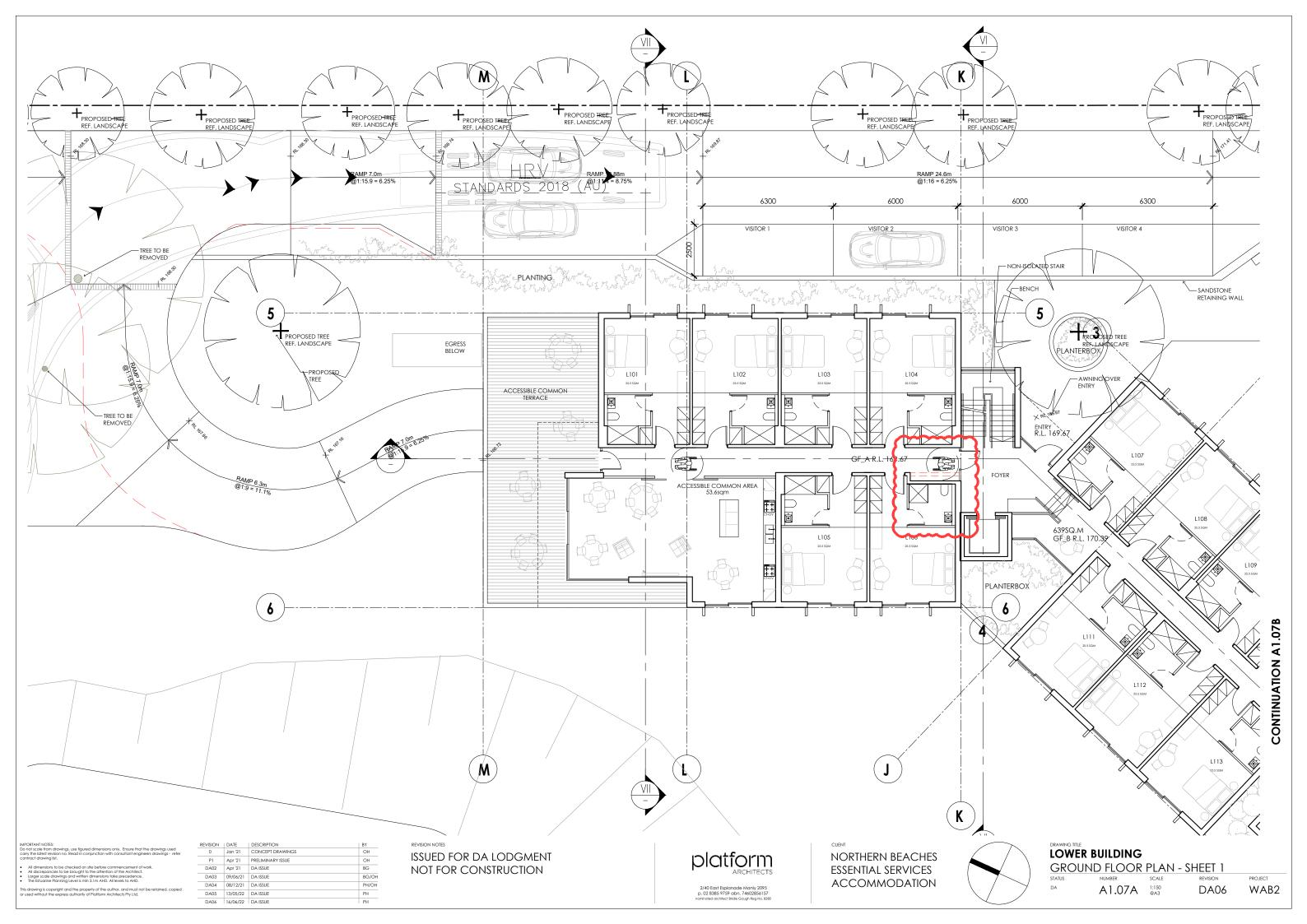


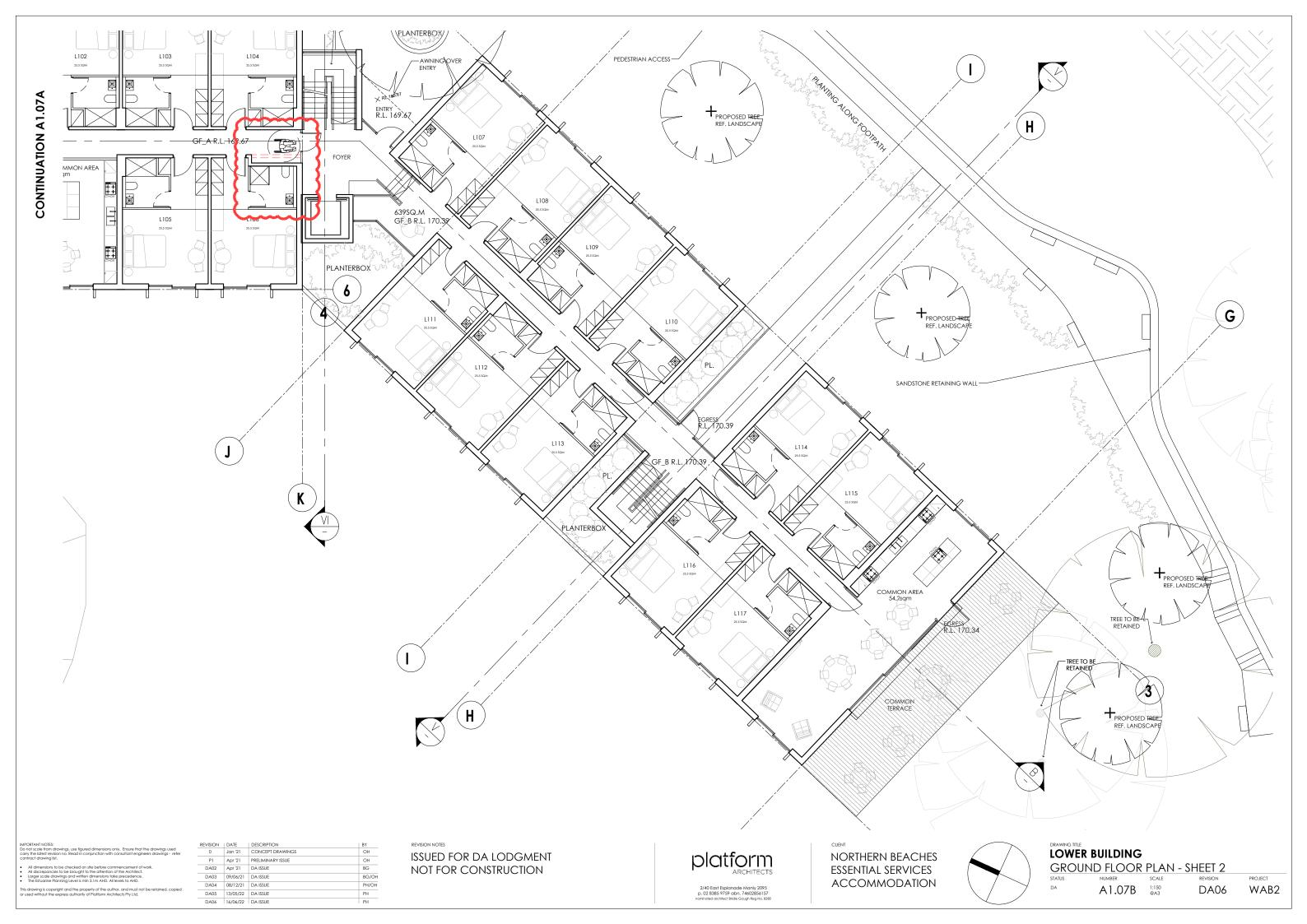


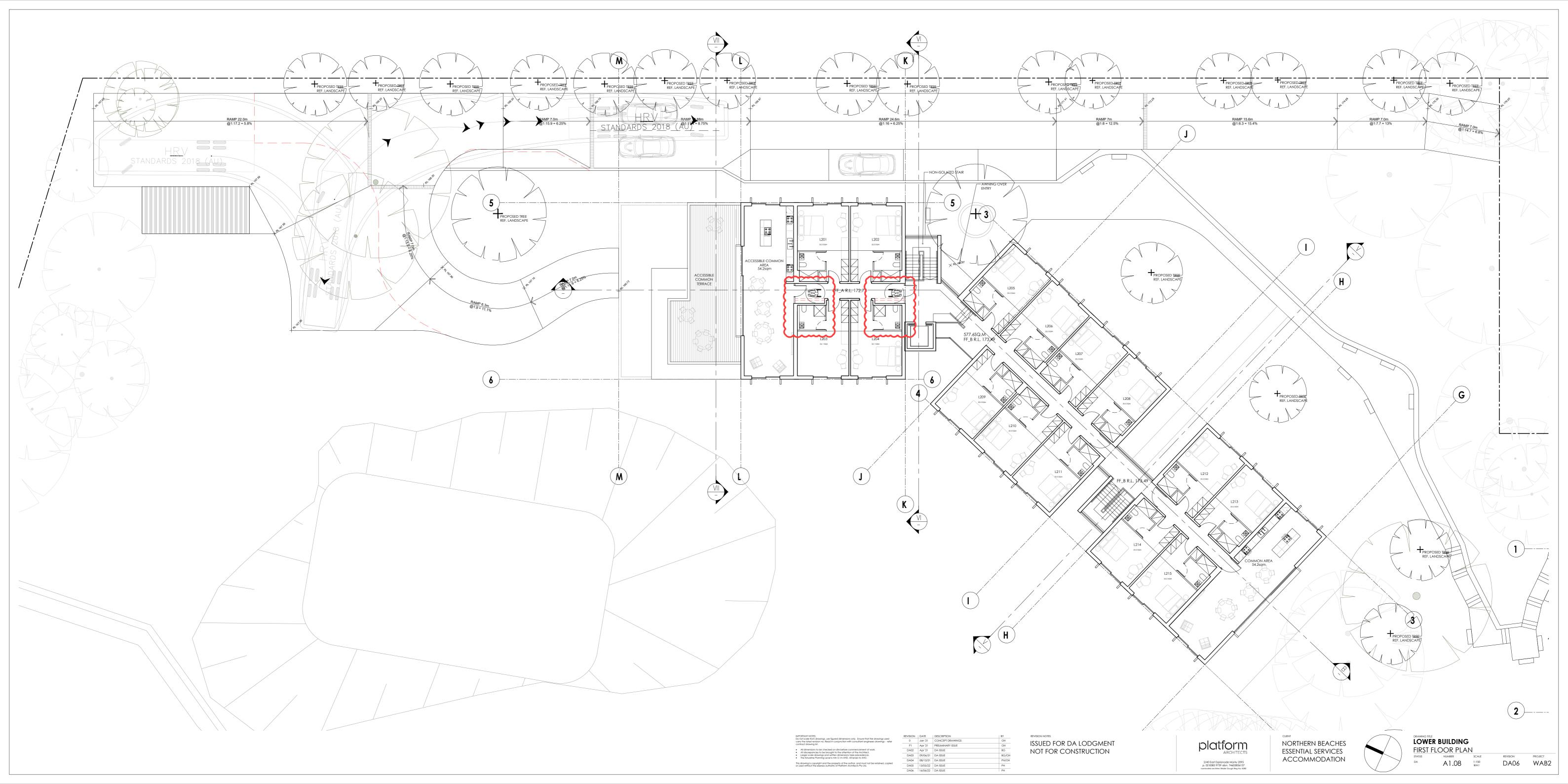


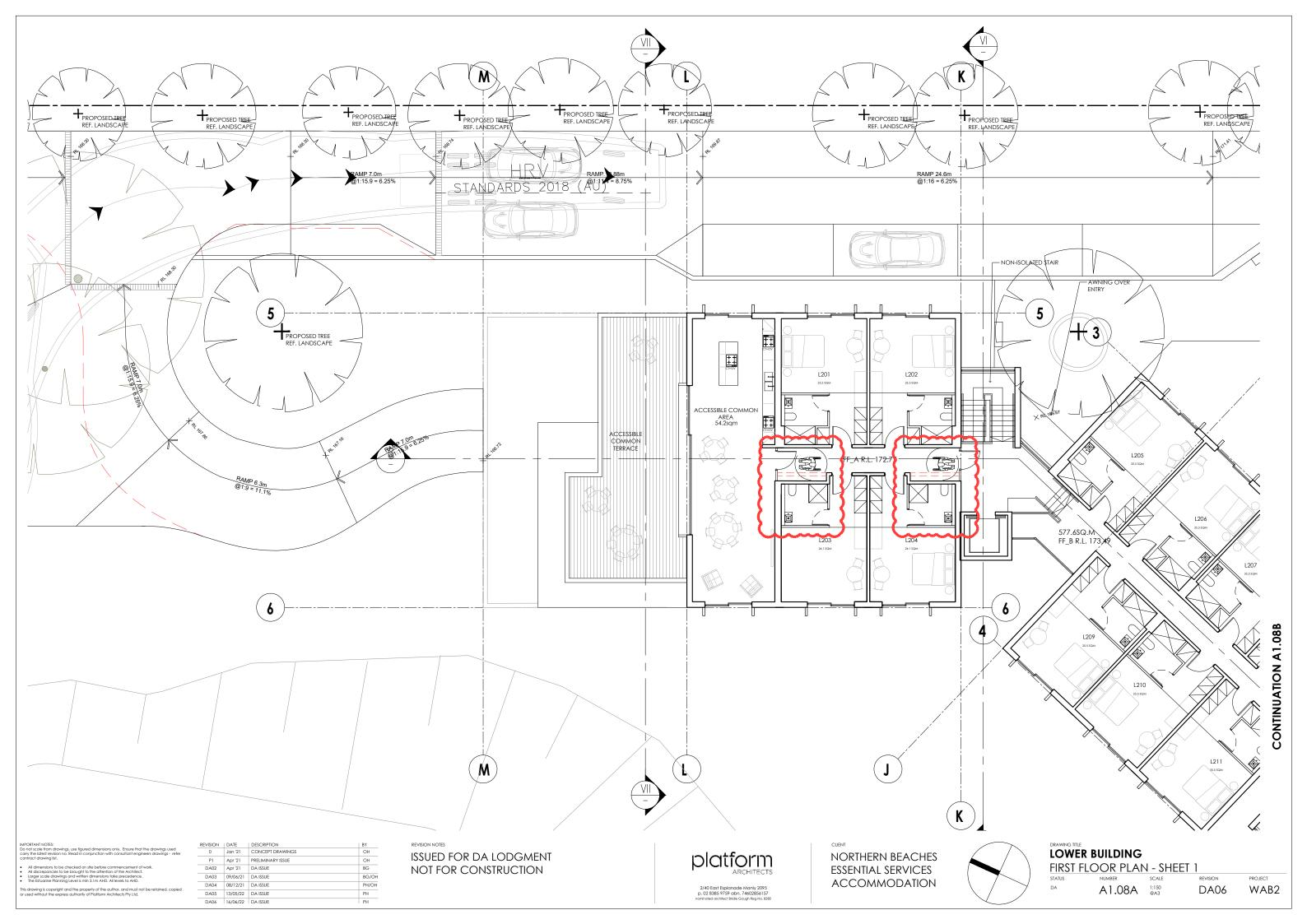


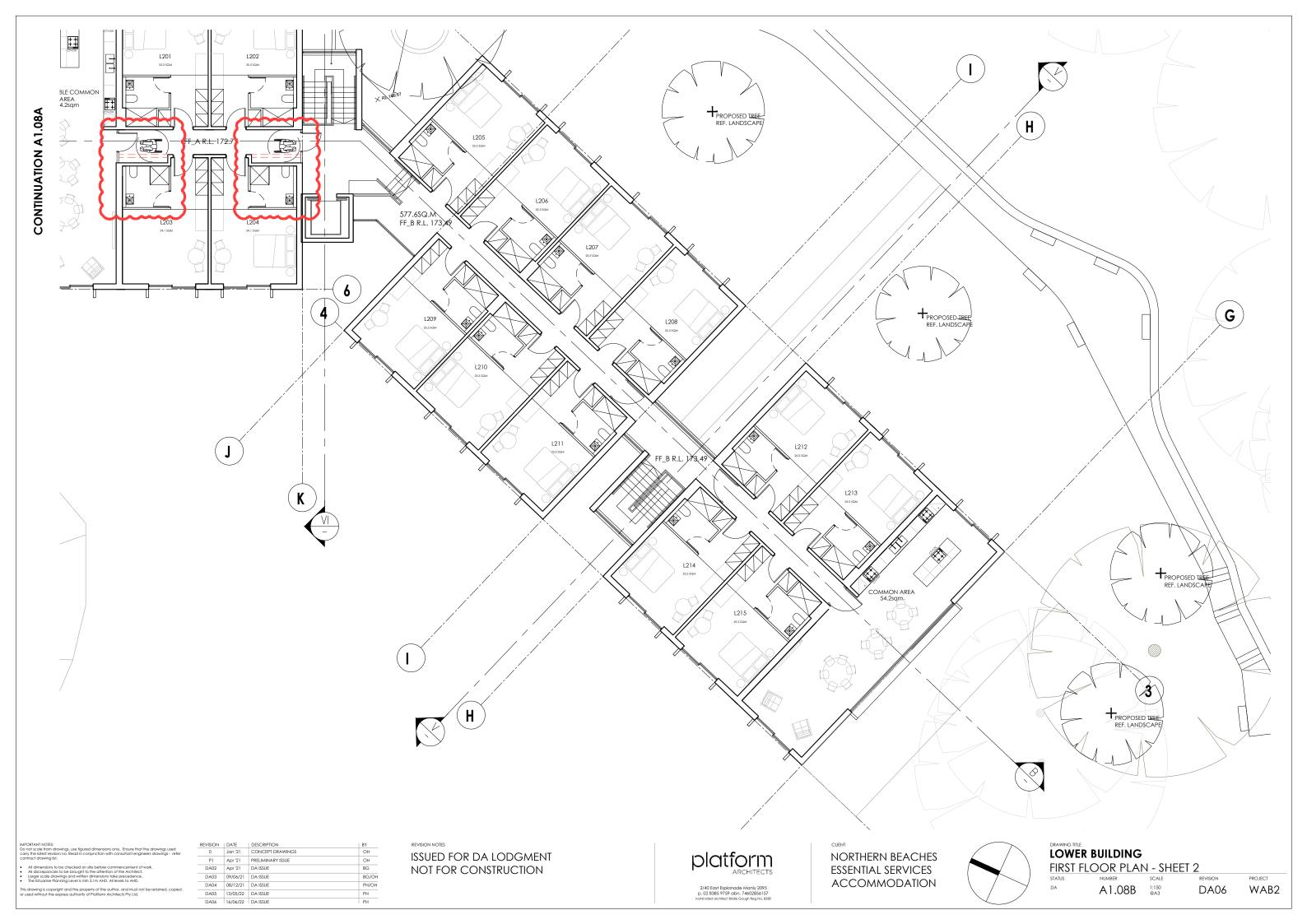


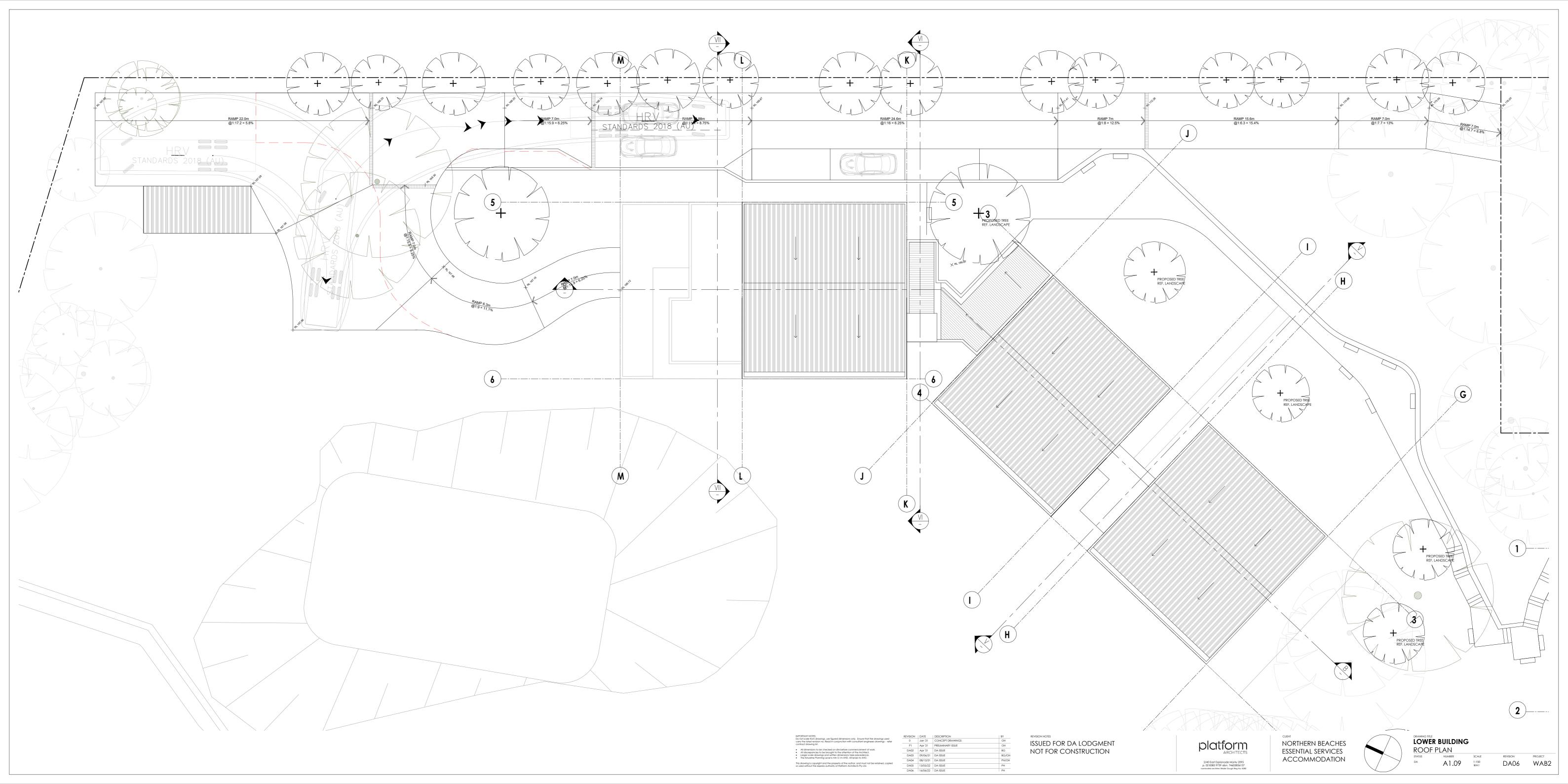


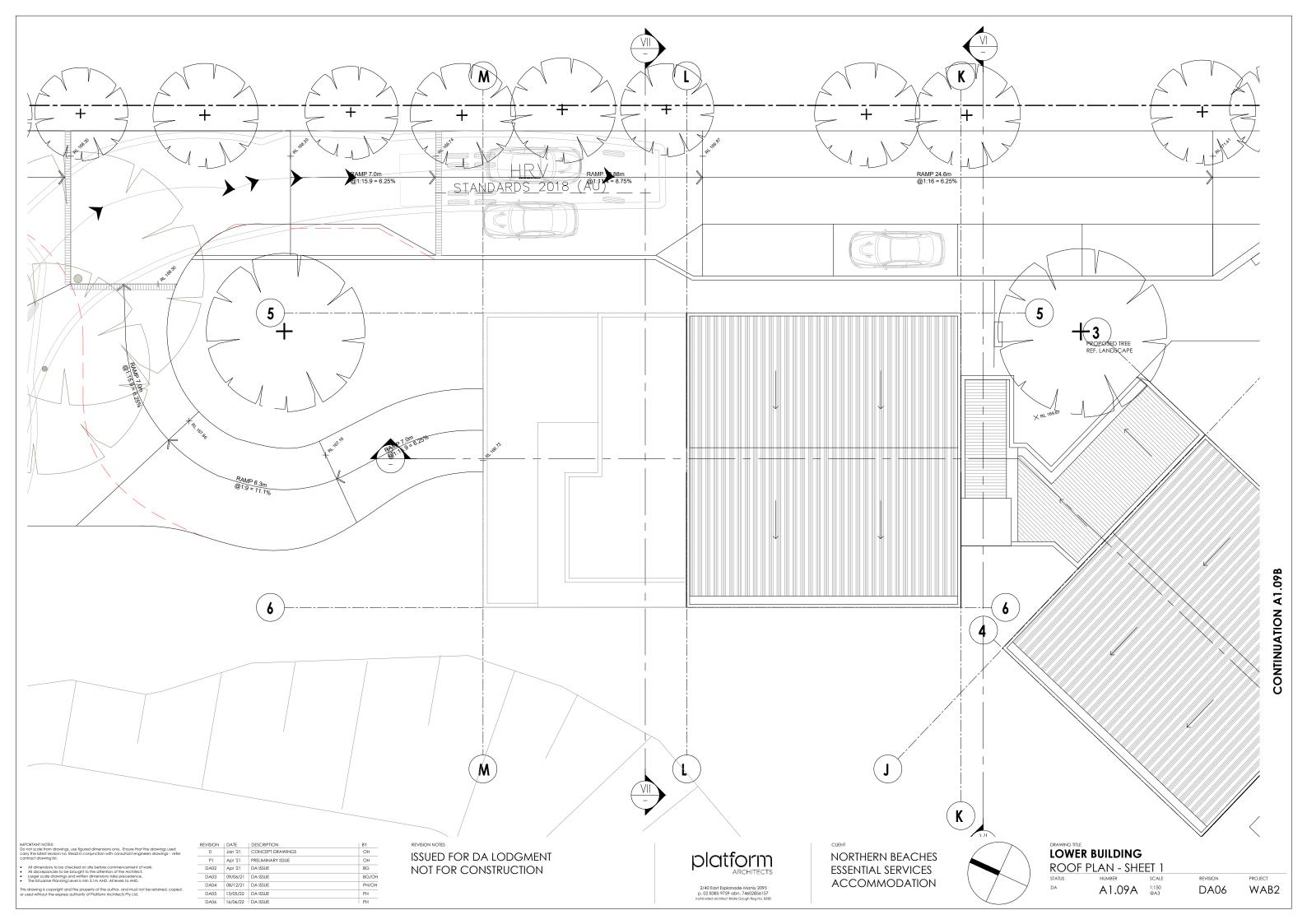


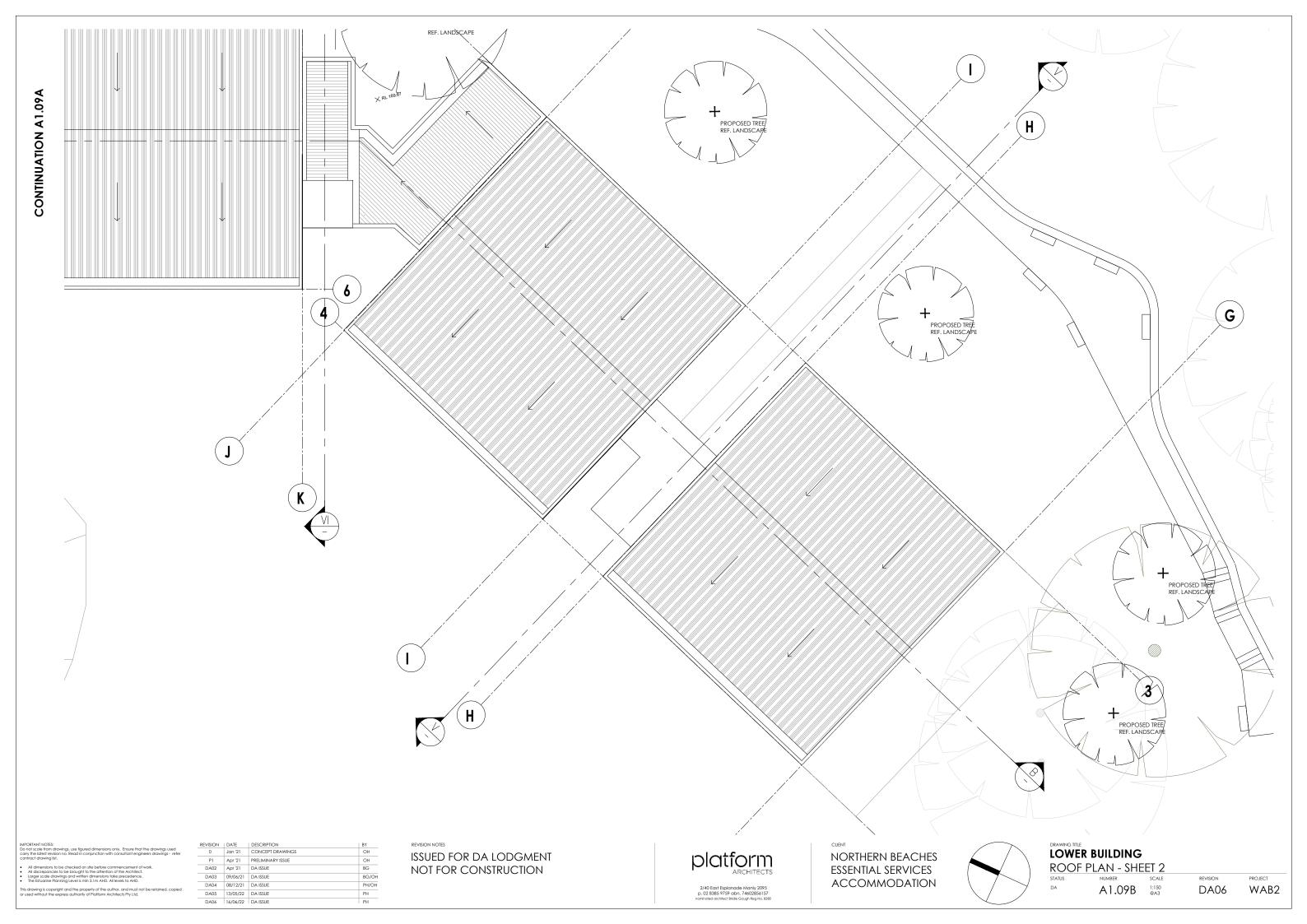


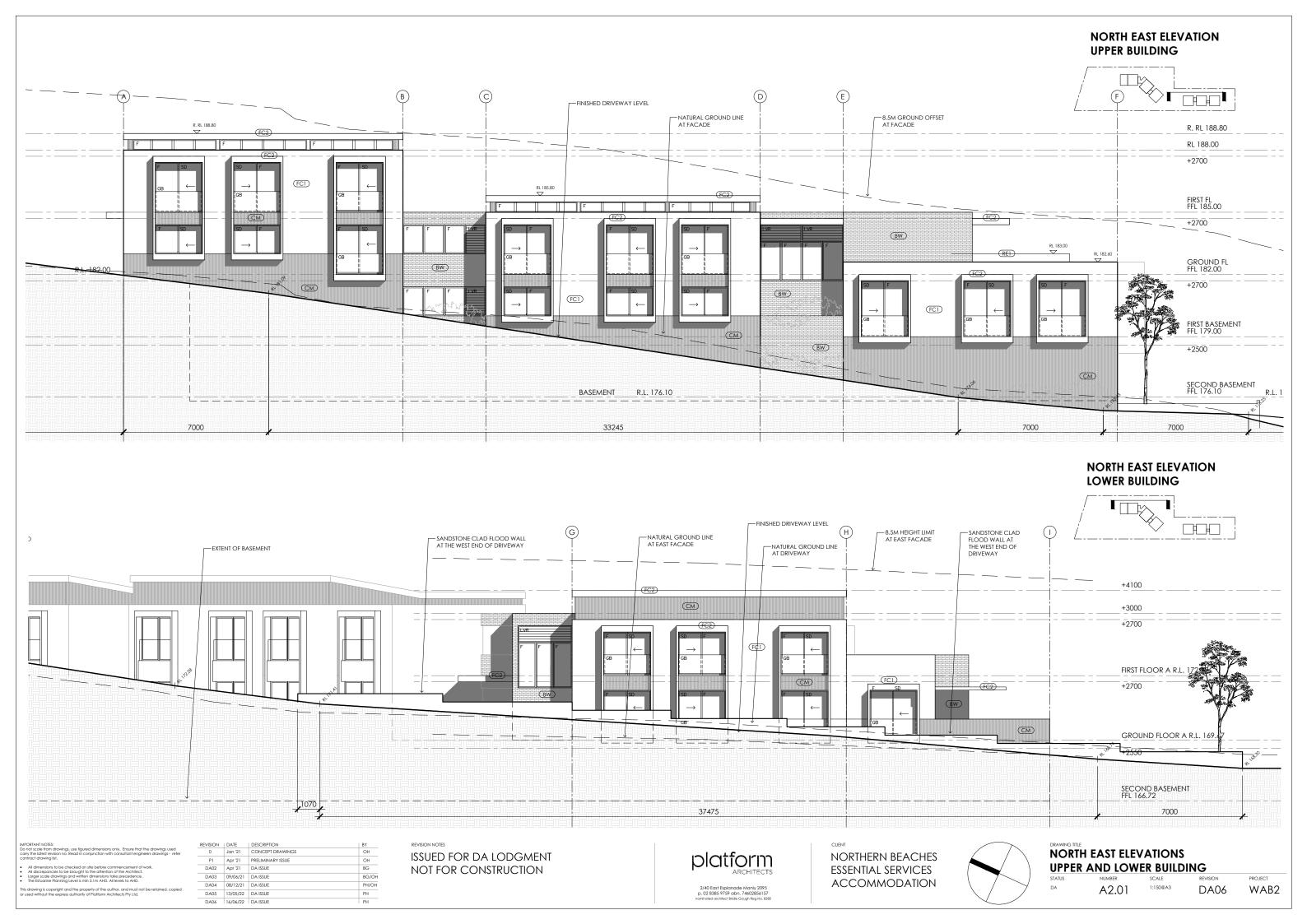


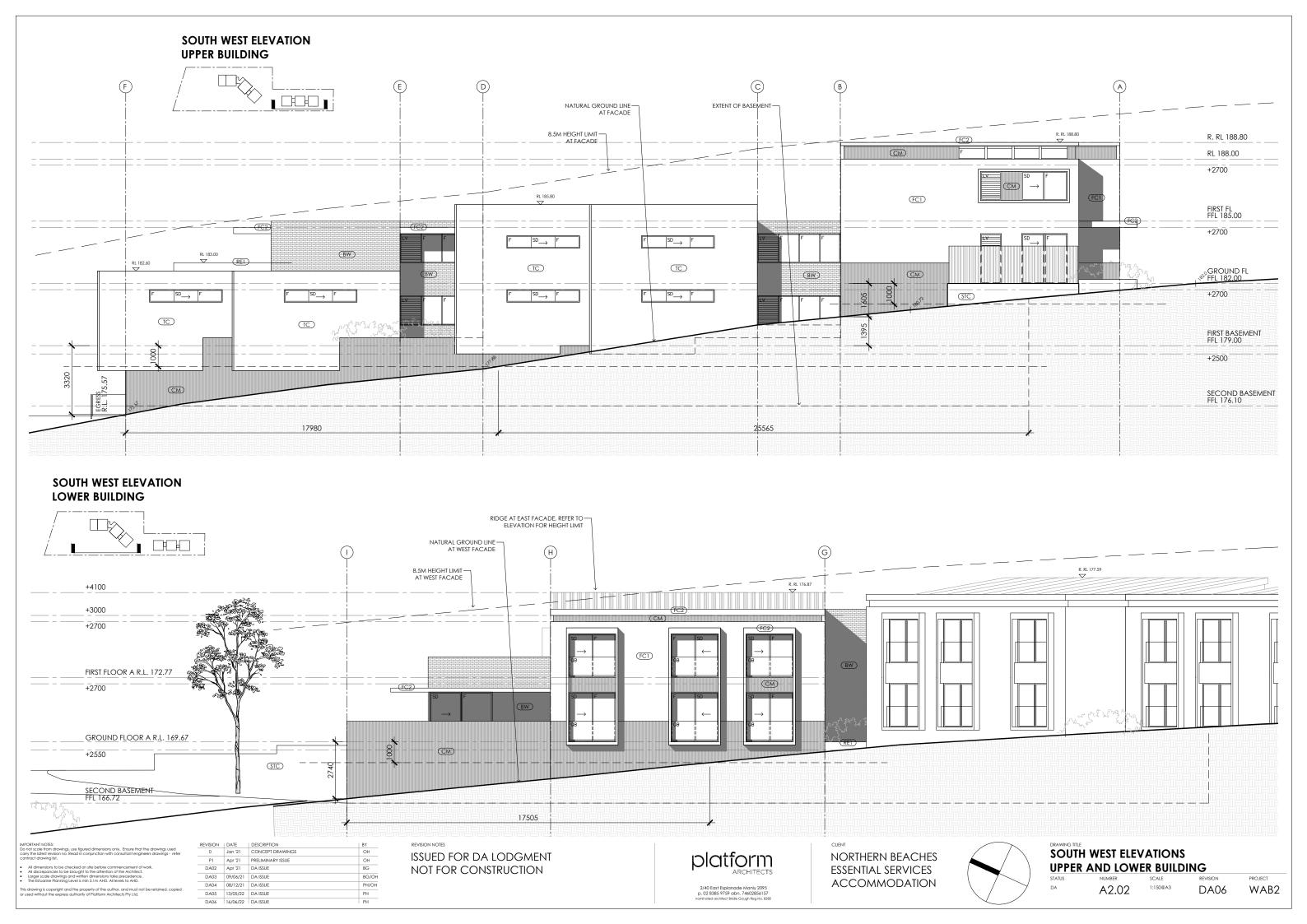




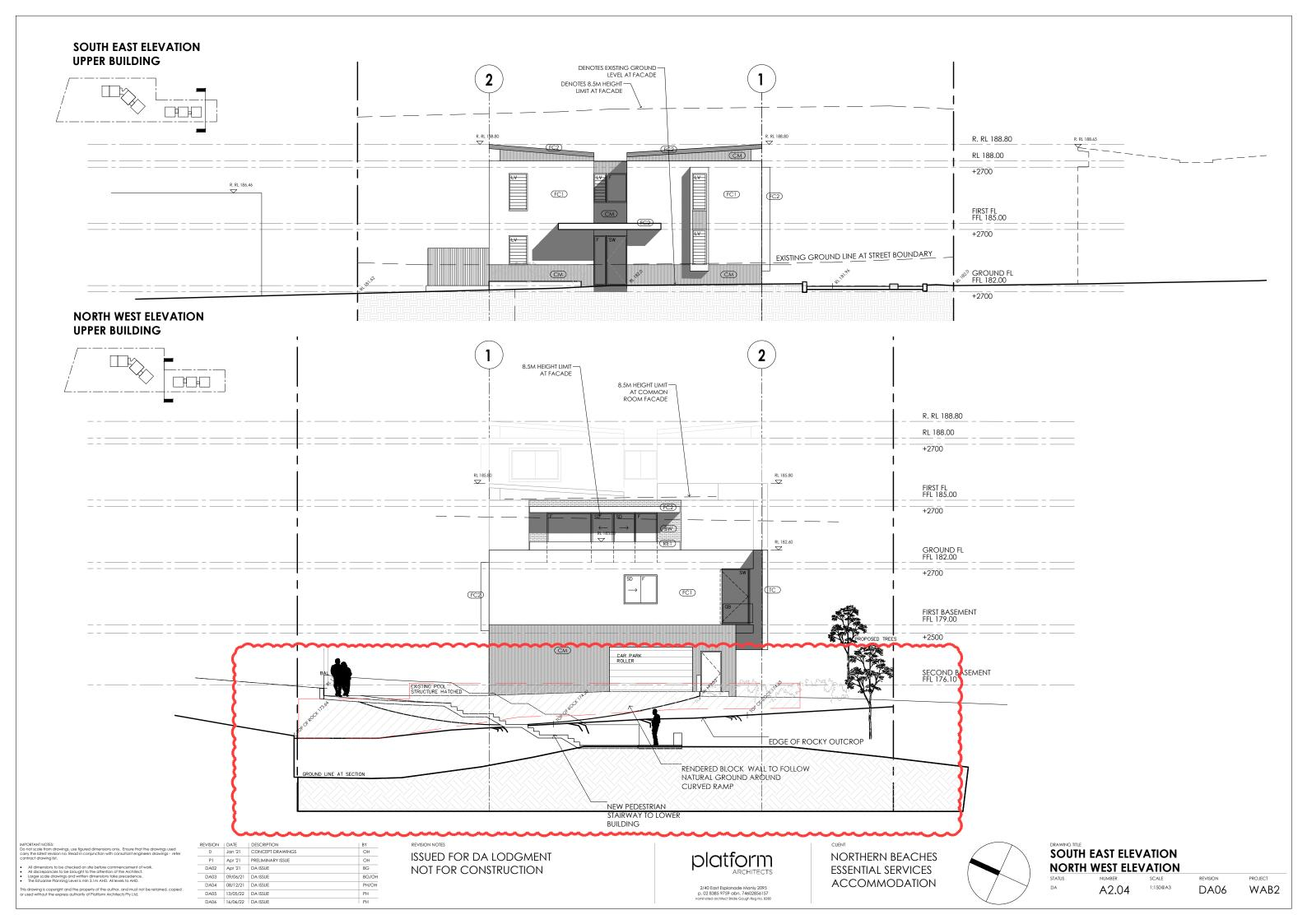


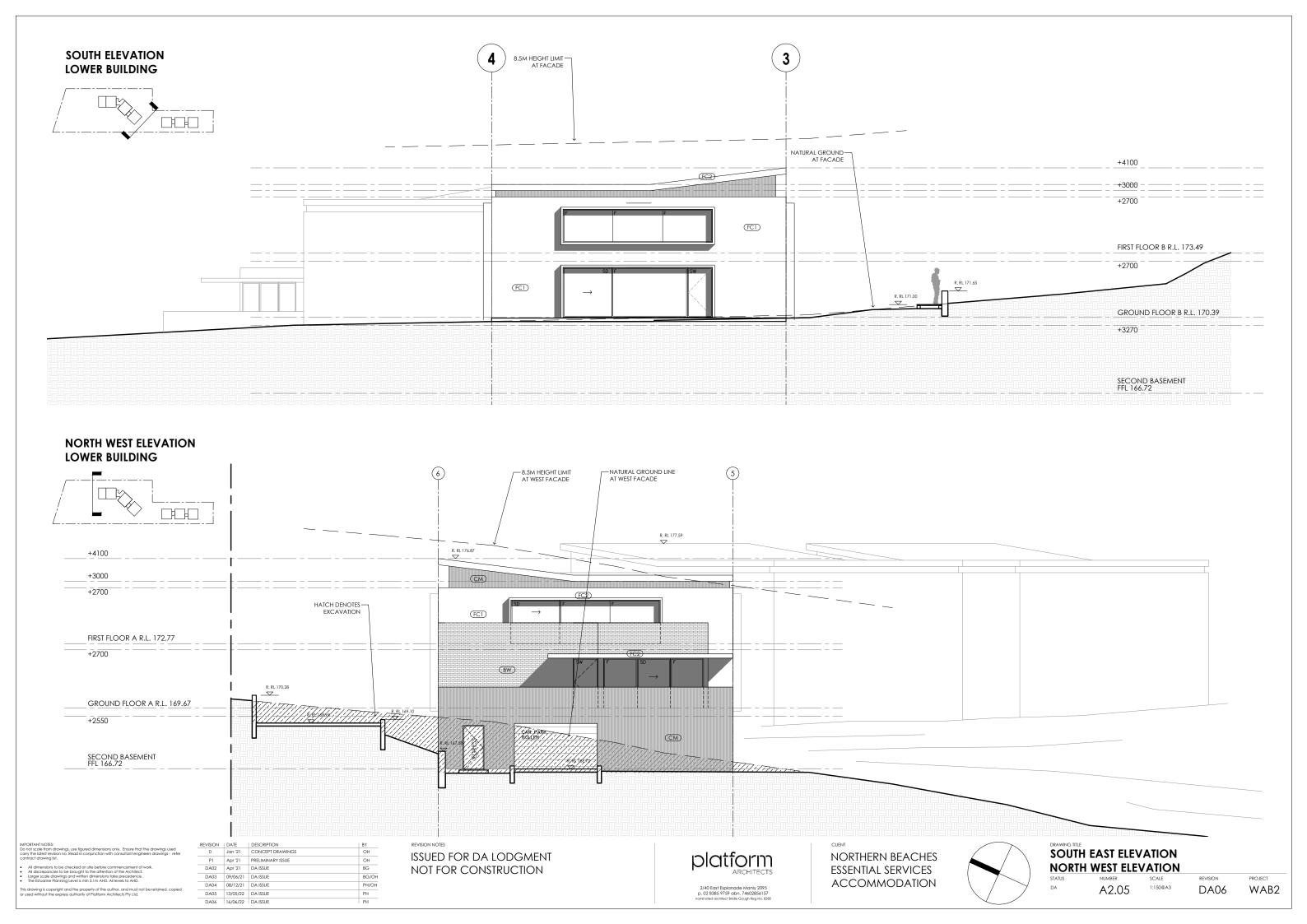




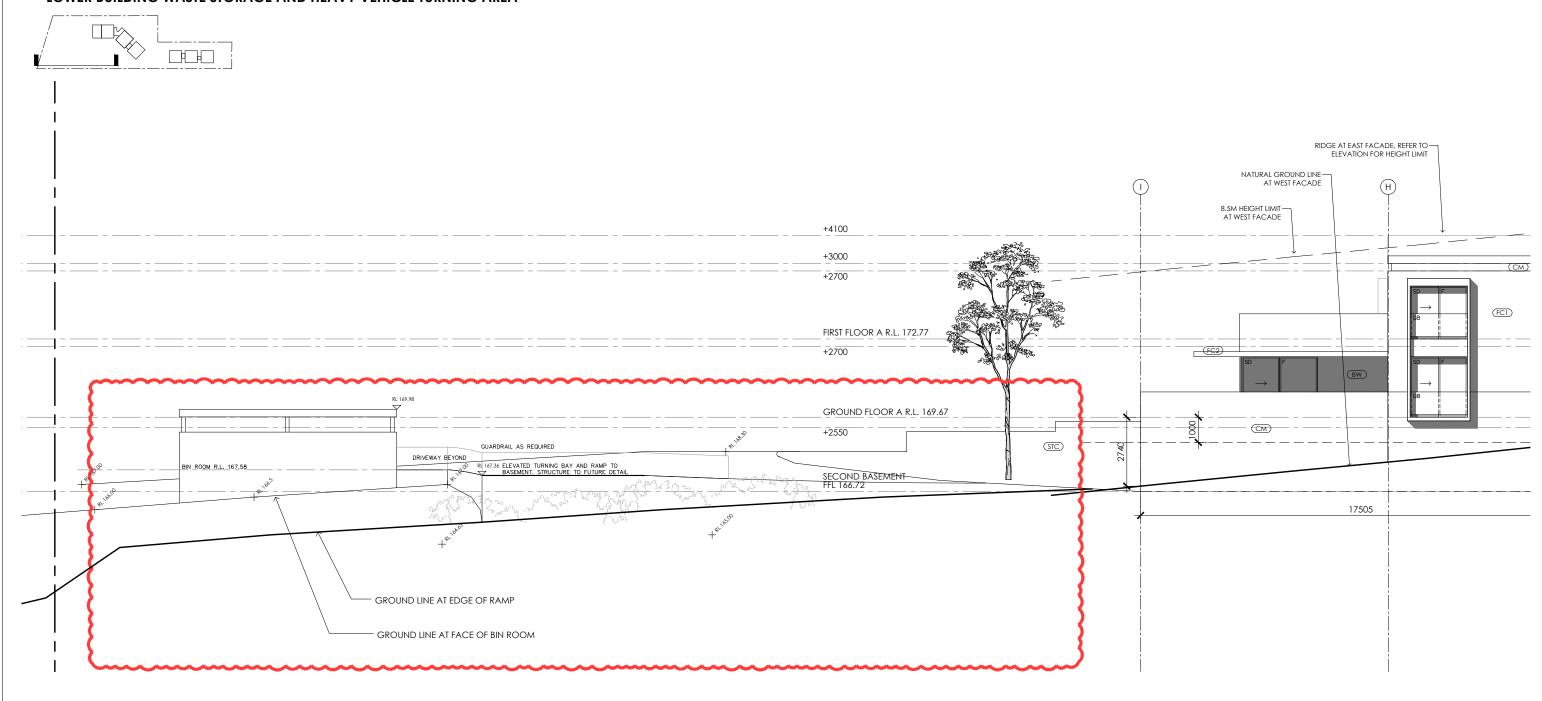








SOUTH WEST ELEVATION LOWER BUILDING WASTE STORAGE AND HEAVY VEHICLE TURNING AREA

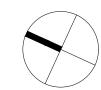


| REVISION | DATE | DESCRIPTION | 0 | Jan '21 | CONCEPT DRAWINGS | P1 | Apr '21 | PRELIMINARY ISSUE | DA02 | Apr '21 | DA ISSUE | BG/OH PH/OH DA03 09/06/21 DA ISSUE DA04 08/12/21 DA ISSUE DA05 13/05/22 DA ISSUE DA06 16/06/22 DA ISSUE

ISSUED FOR DA LODGMENT NOT FOR CONSTRUCTION



NORTHERN BEACHES **ESSENTIAL SERVICES** ACCOMMODATION

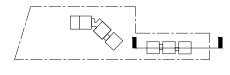


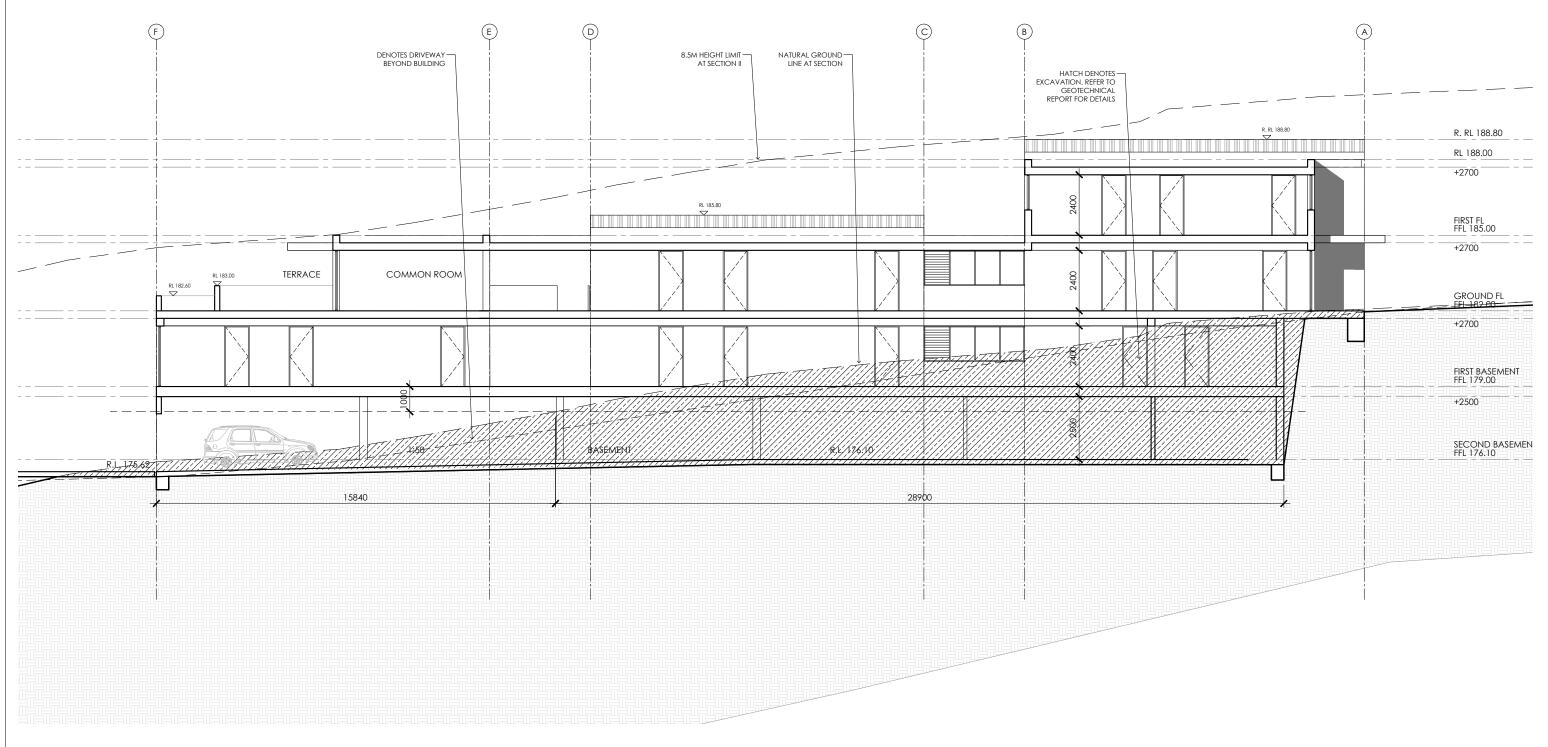
SOUTH WEST ELEVATION LOWER BLDG WASTE AND TURNING AREA

A2.06

DA06

SECTION A **UPPER BUILDING**





 REVISION
 DATE
 DESCRIPTION

 0
 Jan '21
 CONCEPT DRAWINGS

 P1
 Apr '21
 PRELIMINARY ISSUE

 DA02
 Apr '21
 DA ISSUE
 DA03 09/06/21 DA ISSUE DA04 08/12/21 DA ISSUE BG/OH PH/OH DA05 13/05/22 DA ISSUE DA06 16/06/22 DA ISSUE

ISSUED FOR DA LODGMENT NOT FOR CONSTRUCTION



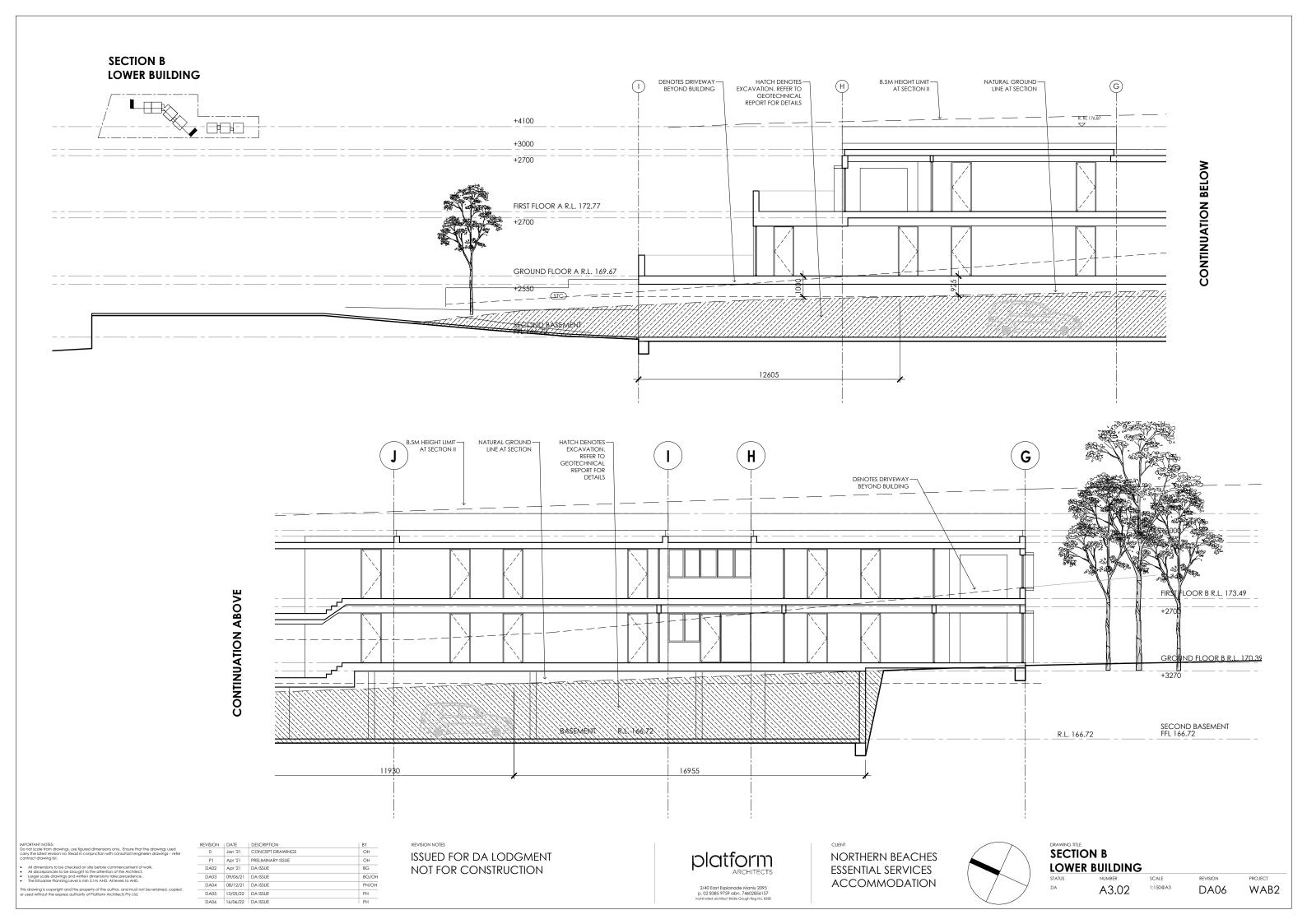
NORTHERN BEACHES **ESSENTIAL SERVICES** ACCOMMODATION

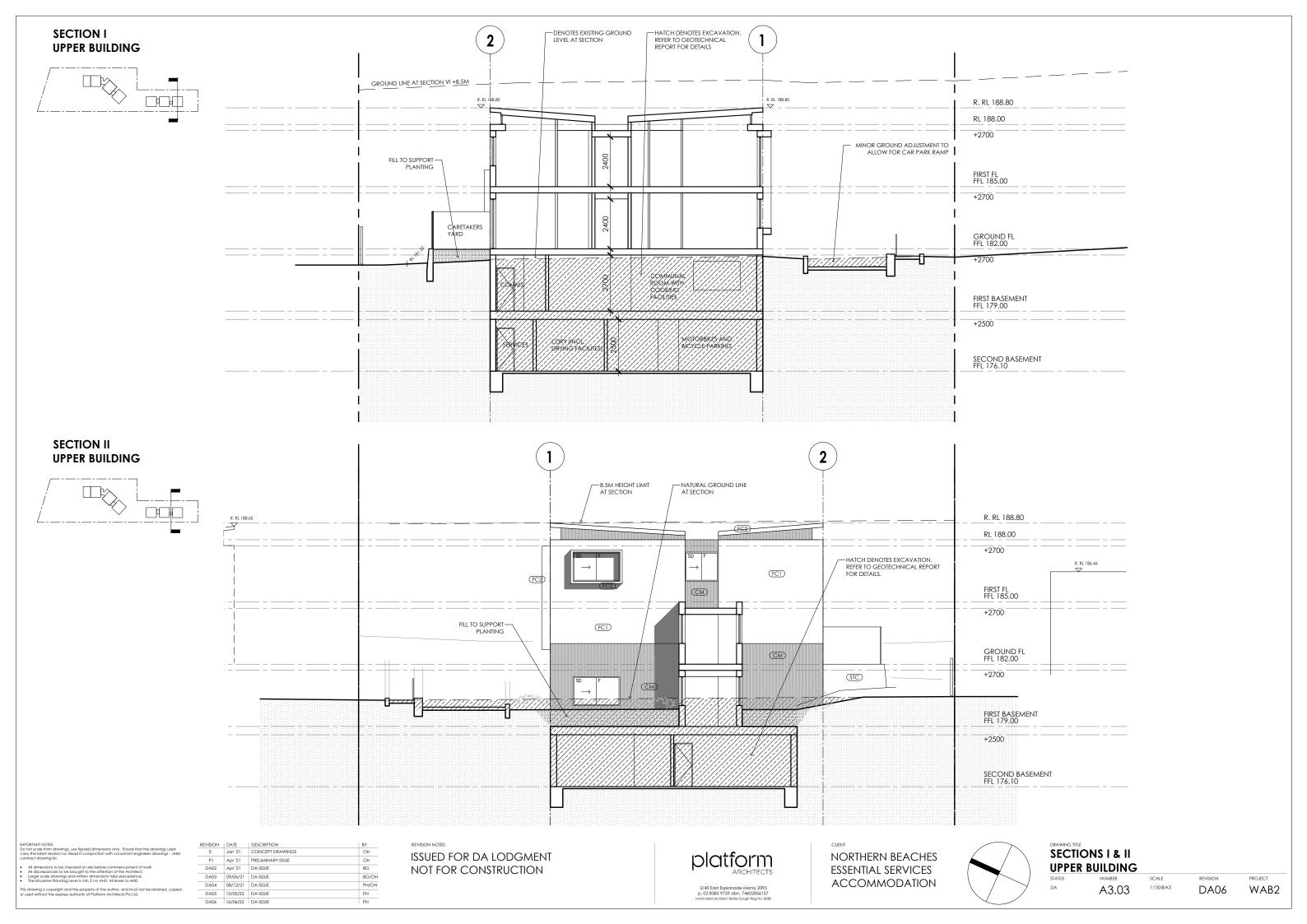


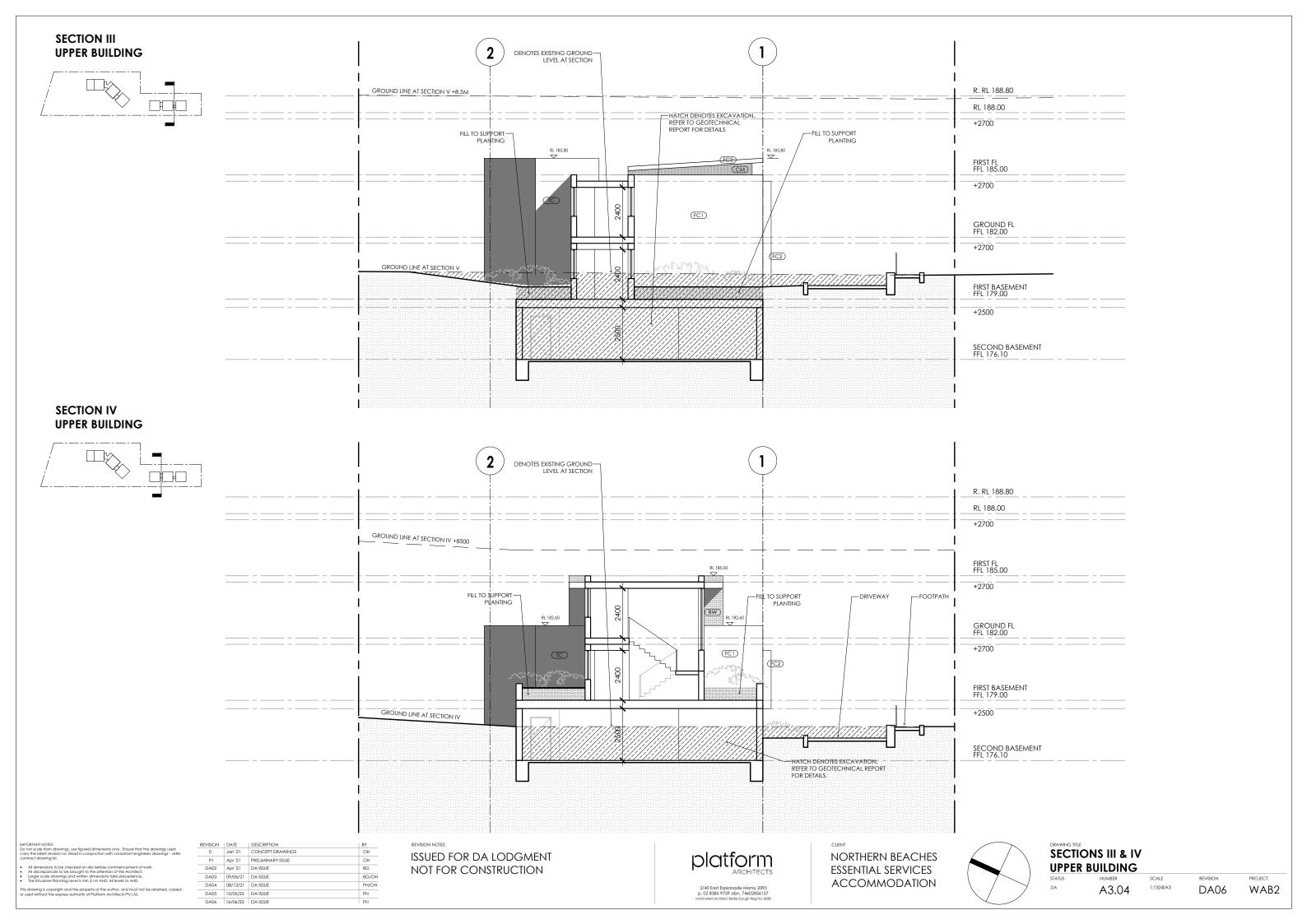
SECTION A **UPPER BUILDING**

A3.01

PROJECT DA06

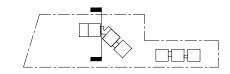


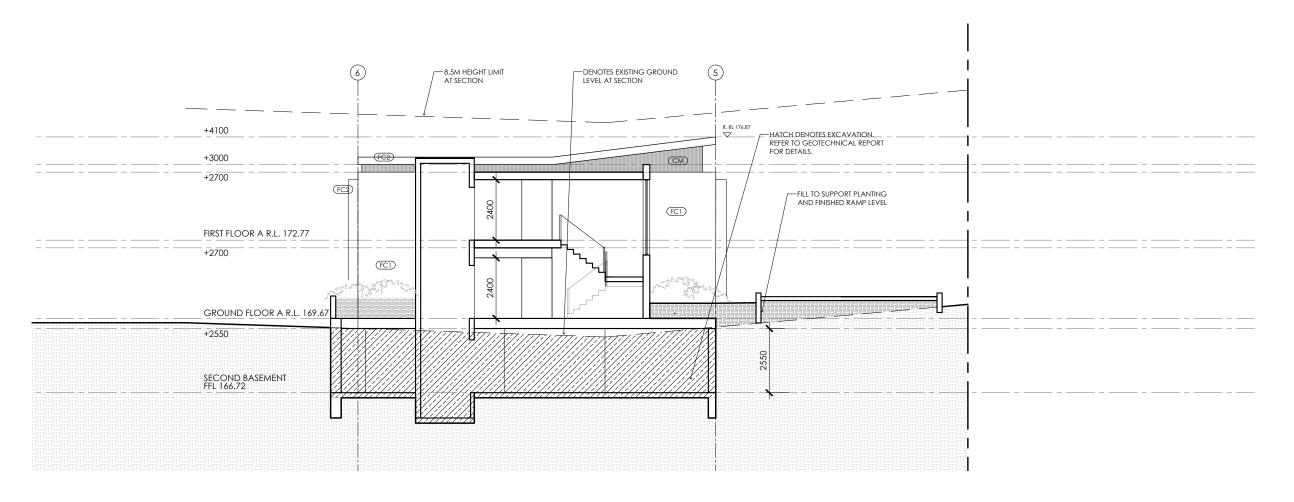




SECTION V LOWER BUILDING HAZE-DEPOSITE FICALVATION RETER TO GEOFICINALIA. REPORT FOR DETAILS ASSECTION V LOWER BUILDING HAZE-DEPOSITE FICALVATION RETER TO GEOFICINALIA. REPORT FOR DETAILS THAT SECTION INFO AT SECTION OF THE PROPERTY OF THE PROPERTY

SECTION VI LOWER BUILDING





IMPORTANT NOTES:

Do not scale from drawings, use figured dimensions only. Ensure that the drawings use carry the latest revision no. Read in conjunction with consultant engineers drawings - recontract drawing list.

All dimensions to be checked on site before commencement of w All discrepancies to be brought to the attention of the Architect.

Larger scale drawings and written dimensions take precedence.
The Stuarine Planning Level is min 3.1m AHD. All levels to AHD.
Is drawing is copyright and the property of the author, and must not be retained, copies under the express cultivarily of Platform Architects Platform.

 REVISION
 DATE
 DESCRIPTION
 BY

 0
 Jon "21
 CONCEPT DRAWINGS
 OH

 P1
 Apr "21
 PRELIMINARY ISSUE
 OH

 DA02
 Apr "21
 DA ISSUE
 BG

 DA03
 09/06/21
 DA ISSUE
 BG/OH

 DA04
 08/12/21
 DA ISSUE
 PH/OH

 DA05
 13/05/22
 DA ISSUE
 PH

 DA06
 16/06/22
 DA ISSUE
 PH

ISSUED FOR DA LODGMENT NOT FOR CONSTRUCTION

platform

NORTHERN BEACHES
ESSENTIAL SERVICES
ACCOMMODATION



SECTIONS V & VI LOWER BUILDING

DWER BUILDING
US NUMBER
A3.05

+4100

+3000

+2700

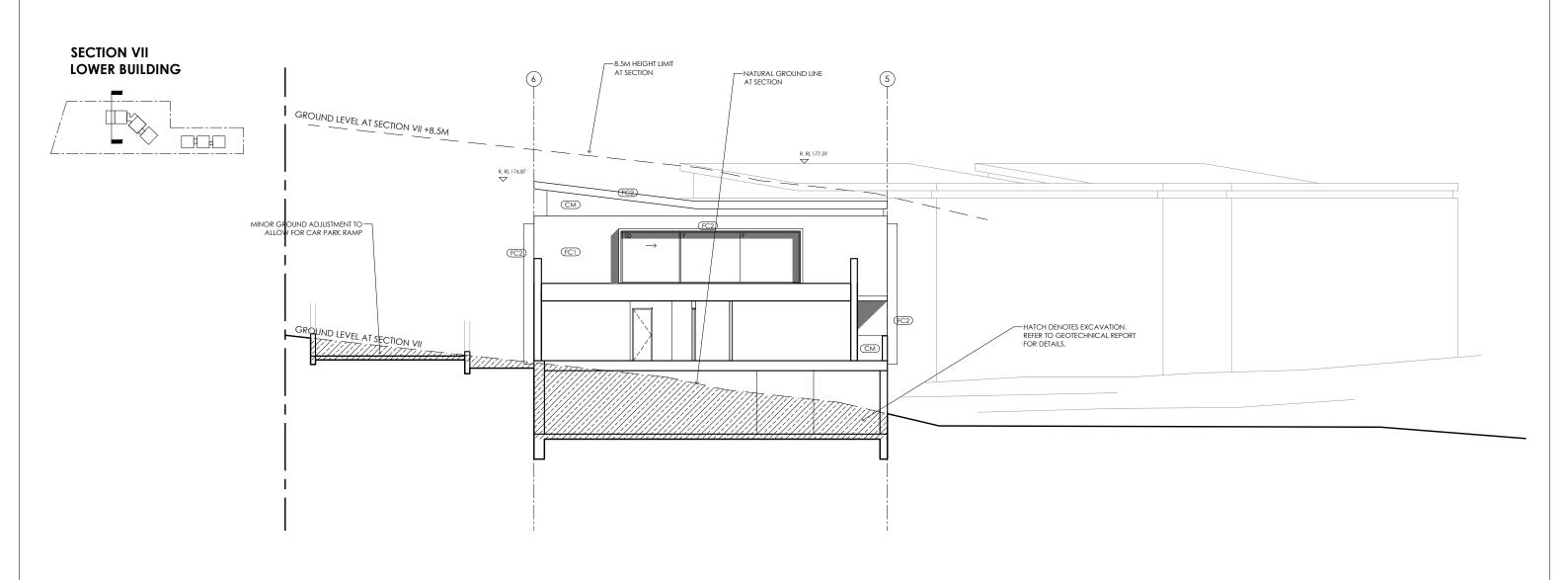
+3270

FIRST FLOOR B R.L. 173.49

GROUND FLOOR B R.L. 170.39

SECOND BASEMENT FFL 166.72

cale revision DA06

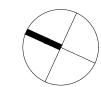


REVISION	DATE	DESCRIPTION	BY
0	Jan '21	CONCEPT DRAWINGS	ОН
P1	Apr '21	PRELIMINARY ISSUE	ОН
DA02	Apr '21	DA ISSUE	BG
DA03	09/06/21	DA ISSUE	BG/OH
DA04	08/12/21	DA ISSUE	PH/OH
DA05	13/05/22	DA ISSUE	PH
DA06	16/06/22	DA ISSUE	PH

ISSUED FOR DA LODGMENT NOT FOR CONSTRUCTION



NORTHERN BEACHES **ESSENTIAL SERVICES** ACCOMMODATION



SECTION VII LOWER BUILDING

A3.06

DA06







LIGHT TIMBER AND METAIL STRUCTURE MAXIMIZING CONTACT WITH LANDSCAPING

LOW SANDSTONE RETAINING WALLS PROVIDED WHERE REQUIRED FOR STRUCTURAL AND STORMWATER PURPOSE

FOOTPATH FOLLOWS NATURAL TERAIN AND LANDSCAPING. STEPS FOLLOW EXISTING SLOPES AROUND THE ROCK BANK FEATURE THAT REMAINS MAINTAINED. OUTDOOR RELAXING AREAS ARE CREATED AND PROVIDED WITH BENCHES

IMPORTANT NOTES:

Do not scale from drawings, use figured dimensions only. Ensure that the drawings used carry the latest revision no. Read in conjunction with consultant engineers drawings - refecontract drawing list.

All discrepancies to be brought to the attention of the Architect.

Larger scale drawings and written dimensions take precedence.

Larger scale drawings and written dimensions take precedence.
The Estuarine Planning Level is mln 3.1m AHD. All levels to AHD.
drawing is copyright and the property of the author, and must not be retained, copier

REVISION	DATE	DESCRIPTION	BY
0	Jan '21	CONCEPT DRAWINGS	OH
P1	Apr '21	PRELIMINARY ISSUE	ОН
DA02	Apr '21	DA ISSUE	BG
DA03	09/06/21	DA ISSUE	BG/OH
DA04	08/12/21	DA ISSUE	PH/OH
DA05	13/05/22	DA ISSUE	PH
DA06	16/06/22	DA ISSUE	PH

ISSUED FOR DA LODGMENT NOT FOR CONSTRUCTION







A4.01

DA06