
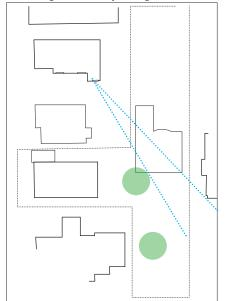


Existing View



Existing View Key Diagram





Disclaimer: The photomontages have been prepared according to the survey information provided by Geosurv and photographs provided by the client. The methodology includes using 3d modelling software to create the existing context, proposed built forms and match the photographs to the 3d model based on existing reference points.



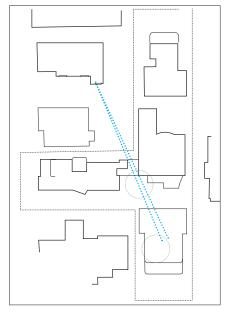
*The mullions on window have been made translucent to

better represent view access through the opening.

Bedroom View Analysis From Unit4/16 Boyle St

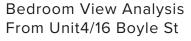
Proposed DA

Proposed DA View Key Diagram






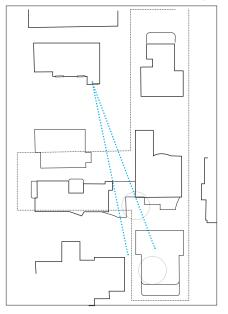
Disclaimer: The photomontages have been prepared according to the survey information provided by Geosurv and photographs provided by the client. The methodology includes using 3d modelling software to create the existing context, proposed built forms and match the photographs to the 3d model based on existing reference points.



Proposed DA Amendment



Proposed Amendment View Key Diagram






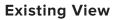
Disclaimer: The photomontages have been prepared according to the survey information provided by Geosurv and photographs provided by the client. The methodology includes using 3d modelling software to create the existing context, proposed built forms and match the photographs to the 3d model based on existing reference points.





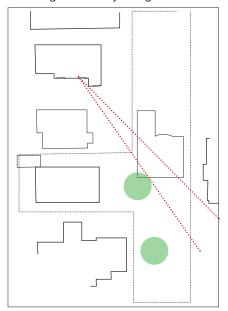








Existing View Key Diagram

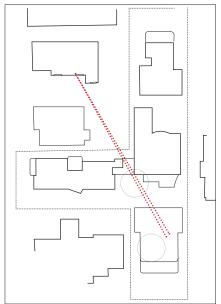




Disclaimer: The photomontages have been prepared according to the survey information provided by Geosurv and photographs provided by the client. The methodology includes using 3d modelling software to create the existing context, proposed built forms and match the photographs to the 3d model based on existing reference points.









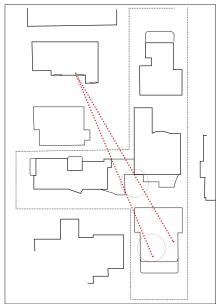
Disclaimer: The photomontages have been prepared according to the survey information provided by Geosurv and photographs provided by the client. The methodology includes using 3d modelling software to create the existing context, proposed built forms and match the photographs to the 3d model based on existing reference points.





Proposed DA Amendment





*The mullions on window have been made translucent to

better represent view access through the opening.



Disclaimer: The photomontages have been prepared according to the survey information provided by Geosurv and photographs provided by the client. The methodology includes using 3d modelling software to create the existing context, proposed built forms and match the photographs to the 3d model based on existing reference points.







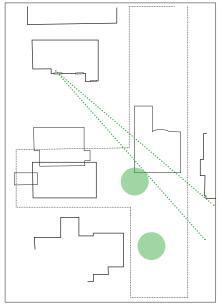







Existing View

Existing View Key Diagram



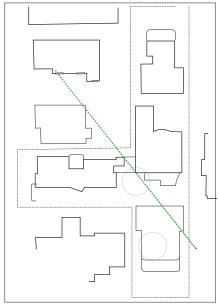


Disclaimer: The photomontages have been prepared according to the survey information provided by Geosurv and photographs provided by the client. The methodology includes using 3d modelling software to create the existing context, proposed built forms and match the photographs to the 3d model based on existing reference points.




Proposed DA

Proposed DA View Key Diagram



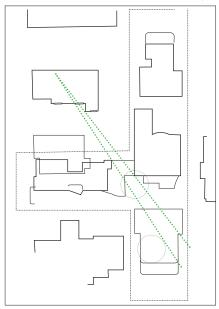


Disclaimer: The photomontages have been prepared according to the survey information provided by Geosurv and photographs provided by the client. The methodology includes using 3d modelling software to create the existing context, proposed built forms and match the photographs to the 3d model based on existing reference points.



Proposed DA Amendment

Proposed Amendment View Key Diagram





Disclaimer: The photomontages have been prepared according to the survey information provided by Geosurv and photographs provided by the client. The methodology includes using 3d modelling software to create the existing context, proposed built forms and match the photographs to the 3d model based on existing reference points.



Site Visit Verification Photography