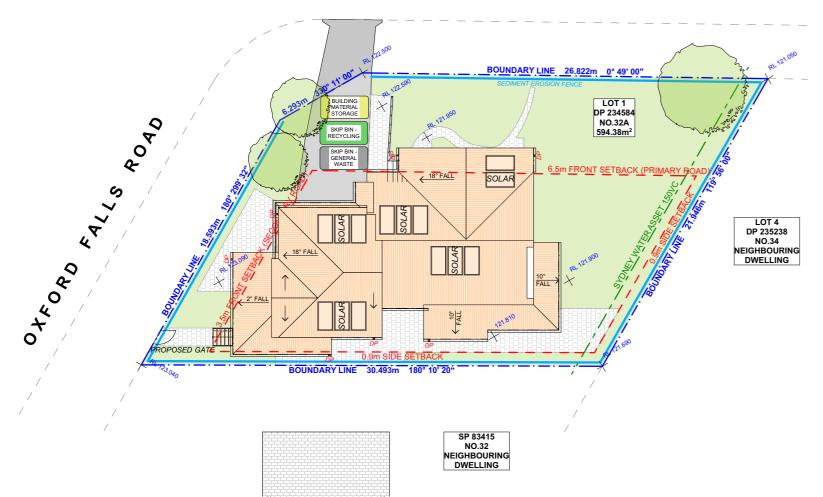
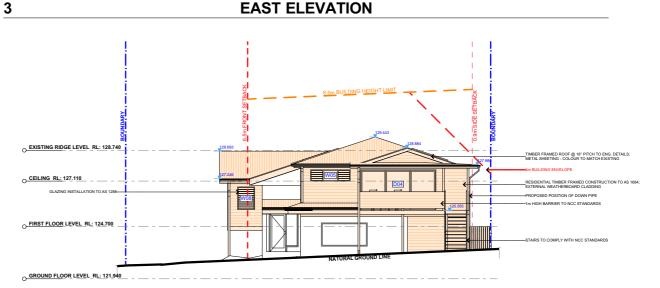




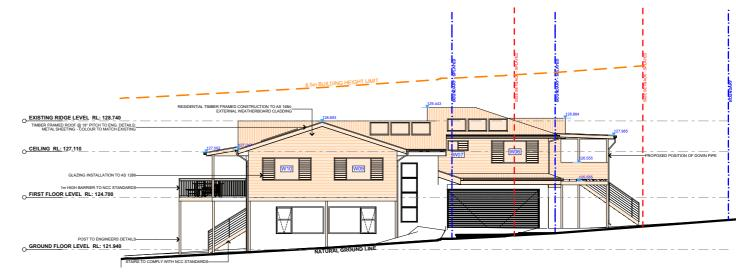
OXFORD FALLS ROAD



EAST ELEVATION



SOUTH ELEVATION



5 **WEST ELEVATION**

SITE / ROOF / SEDIMENT EROSION / WASTE MANAGEMENT PLAN



w: www.actionplans.com.au

REV.	DATE	COMMENTS	DRWN	NOTES This drawing is the copyright of Action Plans and not be altered, reproduced or transmitted in any form or by an means in part or in whole with the written permission of Action Plans. Do not scale measure from drawings. Figured dimension are to be used only. The Builder/Contractor shall check and verify all levels an dimensions on site prior to commencement of any work creation of shop drawings, or fabrication of components. All errors and omissions are to be verified by the Builder/Contractor and referred to the designer prior to the
А	13/09/2019	INITIAL DESIGN PLAN	DLR	
В	23/09/2019	FIRST DESIGN AMENDMENT	EAS	
С	18/10/2019	SECOND DESIGN AMENDMENT	DLR	
D	21/10/2019	THIRD DESIGN AMENDMENT	DLR	
E	17/12/2019	DA SUBMISSION	DLR	
commencement of v				commencement of works.

LEGEND

CLIENT LENA & CRAIG LOWE

PROJECT ADDRESS 32A OXFORD FALLS ROAD BEACON HILL 2100

DRAWING NO. NP01

DATE Thursday, December DRAWING NAME NOTIFICATION PLAN

SCALE 19, 2019 @A3

