DEVELOPMENT APPLICATION

DRAWING SCHEDULE

PROPOSED SITE PLAN 01 DRIVEWAY GRADE DETAILS 02

ISSUE DETAILS

B 04.04.22 ISSUED FOR DEVELOPMENT APPLICATION

ADDITIONAL INFORMATION

- A01 SURVEY PLAN
- A02 WASTE MANAGEMENT PLAN
- A03 OWNER'S CONSENT
- A04 COST SUMMARY REPORT
- A05 STATMENT OF ENVIRONMENTAL EFFECTS
- A06 ARBORIST REPORT

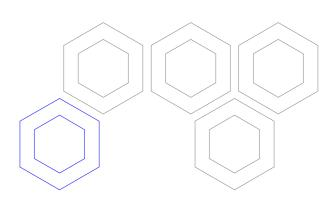




PROPOSED FOUR ATTACHED DWELLINGS

35 Kenneth Road, Manly Vale

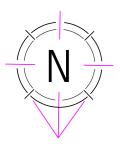
Amanda Hunt

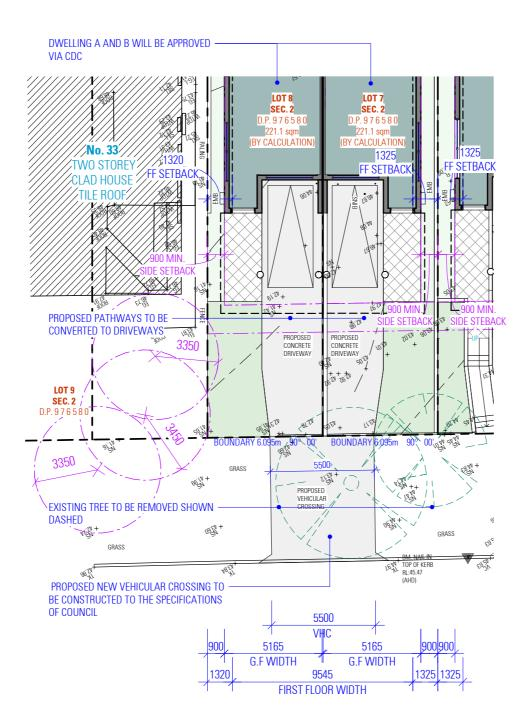






www.es.com.au





PROPOSED SITE PLAN

SITE LEGEND							
KEY	ITEM	SYMBOL					
	GROUND FLOOR AREA						
	LINE OF FIRST FLOOR						
	SITE BOUNDARY	<u> </u>					

	N	0	т	Е	s	

L ALL DIMENSIONS ARE IN MILLIMETERS
L. VERIFY ALL DIMENSIONS ON SITE
L. VERIFY ALL DIMENSIONS ON SITE
L. VERIFY ALL DIMENSIONS ON SITE
L. USE DRAWINGS HAVE BEEN PREPARED BY ES DESIGN,
AND SHALL REMAIN THE PROPERTY OF THE SAME. NO
PORTION OF THESE ORAVINGS, WHETHER IN PART OR
L. VERIFY ALL DISCREPARCES WITH THE DESIGNER
S. ALL WORKS TO COMPLY WITH THE NATIONAL
CONSTRUCTION CODE (B.C.A) & AUSTRALIAN STANDARDS
SUBJECT TO COPYRIGHT LAWS.

COPYRIGHT



NOT FOR CONSTRUCTION

PROPOSED FOUR ATTACHED DRAWING DWELLINGSPROPOSED SITE PLAN35 Kenneth Road Manly Vale

Amanda Hunt ISSUE B 04.04.22

SCALE 1:200/A3

dwg No. 21142 - 01

