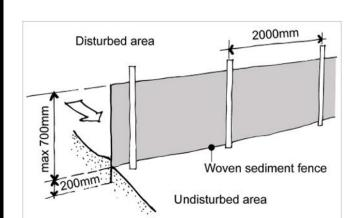


AREA CALCULATION								
	AREA (m2) PERCENTAGE							
Site	237,3							
Total Open Space	94,22	39,71%						
Proposed Landscape Area	52,8	56,04%						



Sedimentation Control Fence Not to scale.

Source: www.yourhome.gov.au



	>Do no			>Contractor before quoti >If abnorma Architect. >This design reproduced	ot scale off plan. cractors to check all measurements onsite e quoting or commencing work. normalities arrise, contact the Landscape			
	ISSUE		DATE	REVISION				
]	40 Bellevue Street, Fairlight					PROJECT # 23062		
	CLIENT	т.,	Tom Dudd			DATE#	See above	DWG#
	Tom Rudd					SCALE @ A1	See Plan	Sht-101
	Master Landscape Plan			Hanna Dian		DRAWN	SA	3111-101
					CHKD	JK	REVISION	
<u>-</u> -	Jamie King Landscape Architect W: www.jamieking.com.au 22 Coonanga Road, Avalon, NSW, 2107 T: 0421 517 991 E: jamie@jamieking.com.au							

Legend

MULCH AREA

TURF AREA

TIMBER DECKING

CONCRETE PAVING

**UNIT PAVING** 

PEBBLE

GRAVEL

WATER

COBBLESTONE

MASONRY RETAINING WALL

STONE RETAINING WALL

TIMBER RETAINING WALL

BOULDER RETAINING WALL

SURFACE FALL DIRECTION

+88.88 | SURVEY (50% GREY LINES)

EXISTING ROCK OUTCROP

EXISTING TREE TO RETAIN

EXISTING TREE TO REMOVE

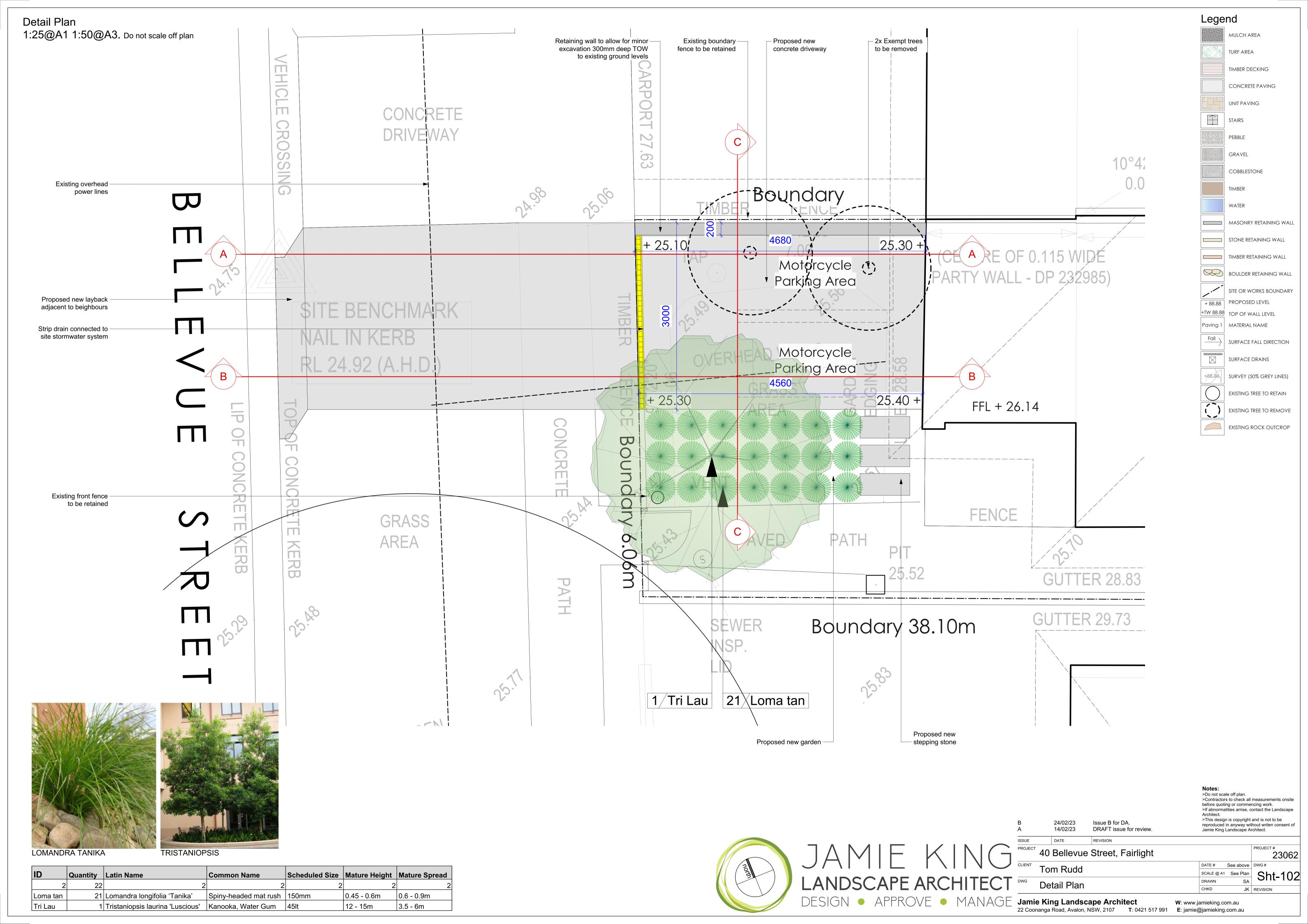
+ 88.88 PROPOSED LEVEL

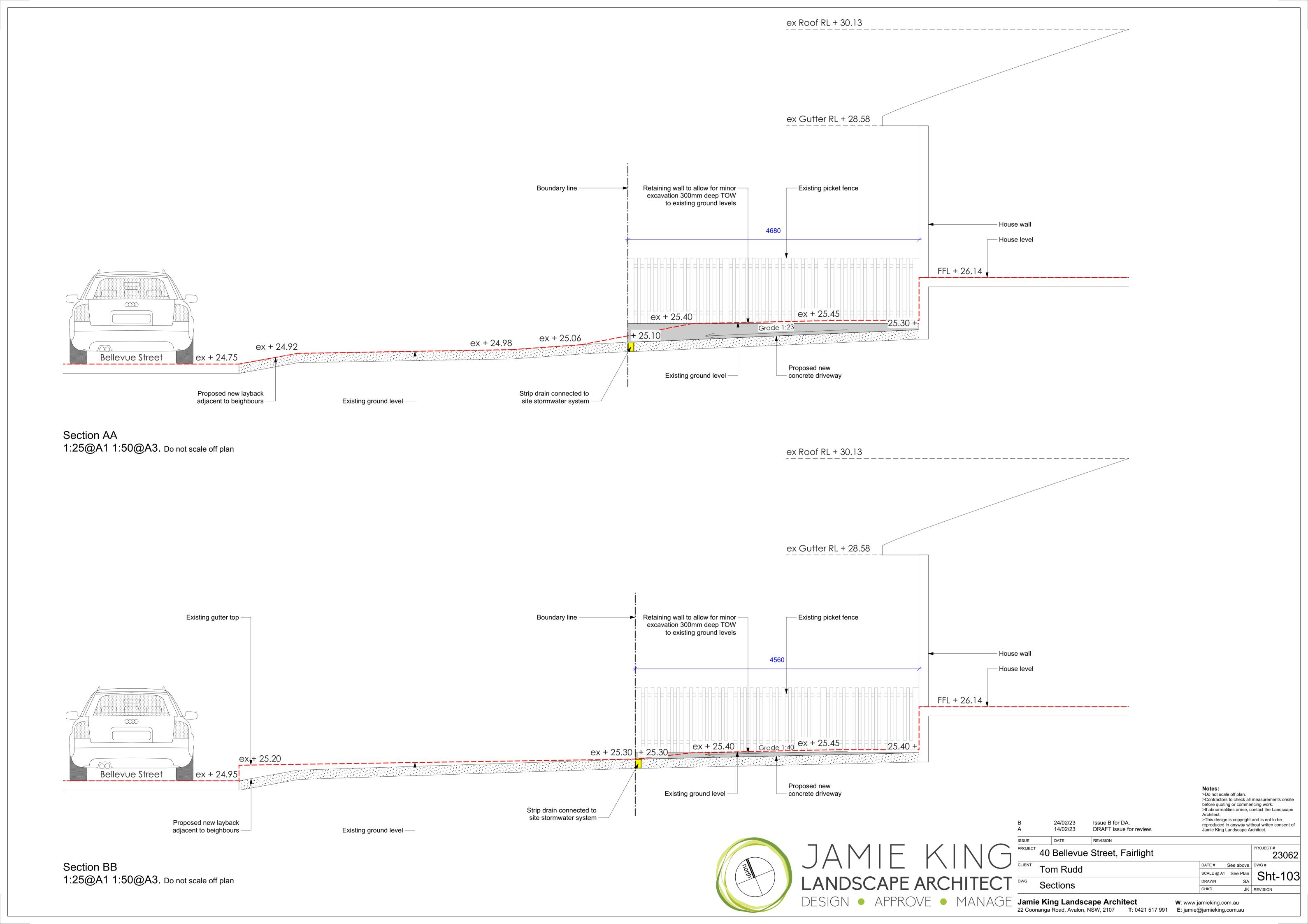
Paving 1 MATERIAL NAME

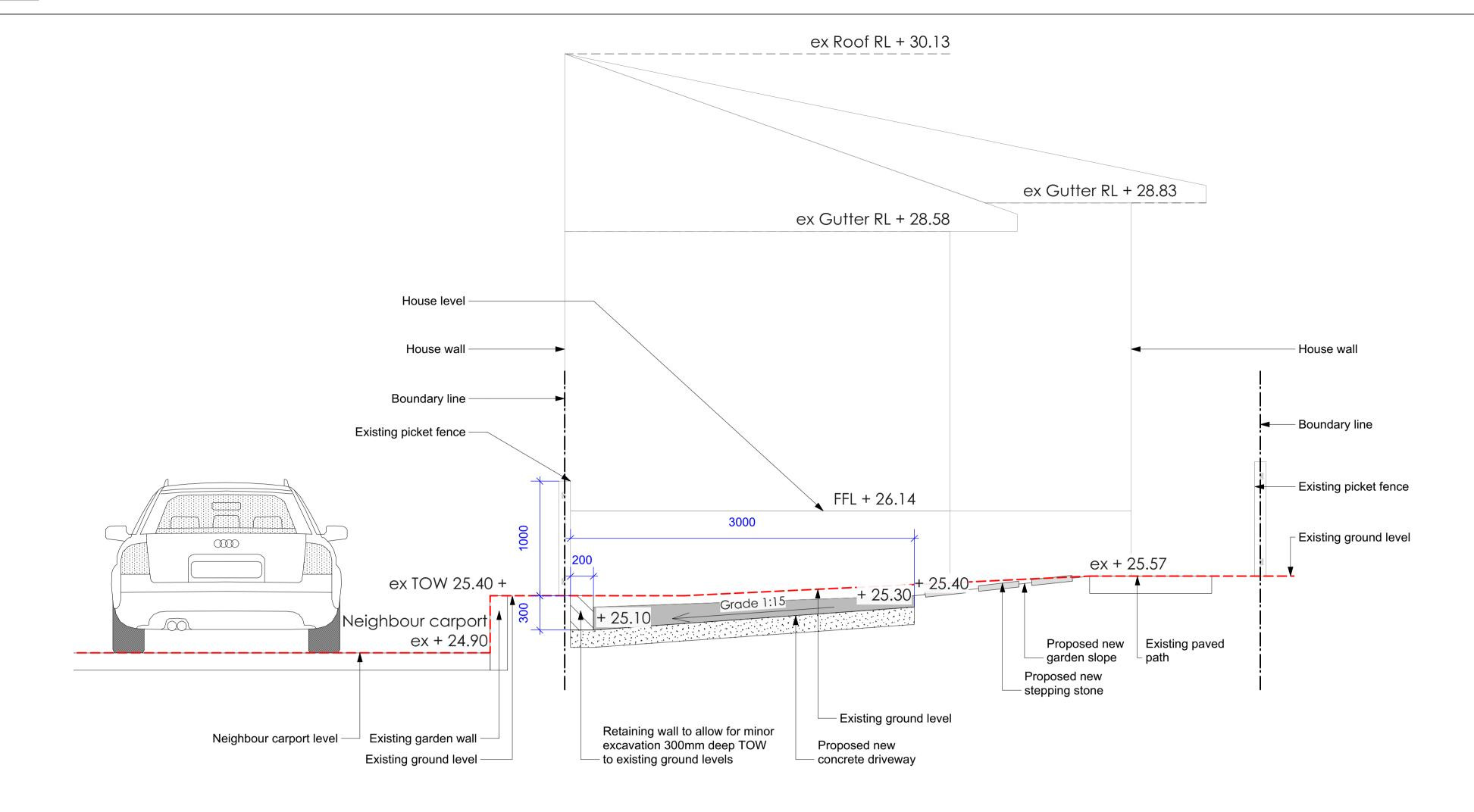
SURFACE DRAINS

+TW 88.88 TOP OF WALL LEVEL

SITE OR WORKS BOUNDARY







Section CC 1:25@A1 1:50@A3. Do not scale off plan



>Contractors to check all measurements onsite before quoting or commencing work. >If abnormalities arrise, contact the Landscape >This design is copyright and is not to be reproduced in anyway without writen consent of Jamie King Landscape Architect. Issue B for DA. DRAFT issue for review. 24/02/23 14/02/23 23062 DATE# See above DWG# SCALE @ A1 See Plan Sht-104 CHKD JK REVISION

>Do not scale off plan.