LEGEND



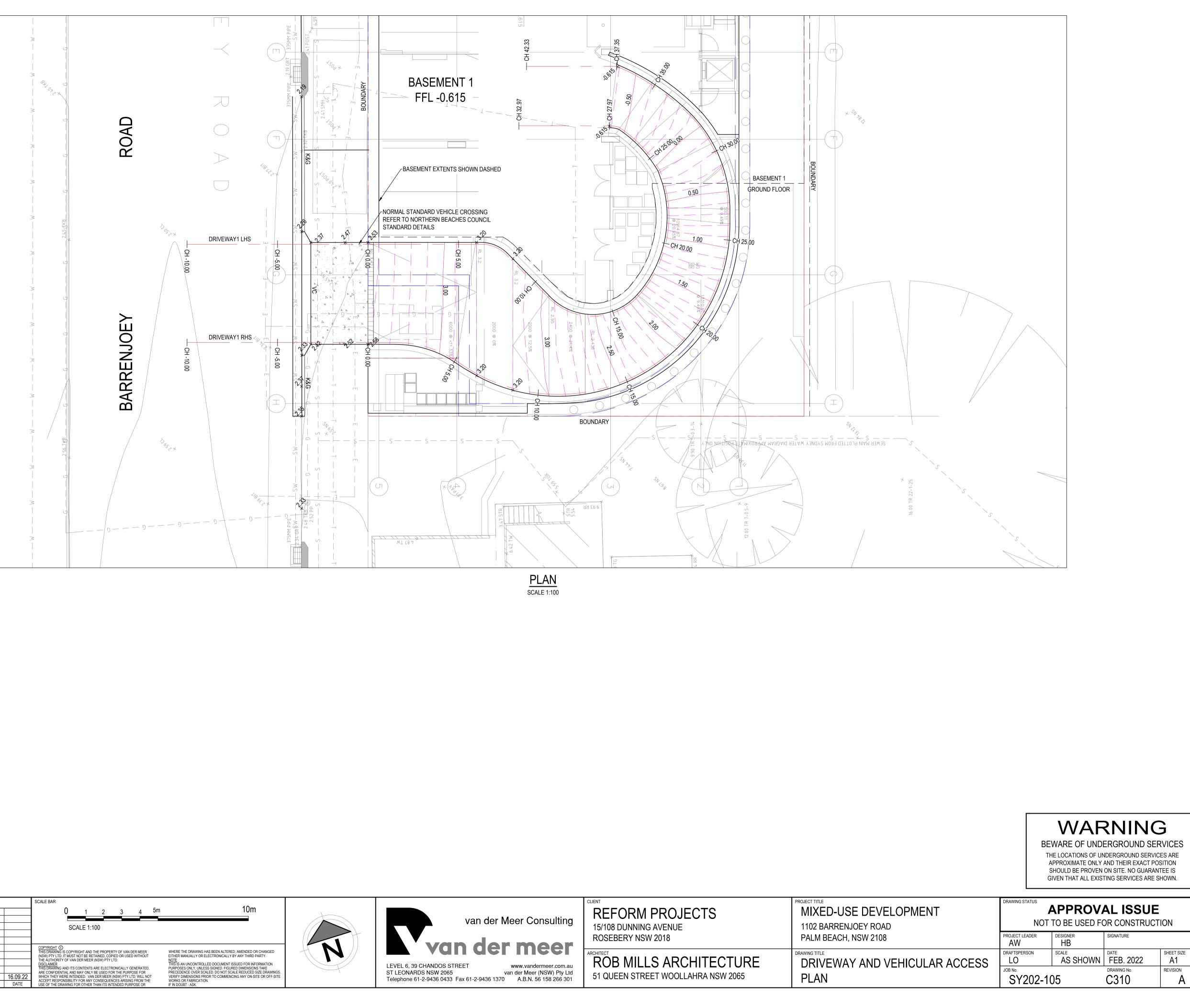
K&G

VC

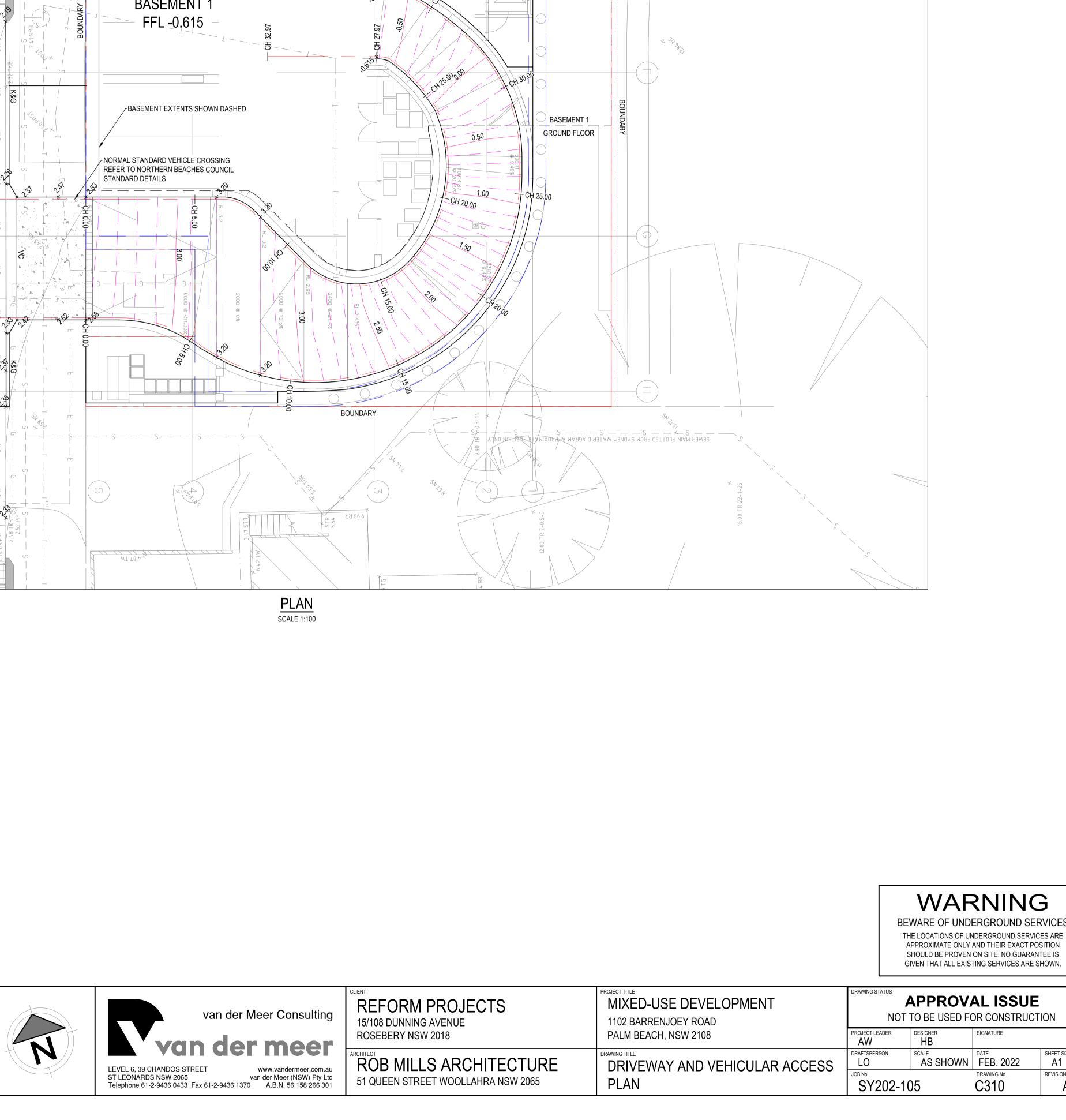
CONCRETE VEHICULAR CROSSING REFER TO NORTHERN BEACHES COUNCIL DETAILS

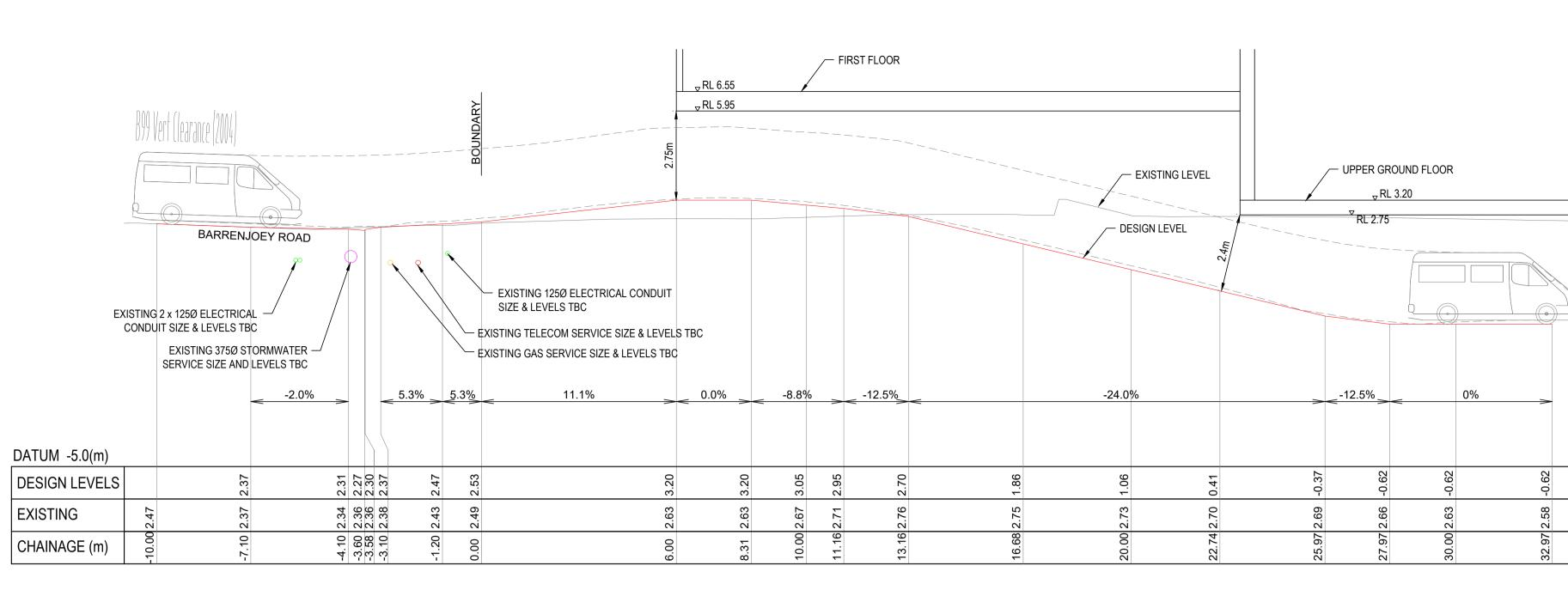
KERB & GUTTER REFER TO NORTHERN BEACHES COUNCIL DETAILS

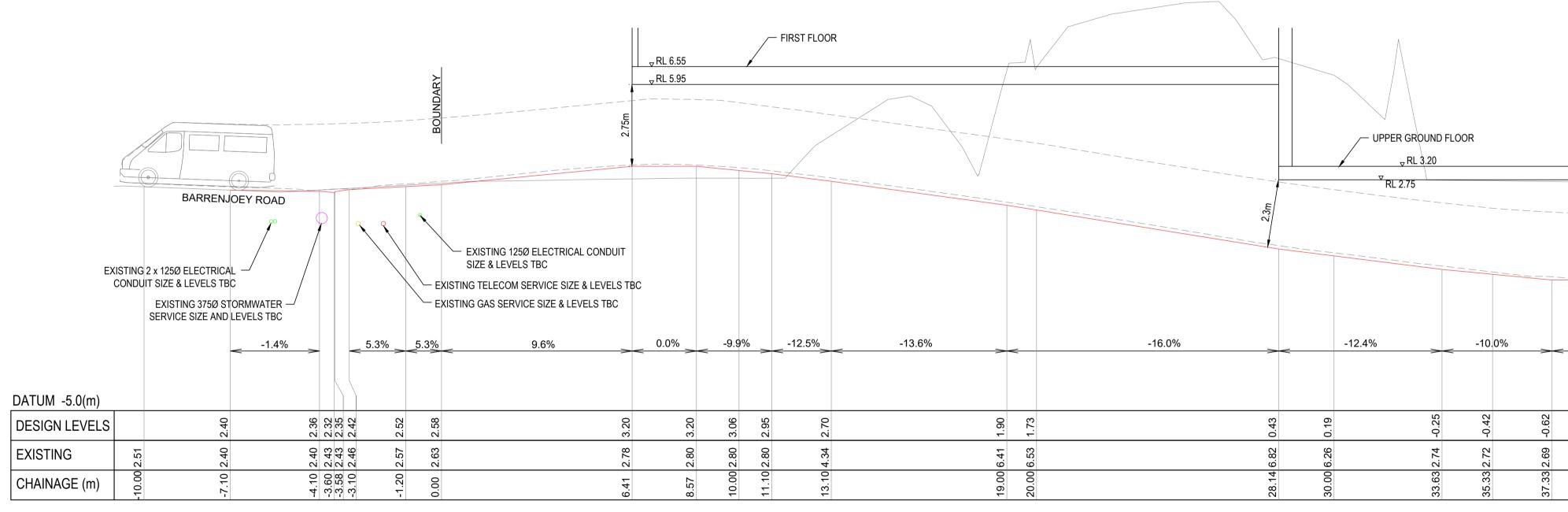
VEHICULAR CROSSING REFER TO NORTHERN BEACHES COUNCIL DETAILS



REVISIONS:				SCALE BAR					
				0 _{1 2 3 4} 5m 10m					
				SCALE 1:100					
				COPYRIGHT © THIS DRAWING IS COPYRIGHT AND THE PROPERTY OF VAN DER MEER WHERE THE DRAWING HAS BEEN ALTERED, AMENDED OR CHANGED					
				(NSW) PTY LTD. IT MUST NOT BE RETAINED, COPIED OR USED WITHOUT EITHER MANUALLY OR ELECTRONICALLY BY ANY THIRD PARTY.					
				THE AUTHORITY OF VAN DER MEER (NSW) PTY LTD. <u>NOTE</u> <u>DISCLAIMER</u> THIS IS AN UNCONTROLLED DOCUMENT ISSUED FOR INFORMATION					
				THIS DRAWING AND ITS CONTENTS ARE ELECTRONICALLY GENERATED, ARE CONFIDENTIAL AND MAY ONLY BE USED FOR THE PURPOSE FOR PRECEDENCE OVER SCALED. DO NOT SCALE REDUCED SIZE DRAWINGS.					
Α	ISSUED FOR APPROVAL	YK	16.09.22	WHICH THEY WERE INTENDED. VAN DER MEER (NSW) PTY LTD. WILL NOT ACCEPT RESPONSIBILITY FOR ANY CONSEQUENCES ARISING FROM THE WORKS OR FABRICATION.					
No.	REVISION DESCRIPTION	DRAWN	DATE	USE OF THE DRAWING FOR OTHER THAN ITS INTENDED PURPOSE OR IF IN DOUBT - ASK.					







REVISIONS:			SCALE BAR	
				0 1 2 3 4 ^{5m} 10m
				SCALE 1:100
				COPYRIGHT ③ THIS DRAWING IS COPYRIGHT AND THE PROPERTY OF VAN DER MEER WHERE THE DRAWING HAS BEEN ALTERED. AMENDED OR CHANGED
				(NSW) PTY LTD. IT MUST NOT BE RETAINED, COPIED OR USED WITHOUT EITHER MANUALLY OR ELECTRONICALLY BY ANY THIRD PARTY.
				THE AUTHORITY OF VAN DER MEER (NSW) PTY LTD. NOTE DISCLAIMER THIS IS AN UNCONTROLLED DOCUMENT ISSUED FOR INFORMATION
				THIS DRAWING AND ITS CONTENTS ARE ELECTRONICALLY GENERATED, ARE CONFIDENTIAL AND MAY ONLY BE USED FOR THE PURPOSE FOR PRECEDENCE OVER SCALED. DO NOT SCALE REDUCED SIZE DRAWINGS.
Α	ISSUED FOR APPROVAL	YK	16.09.22	WHICH THEY WERE INTENDED. VAN DER MEER (NSW) PTY LTD. WILL NOT VERIFY DIMENSIONS PRIOR TO COMMENCING ANY ON-SITE OR OFF-SITE ACCEPT RESPONSIBILITY FOR ANY CONSEQUENCES ARISING FROM THE WORKS OR FABRICATION.
No.	REVISION DESCRIPTION	DRAWN	DATE	USE OF THE DRAWING FOR OTHER THAN ITS INTENDED PURPOSE OR IF IN DOUBT - ASK.



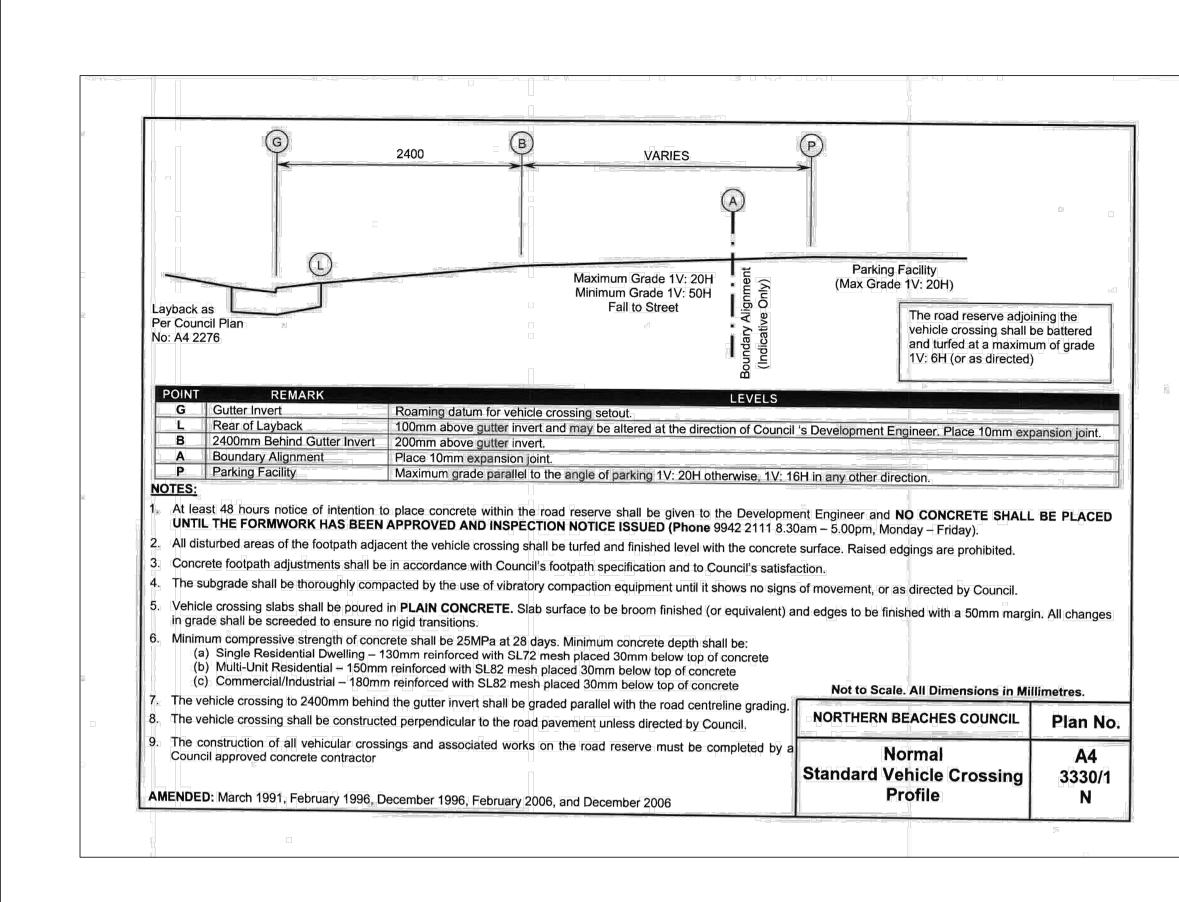
DRIVEWAY 1 RHS - LONGITUDINAL SECTION SCALE 1:100



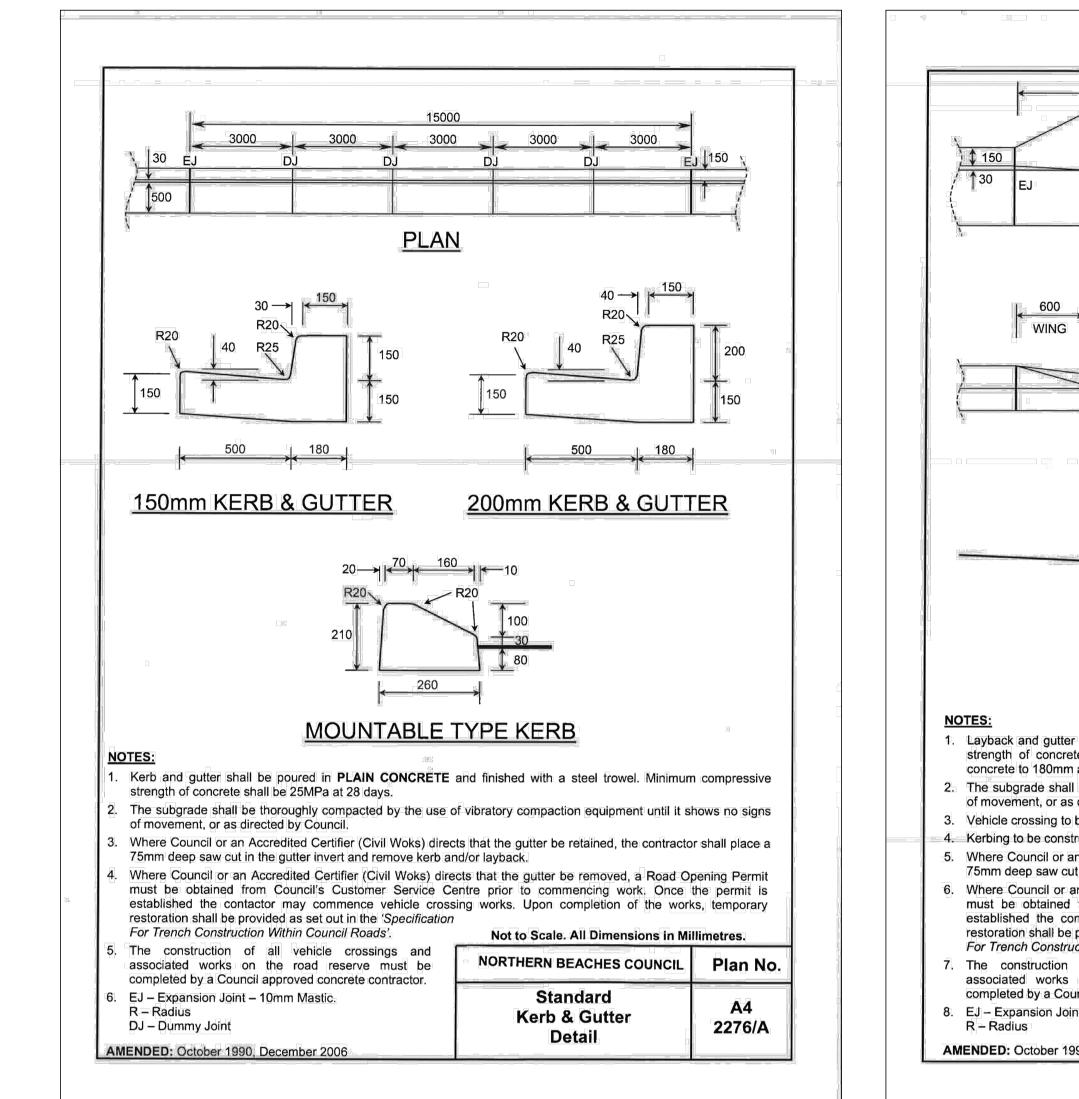
		WARNING							
	TH A S	HE LOCATIONS OF UN APPROXIMATE ONLY SHOULD BE PROVEN	ERGROUND SEF IDERGROUND SERVIC AND THEIR EXACT PO ON SITE. NO GUARAN TING SERVICES ARE S	ES ARE SITION TEE IS					
DEVELOPMENT	DRAWING STATUS APPROVAL ISSUE NOT TO BE USED FOR CONSTRUCTION								
W 2108	PROJECT LEADER	designer HB	SIGNATURE						
LONG SECTIONS	DRAFTSPERSON LO JOB NO. SY202-10	AS SHOWN	DATE FEB. 2022 DRAWING No. C311	SHEET SIZE A1 REVISION A					

) Vert (learance (2004)	
		Ŗ
≤ 0.0	% >	
01		_
-0.62	-0.62	
40.00 2.64 -0.62	42.33 2.60 -0.62	
40.00	42.33	

BAC) Vert (learance 20	04	
		9	
	~		
.00	% >		
-0.62	-0.62		
2.64 -0.62	2.60 -0.62		



REVIS	SIONS:	SCALE BAR					
				0 _{1 2 3 4} ^{5m} 10m			
				SCALE 1:100			
				COPYRIGHT © THIS DRAWING IS COPYRIGHT AND THE PROPERTY OF VAN DER MEER WHERE THE DRAWING HAS BEEN ALTERED, AMENDED OR CHANGED			
				(NSW) PTY LTD. IT MUST NOT BE RETAINED, COPIED OR USED WITHOUT EITHER MANUALLY OR ELECTRONICALLY BY ANY THIRD PARTY.			
				THE AUTHORITY OF VAN DER MEER (NSW) PTY LTD. <u>NOTE</u> <u>DISCLAIMER</u> THIS IS AN UNCONTROLLED DOCUMENT ISSUED FOR INFORMATION			
				THIS DRAWING AND ITS CONTENTS ARE ELECTRONICALLY GENERATED, ARE CONFIDENTIAL AND MAY ONLY BE USED FOR THE PURPOSE FOR PRECEDENCE OVER SCALED. DO NOT SCALE REDUCED SIZE DRAWINGS.			
A	ISSUED FOR APPROVAL	YK	16.09.22	WHICH THEY WERE INTENDED. VAN DER MEER (NSW) PTV LTD. WILL NOT ACCEPT RESPONSIBILITY FOR ANY CONSEQUENCES ARISING FROM THE WORKS OR FABRICATION.			
No.	REVISION DESCRIPTION	DRAWN	DATE	USE OF THE DRAWING FOR OTHER THAN ITS INTENDED PURPOSE OR IF IN DOUBT - ASK.			





REFORM PROJECTS 15/108 DUNNING AVENUE ROSEBERY NSW 2018

RCHITECT

ROB MILLS ARCHITECTURE 51 QUEEN STREET WOOLLAHRA NSW 2065 MIXED-USE D 1102 BARRENJOEY PALM BEACH, NSW

PROJECT TITLE

DRAWING TITLE

DRIVEWAY PA

				-100 - 1770			[**	
	OVERALL LENGTH OF C	SUTTER CRO	DSSING					
	500				`	5	ŗ	
¥.				- EJ	<u> </u>		D	
	500							
	PLA	N					20 20	
	3000 minimum or	as Directed		600	į		2	
		SSING		WING				
		A					Ċ	
						8		
	FRONT EL	EVATI	<u>ON</u>					
	R25 R2	20					2	
		30		ehicle Cros	sing to su	it		
150	150			levels su	арнеа			
	500	500	Ĩ			Ξ,	ŝ	
	 <> <		*					
1	TYPICAL CRC	ISS SE	CTION		475 1872			
te shall be	oured in PLAIN CONCRE 25MPa at 28 days. Ind e SL82 mesh with 30mm to	ustrial/comm						
· · · · · · · · · · · · · · · · · · ·	hly compacted by the use		compaction equipr	nent_until it	shows n	o signs	<84 	
tructed in ac	cted in accordance with lev cordance with Council Pla	n A4 2276/A	and specifications.					
it in the gutt	d Certifier (Civil Woks) dir er invert and remove kerb ed Certifier (Civil Woks) di	and/or layba	ck.				63	
from Cour intactor ma	ncil's Customer Service y commence vehicle cro s set out in the 'Specification'	Centre prior ssing works	to commencing v Upon completion	work. Once of the wo	e the per orks, tem	rmit is porary		
<i>iction Withir</i> of all v	<i>Council Roads'.</i> ehicle crossings and		Scale. All Dimens		r	n No.		
	pad reserve must be ed concrete contractor. Mastic		Standard		A	K	E.	
990, Decem	Π	G	utter Crossin Detail	g	227		2	
								
				W	AF	RNI	NG	6
			l l l l l l l l l l l l l l l l l l l	APPROXIMA SHOULD BE	TE ONLY / PROVEN	AND THEIR EX ON SITE. NO (KACT POS GUARANT	SITION TEE IS
			G	SIVEN THAT	ALL EXIST	ING SERVICE	ES ARE SI	HOWN.
)EVEI (OPMENT		DRAWING STATUS		ROV/	AL ISS	SUE	
′ ROAD			NOT	TO BE U		OR CONST		ION
/ 2108			PROJECT LEADER AW DRAFTSPERSON	DESIGNER HB SCALE		SIGNATURE		SHEET SIZE
AVEMI	ENT DETAILS		JOB No.		HOWN	FEB. 202 DRAWING No.	22	A1 REVISION
			SY202-10	05		C305		A