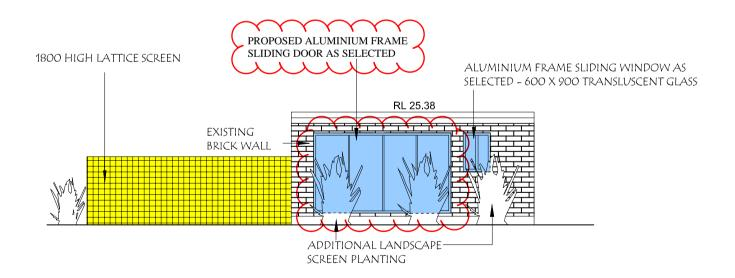


#### **SOUTH ELEVATION**

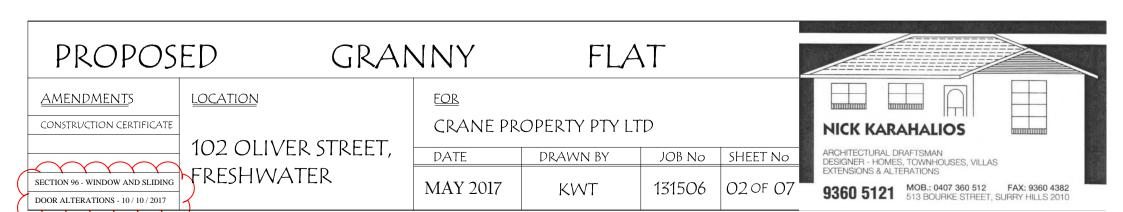
SCALE 1:100

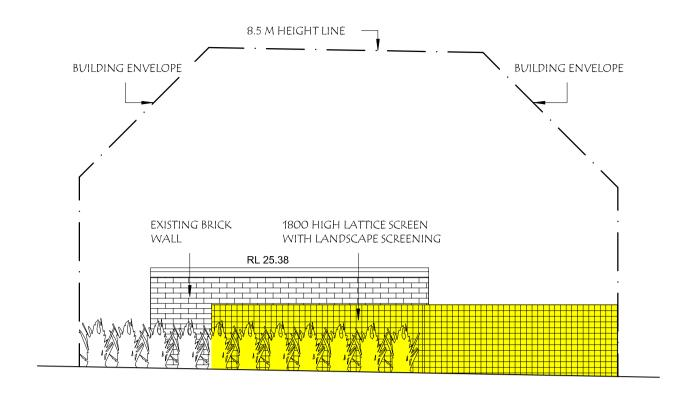


SCALE 1:100 @ A3

# NORTH ELEVATION

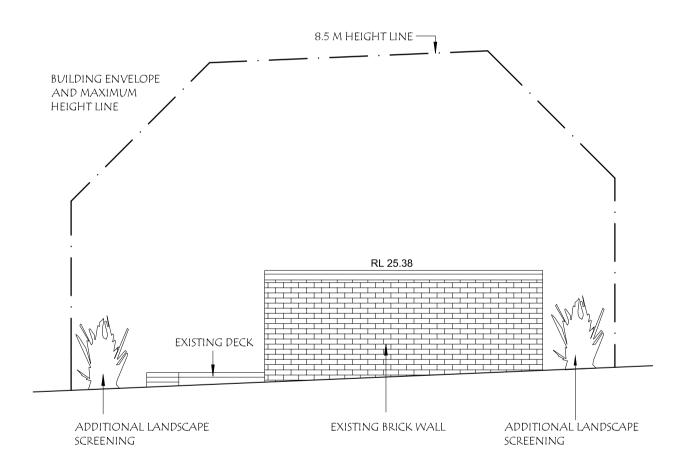
SCALE 1:100





## **EAST ELEVATION**

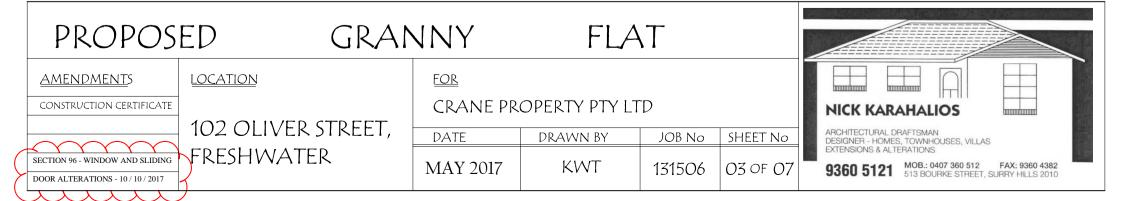
**SCALE 1:100** 

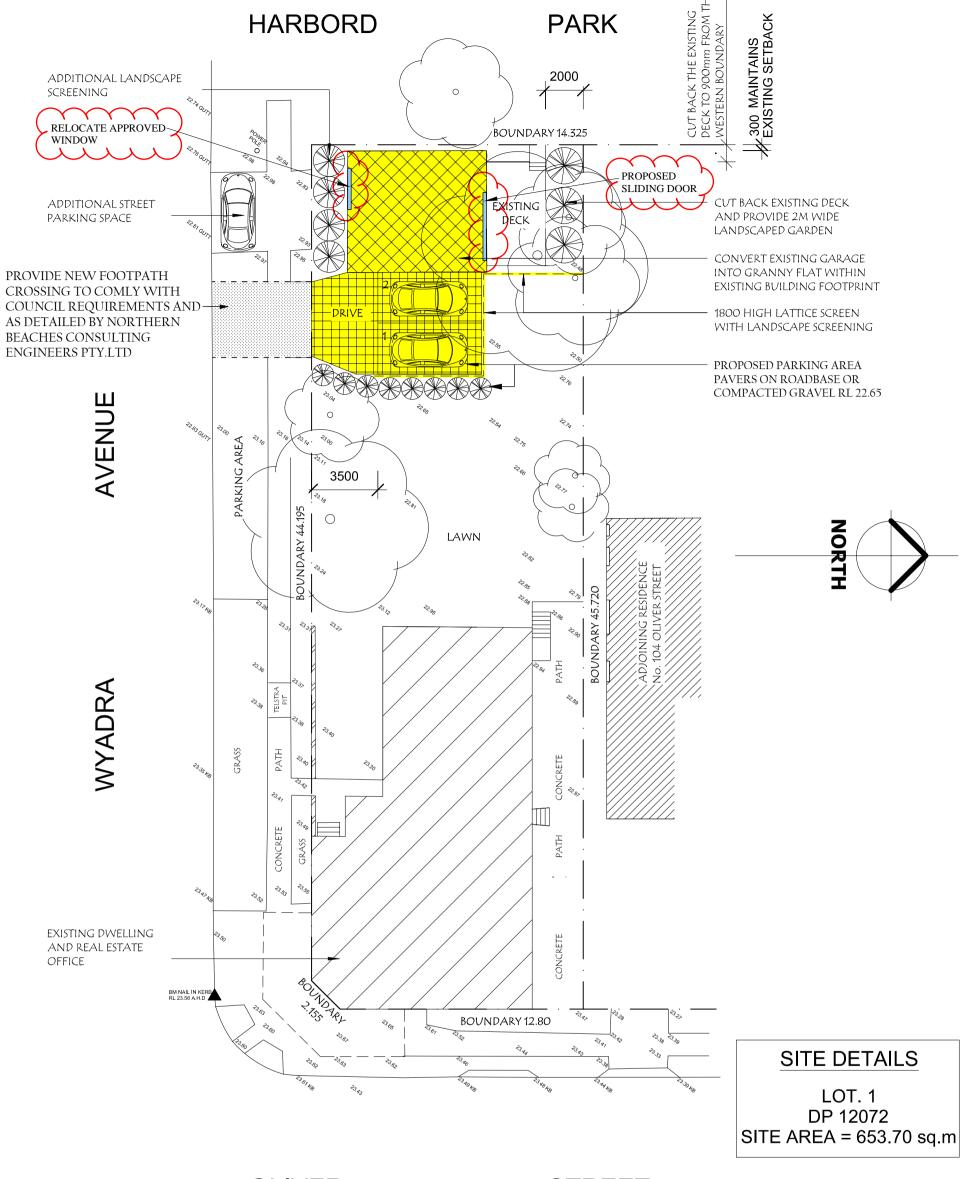


#### WEST ELEVATION

SCALE 1:100







**OLIVER STREET** 

### SITE PLAN AND SITE ANALYSIS PLAN

**SCALE 1:200** 

