

Signature

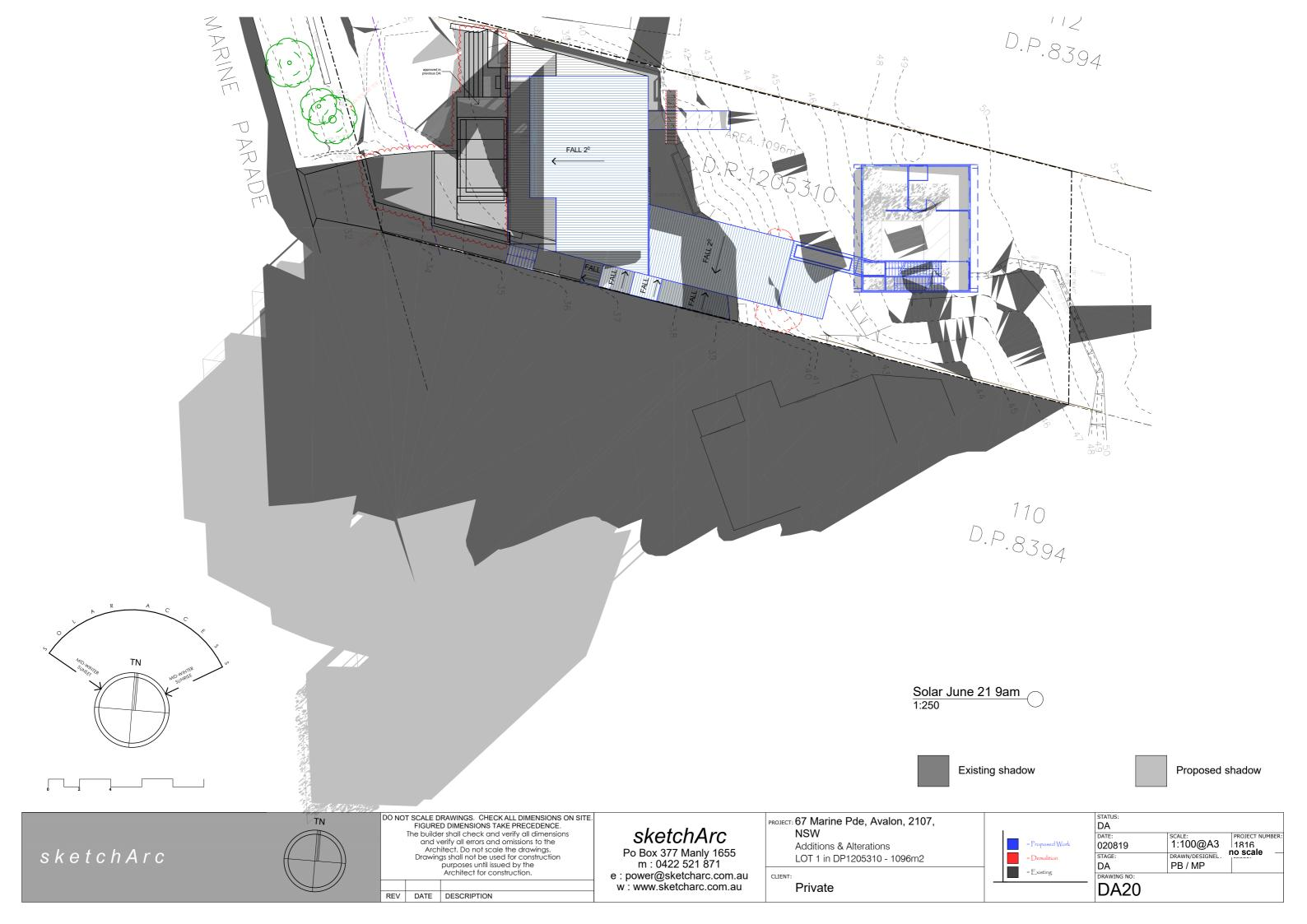
Date

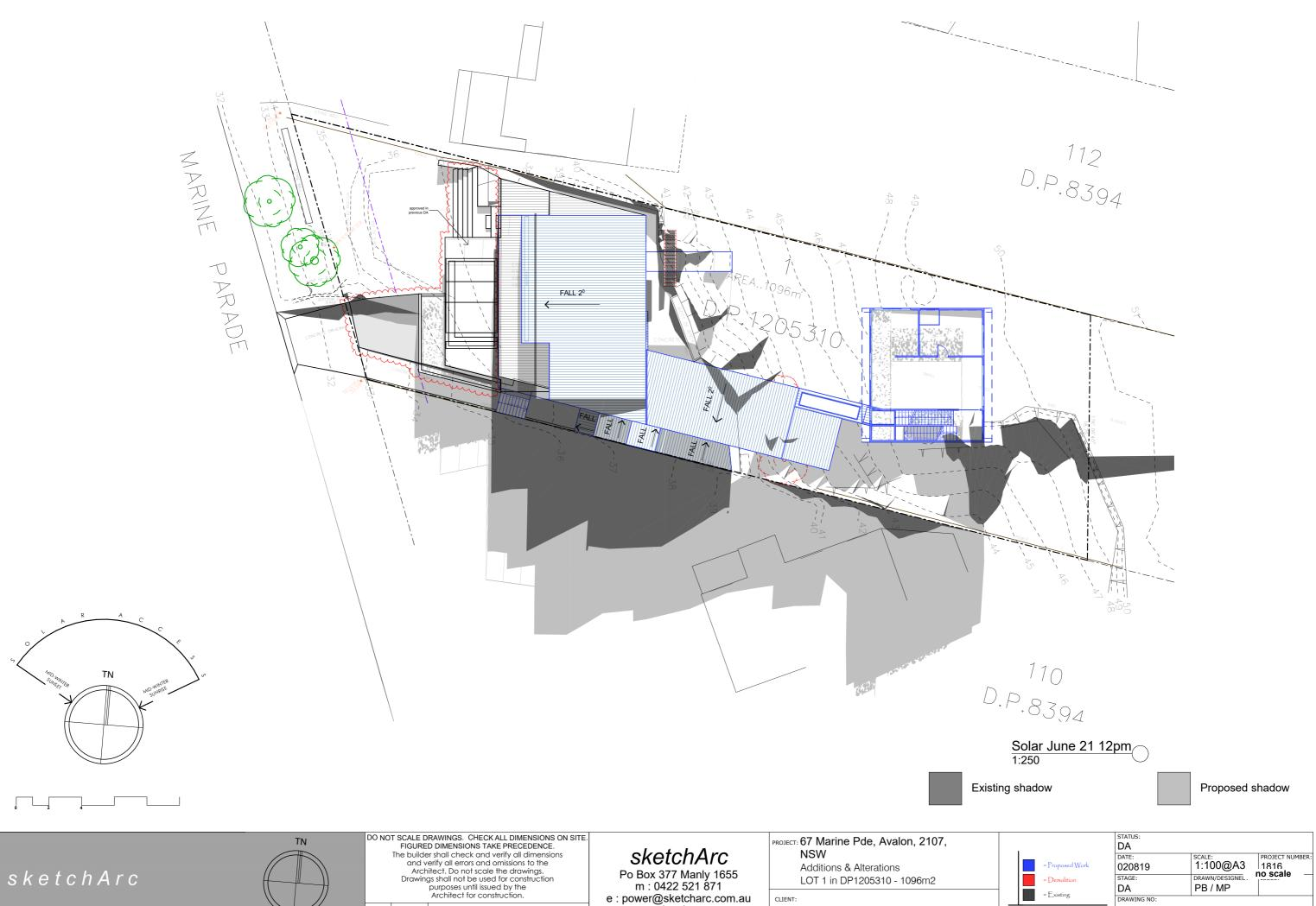
## **CERTIFICATION OF SHADOW DIAGRAMS**

MADE UNDER THE WARRINGAH LOCAL ENVIRONMENTAL PLAN 2000 OR 2001

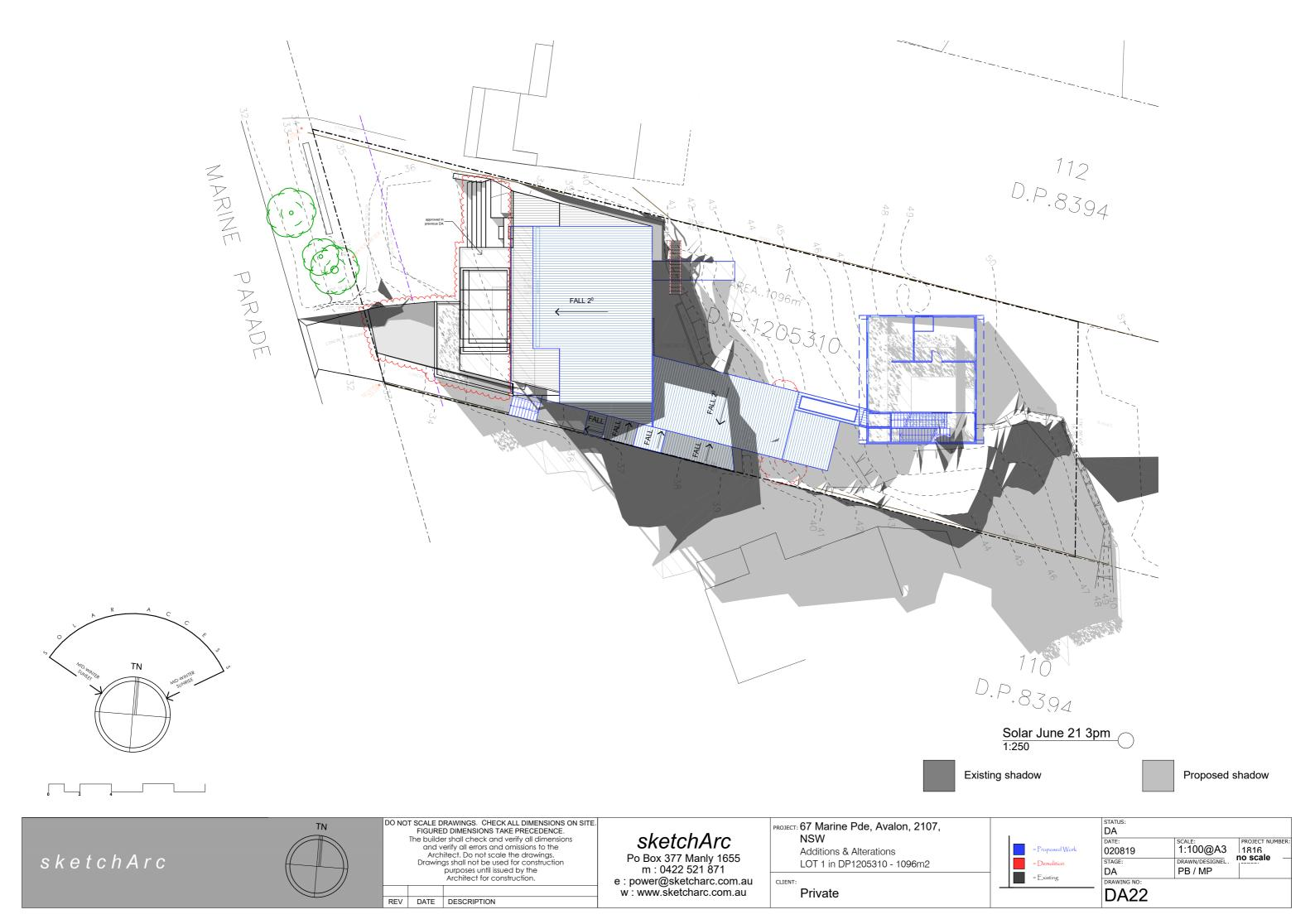
Contact Us				Office Use Only												
The General Manager, 725 Pittwater Road, Dee Why NSW 2099 or Customer Service Centre, Northern Beaches Council DX9118 Dee Why																
			118 Dee Why													
Email	council@warringah.nsw.gov.au															
<b>Fax</b> 9942 2606			-													
If you need he (02) 9942 2111	p lodging your applicatio or come in and talk to us	n call Customer: at the Civic Cent	Service on re, Dee Why.													
Part 1: Decla	ration															
1. DECLARA	TION															
I hereby certify	that the shadow diagram	ns submitted witl	n the proposa	l at												
Address																
For the erection of Description of development																
In accordar	ce with the survey (prepa	 red by a registere	ed survevor) w	hich is rea	uired to be	submit	ted witl	n the a	npolica	ntion						
• Drawn to tr	ue north															
	dow cast by the proposal the shadow cast by existin			the site an	d in the sur	roundir	ng area									
	<u> </u>	0 0														
Part 2: Certif	cation															
2. CERTIFIEI	?															
Title		Mr	Mrs	Ms	Othe	r										
Full family nar	ne (no initials) (or Company)															
Full given nam	es (no initials) (or A.C.N)															
Phone					Alternat	e										
Mobile					Fax											
Qualification Technician, Surveyo	i.e. Architect, Planner, Computer r)															
Part 3: Signa	ture															

9





Po Box 377 Manly 1655 m: 0422 521 871 e: power@sketcharc.com.au w: www.sketcharc.com.au STAGE:
DA
DRAWING NO:
DA21 Private REV DATE DESCRIPTION





Neighbour South Elevational - 9am existing



Neighbour South Elevational - 12pm existing



Neighbour South Elevational - 3pm existing



Neighbour South Elevational - 9am proposed



Neighbour South Elevational - 12pm proposed



Neighbour South Elevational - 3pm proposed

DO NOT SCALE DRAWINGS. CHECK ALL DIMENSIONS ON SITE. FIGURED DIMENSIONS TAKE PRECEDENCE. The builder shall check and verify all dimensions and verify all errors and omissions to the Architect. Do not scale the drawings.

Drawings shall not be used for construction purposes until issued by the Architect for construction.

REV DATE DESCRIPTION

sketchArc Po Box 377 Manly 1655 m: 0422 521 871 e: power@sketcharc.com.au w: www.sketcharc.com.au PROJECT: 67 Marine Pde, Avalon, 2107, NSW

Additions & Alterations LOT 1 in DP1205310 - 1096m2

Private

	STATUS:		
	DA		
	DATE:	SCALE:	PROJECT NUMBER:
	020819	no scale	1816
	STAGE:	DRAWN/DESIGNED:	ISSUE:
	DA	PB / MP	
	DRAWING NO:		
•	DA24		