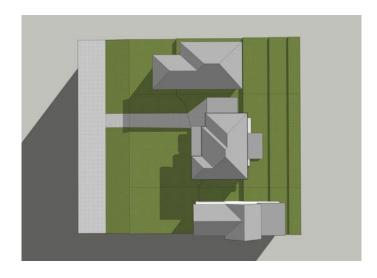
## NORTHERN BEACHES COUNCIL

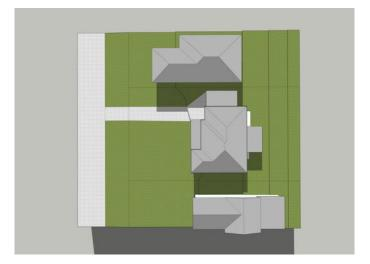
## CERTIFICATION OF SHADOW DIAGRAMS

MADE UNDER THE WARRINGAH LOCAL ENVIRONMENTAL PLAN 2000 OR 2001

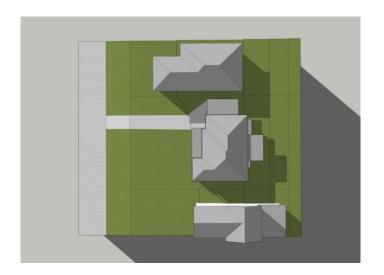
	Contact Us			e Use Only						•
The General Ma Customer Serv	anager, 725 Pittwater Road, ice Centre, Northern Beach	Dee Why NSW 2099 or es Council DX9118 Dee Why								
Email	council@warringah.nsw.g	ov.au								
ax	9942 2606									
f you need hel 02) 9942 2111	p lodging your application or come in and talk to us at	all Customer Service on the Civic Centre, Dee Why.		•		- 1	-		un .	
art 1: Decla	ration		*		•	•				
1. DECLARA	TION			•	· .					
I hereby certify	y that the shadow diagrams	submitted with the proposal								
		55 Tasmo	an Road	Av	alon	Beach	21	+		
Address								- 2		
		Alterations	+ addi	tions	+ .	the	exist	ins		
	an of	dwelling including a double garage								
For the erection of development of the Description of development of the Description of t		and in- an	,	immin	4					
		J. J.	30	-	)					
· Drawn to t	rue north	ed by a registered surveyor) w	which is required to b	e submitted	with the app	lication				
<ul><li>Drawn to t</li><li>Indicate sh</li><li>To indicate</li></ul>	rue north nadow.cast by the proposal e the shadow cast by existin	ed by a registered surveyor) wat 9am, noon, 3pm, 21 June g buildings and structures on				lication .				
<ul><li>Drawn to t</li><li>Indicate sh</li><li>To indicate</li></ul>	rue north nadow.cast by the proposal e the shadow cast by existin fication	at 9am, noon, 3pm, 21 June				lication .				
<ul> <li>Drawn to t</li> <li>Indicate sh</li> <li>To indicate</li> </ul> Part 2: Certified	rue north nadow.cast by the proposal e the shadow cast by existin fication	at 9am, noon, 3pm, 21 June	the site and in the s			lication .				
<ul> <li>Drawn to the Indicate ship of the Indicate</li></ul>	rue north nadow.cast by the proposal e the shadow cast by existin fication	at 9am, noon, 3pm, 21 June g buildings and structures on	the site and in the s	urrounding a		lication .				
<ul> <li>Drawn to t</li> <li>Indicate sh</li> <li>To indicate</li> </ul> Part 2: Certified 2. CERTIFIED Title Full family na	rue north nadow cast by the proposal the the shadow cast by existin diffication	at 9am, noon, 3pm, 21 June g buildings and structures on	the site and in the s	urrounding a		lication .				
<ul> <li>Drawn to the Indicate should be a control of the Indicate</li></ul>	rue north nadow cast by the proposal e the shadow cast by existin ification  ER	on t 9am, noon, 3pm, 21 June g buildings and structures on Mrs Mrs Mrs	the site and in the s	urrounding a		lication .				
<ul> <li>Drawn to t</li> <li>Indicate sh</li> <li>To indicate</li> </ul> Part 2: Certif 2. CERTIFIE Title Full family no Full given na	rue north nadow cast by the proposal e the shadow cast by existin ification  ER	O Mr O Mrs  Hudson  Packet	Ms Ot	urrounding a		lication				
<ul> <li>Drawn to the Indicate ship of the Indicate</li></ul>	rue north nadow cast by the proposal e the shadow cast by existin effication  ER  ame (no initials) (or Company)  mes (no initials) (or A.C.N)	on t 9am, noon, 3pm, 21 June g buildings and structures on Mrs Mrs Mrs	Ms Ot  Alter	urrounding a		lication				
<ul> <li>Drawn to the Indicate should be a control of the Indicate</li></ul>	rue north nadow cast by the proposal e the shadow cast by existin effication  ER  ame (no initials) (or Company)  mes (no initials) (orA.C.N)	O Mr O Mrs  Tandson  Panel	Ms Ot  Alter	urrounding a		lication				
Drawn to the Indicate should be Indicated should be Indicated and Indic	rue north nadow cast by the proposal e the shadow cast by existin effication  ER  ame (no initials) (or Company)  mes (no initials) (orA.C.N)	O Mr O Mrs  Tandson  Panel	Ms Ot  Alter	urrounding a		lication				
Drawn to the Indicate shall be a To indicate shall be a To indicate shall be a To indicate and a To indicate shall be	rue north nadow cast by the proposal e the shadow cast by existin effication  ER  ame (no initials) (or Company)  mes (no initials) (orAC.N)	O Mr O Mrs  Tandson  Panel	Ms Ot  Alter	urrounding a		lication				



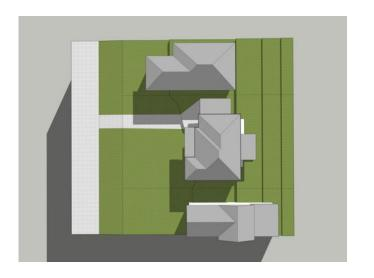
9:00AM 21st JUNE - EXISTING DWELLING



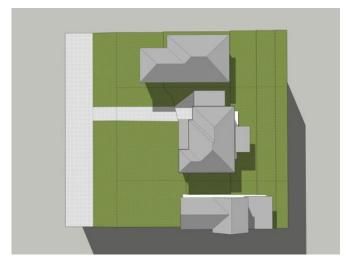
12:00PM 21st JUNE - EXISTING DWELLING



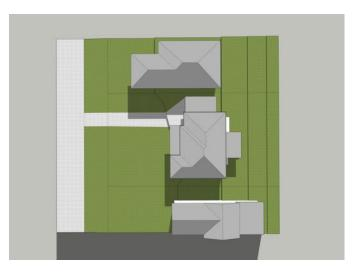
3:00PM 21st JUNE - EXISTING DWELLING



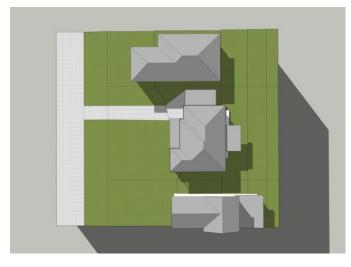
10:00AM 21st JUNE - EXISTING DWELLING



1:00PM 21st JUNE - EXISTING DWELLING



11:00AM 21st JUNE - EXISTING DWELLING



2:00PM 21st JUNE - EXISTING DWELLING

90

n/a

JOB#

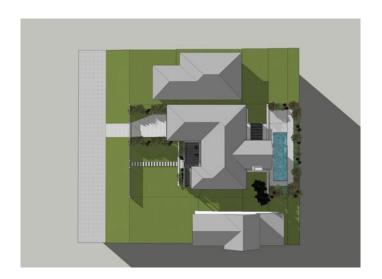
SCALE



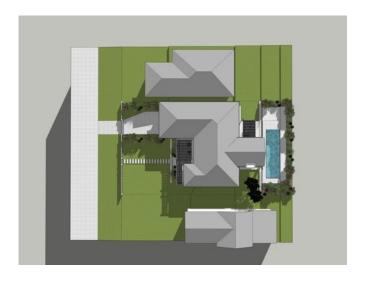
9:00AM 21st JUNE - PROPOSED DWELLING



12:00PM 21st JUNE - PROPOSED DWELLING



3:00PM 21st JUNE - PROPOSED DWELLING



10:00AM 21st JUNE - PROPOSED DWELLING



1:00PM 21st JUNE - PROPOSED DWELLING



11:00AM 21st JUNE - PROPOSED DWELLING



2:00PM 21st JUNE - PROPOSED DWELLING

55 Tasman Road Avalon Beach NSW 2107

SHADOW DIAGRAMS - 21ST JUNE

PROPOSED DWELLING