

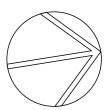
SITE / ROOF / SEDIMENT EROSION / WASTE MANAGEMENT / STORMWATER CONCEPT PLAN 1:200

REV. DATE COMMENTS DRWN NOTES CLIENT LEGEND his drawing is the copyright of Action Plans and not be altered, reproduced or transmitted in any form or by any ACTION PLANS А 30/08/19 DEVELOPMENT APPLICATION JN James & Erica Hier EXISTING **DA02** means in part or in whole with the written permission of Action Plans. PROPOSED Do not scale measure from drawings. Figured dimension are to be used only. The Builder/Contractor shall check and verify all levels and - - DEMOLISHED m: 0426 957 518 PROJECT ADDRESS DATE e:operations@actionplans.com.au dimensions on site prior to commencement of any work 7 Ainslee Place Seaforth w: www.actionplans.com.au creation of shop drawings, or fabrication of components. All errors and omissions are to be verified by the NSW 2092 Builder/Contractor and referred to the designer prior to the mencement of works.

DRAWING NO.

DRAWING NAME

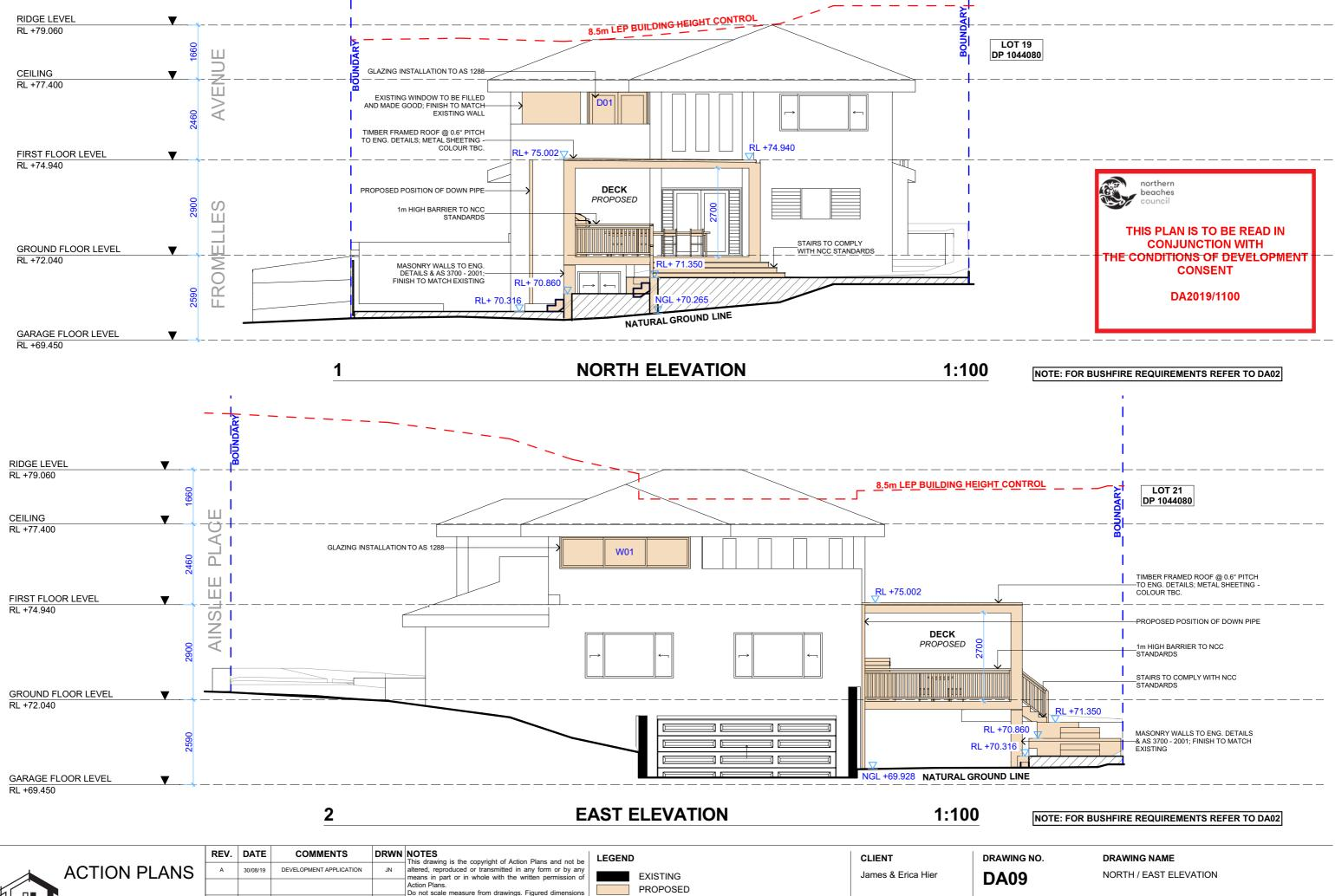
SITE / ROOF / SEDIMENT EROSION / WASTE MANAGEMENT / STORMWATER CONCEPT PLAN



09 September 2019

SCALE

1:200 @A3



– – DEMOLISHED

are to be used only. The Builder/Contractor shall check and verify all levels and

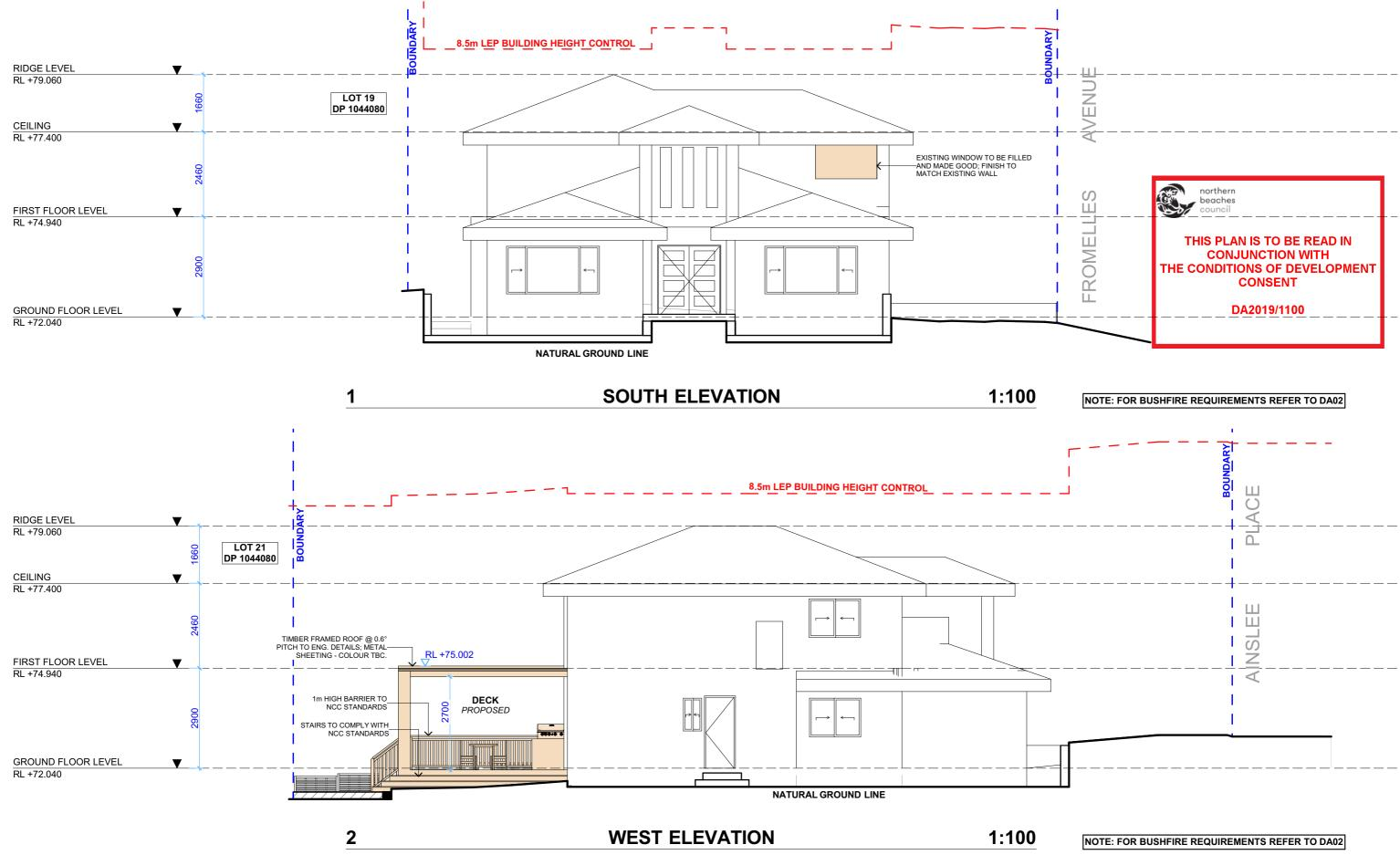
dimensions on site prior to commencement of any work, creation of shop drawings, or fabrication of components. All errors and omissions are to be verified by the Builder/Contractor and referred to the designer prior to the

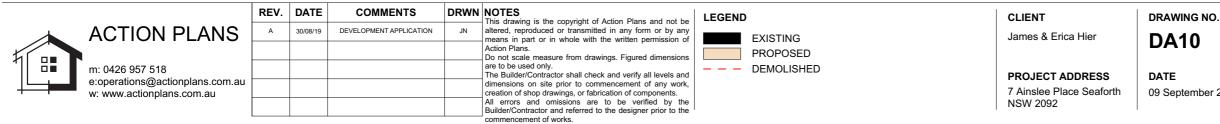
mmencement of works.

m: 0426 957 518 e:operations@actionplans.com.au w: www.actionplans.com.au

PROJECT ADDRESS 7 Ainslee Place Seaforth NSW 2092

DATE





AVENUE		
FROMELLES	THIS PLAN IS TO BE READ IN CONJUNCTION WITH THE CONDITIONS OF DEVELOPMENT CONSENT DA2019/1100	

DRAWING NAME

SOUTH / WEST ELEVATION