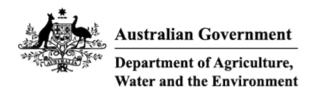


PMST REPORTS FOR THE NORTHERN BEACHES FLYING-FOX CMP DRAFT R1 July 2022 NORTHERN BEACHES COUNCIL



EPBC Act Protected Matters Report

This report provides general guidance on matters of national environmental significance and other matters protected by the EPBC Act in the area you have selected. Please see the caveat for interpretation of information provided here.

Report created: 21-Jun-2022

Summary Details Matters of NES Other Matters Protected by the EPBC Act Extra Information Caveat Acknowledgements

Summary

Matters of National Environment Significance

This part of the report summarises the matters of national environmental significance that may occur in, or may relate to, the area you nominated. Further information is available in the detail part of the report, which can be accessed by scrolling or following the links below. If you are proposing to undertake an activity that may have a significant impact on one or more matters of national environmental significance then you should consider the Administrative Guidelines on Significance.

World Heritage Properties:	None
National Heritage Places:	None
Wetlands of International Importance (Ramsar	None
Great Barrier Reef Marine Park:	None
Commonwealth Marine Area:	None
Listed Threatened Ecological Communities:	7
Listed Threatened Species:	88
Listed Migratory Species:	61

Other Matters Protected by the EPBC Act

This part of the report summarises other matters protected under the Act that may relate to the area you nominated. Approval may be required for a proposed activity that significantly affects the environment on Commonwealth land, when the action is outside the Commonwealth land, or the environment anywhere when the action is taken on Commonwealth land. Approval may also be required for the Commonwealth or Commonwealth agencies proposing to take an action that is likely to have a significant impact on the

The EPBC Act protects the environment on Commonwealth land, the environment from the actions taken on Commonwealth land, and the environment from actions taken by Commonwealth agencies. As heritage values of a place are part of the 'environment', these aspects of the EPBC Act protect the Commonwealth Heritage values of a Commonwealth Heritage place. Information on the new heritage laws can be found at http://www.environment.gov.au/heritage

A <u>permit</u> may be required for activities in or on a Commonwealth area that may affect a member of a listed threatened species or ecological community, a member of a listed migratory species, whales and other cetaceans, or a member of a listed marine species.

Commonwealth Lands:	5
Commonwealth Heritage Places:	None
Listed Marine Species:	78
Whales and Other Cetaceans:	14
Critical Habitats:	None
Commonwealth Reserves Terrestrial:	None
Australian Marine Parks:	None
Habitat Critical to the Survival of Marine Turtles:	None

This part of the report provides information that may also be relevant to the area you have

State and Territory Reserves:	None
Regional Forest Agreements:	None
Nationally Important Wetlands:	None
EPBC Act Referrals:	5
Key Ecological Features (Marine):	None
Biologically Important Areas:	4
Bioregional Assessments:	1
Geological and Bioregional Assessments:	None

Details

Matters of National Environmental Significance

Listed Threatened Ecological Communities

[Resource Information]

For threatened ecological communities where the distribution is well known, maps are derived from recovery plans, State vegetation maps, remote sensing imagery and other sources. Where threatened ecological community distributions are less well known, existing vegetation maps and point location data are used to produce indicative distribution maps.

Status of Vulnerable, Disallowed and Ineligible are not MNES under the EPBC Act.

Community Name	Threatened Category	Presence Text	Buffer Status
Coastal Swamp Oak (Casuarina glauca) Forest of New South Wales and South East Queensland ecological community	Endangered	Community likely to occur within area	In feature area
Coastal Swamp Sclerophyll Forest of New South Wales and South East Queensland	Endangered	Community likely to occur within area	In feature area
Coastal Upland Swamps in the Sydney Basin Bioregion	Endangered	Community may occu within area	Irln feature area
Eastern Suburbs Banksia Scrub of the Sydney Region	Critically Endangered	Community may occu within area	Irln feature area
Posidonia australis seagrass meadows of the Manning-Hawkesbury ecoregion	Endangered	Community likely to occur within area	In feature area
River-flat eucalypt forest on coastal floodplains of southern New South Wales and eastern Victoria	Critically Endangered	Community likely to occur within area	In feature area
Subtropical and Temperate Coastal Saltmarsh	Vulnerable	Community likely to occur within area	In feature area

Listed Threatened Species			[Resource Information]
Status of Conservation Depend Number is the current name ID.	ent and Extinct are not MNES und	er the EPBC Act.	
Scientific Name	Threatened Category	Presence Text	Buffer Status
BIRD			

Anthochaera phrygia

Regent Honeyeater [82338]

Critically Endangered Spe

Species or species In feature area habitat likely to occur within area

Scientific Name	Threatened Category	Presence Text	Buffer Status
<u>Botaurus poiciloptilus</u> Australasian Bittern [1001]	Endangered	Species or species habitat likely to occur within area	In feature area
<u>Calidris canutus</u> Red Knot, Knot [855]	Endangered	Species or species habitat likely to occur within area	In feature area
<u>Calidris ferruginea</u> Curlew Sandpiper [856]	Critically Endangered	Species or species habitat likely to occur within area	In feature area
<u>Callocephalon fimbriatum</u> Gang-gang Cockatoo [768]	Endangered	Species or species habitat likely to occur within area	In feature area
Charadrius leschenaultii Greater Sand Plover, Large Sand Plover [877]	Vulnerable	Species or species habitat may occur within area	In feature area
Dasyornis brachypterus Eastern Bristlebird [533]	Endangered	Species or species habitat may occur within area	In feature area
Diomedea antipodensis Antipodean Albatross [64458]	Vulnerable	Foraging, feeding or related behaviour likely to occur within area	In feature area
Diomedea antipodensis gibsoni Gibson's Albatross [82270]	Vulnerable	Foraging, feeding or related behaviour likely to occur within area	In feature area
Diomedea epomophora Southern Royal Albatross [89221]	Vulnerable	Foraging, feeding or related behaviour	In feature area

likely to occur within area

Diomedea exulans Wandering Albatross [89223]

Vulnerable

Foraging, feeding or In feature area related behaviour likely to occur within area

Scientific Name	Threatened Category	Presence Text	Buffer Status
<u>Diomedea sanfordi</u> Northern Royal Albatross [64456]	Endangered	Species or species	In feature area
		habitat may occur within area	
Falco hypoleucos		.	
Grey Falcon [929]	Vulnerable	Species or species habitat may occur within area	In feature area
Fregetta grallaria grallaria			
White-bellied Storm-Petrel (Tasman Sea), White-bellied Storm-Petrel (Australasian) [64438]	Vulnerable	Species or species habitat likely to occur within area	In feature area
Grantiella picta			
Painted Honeyeater [470]	Vulnerable	Species or species habitat likely to occur within area	In feature area
Hirundapus caudacutus			
White-throated Needletail [682]	Vulnerable	Species or species habitat known to occur within area	In feature area
Limosa lapponica baueri			
Nunivak Bar-tailed Godwit, Western Alaskan Bar-tailed Godwit [86380]	Vulnerable	Species or species habitat likely to occur within area	In feature area
Macronectes giganteus			
Southern Giant-Petrel, Southern Giant Petrel [1060]	Endangered	Species or species habitat may occur within area	In feature area
Macronectes halli			
Northern Giant Petrel [1061]	Vulnerable	Foraging, feeding or related behaviour likely to occur within area	In feature area
Numenius madagascariensis			
Eastern Curlew, Far Eastern Curlew [847]	Critically Endangered	Species or species habitat known to occur within area	In feature area

Pachyptila turtur subantarctica Fairy Prion (southern) [64445]

Vulnerable

Species or species In feature area habitat known to occur within area

Phoebetria fusca Sooty Albatross [1075]

Vulnerable

Species or species In buffer area only habitat may occur within area

Scientific Name	Threatened Category	Presence Text	Buffer Status
Pterodroma leucoptera leucoptera Gould's Petrel, Australian Gould's Petrel [26033]	Endangered	Species or species habitat may occur within area	In feature area
Pterodroma neglecta neglecta Kermadec Petrel (western) [64450]	Vulnerable	Foraging, feeding or related behaviour may occur within area	
Pycnoptilus floccosus Pilotbird [525]	Vulnerable	Species or species habitat may occur within area	In feature area
Rostratula australis Australian Painted Snipe [77037]	Endangered	Species or species habitat likely to occur within area	In feature area
<u>Sternula nereis nereis</u> Australian Fairy Tern [82950]	Vulnerable	Foraging, feeding or related behaviour likely to occur within area	In feature area
<u>Thalassarche bulleri</u> Buller's Albatross, Pacific Albatross [64460]	Vulnerable	Species or species habitat may occur within area	In feature area
<u>Thalassarche bulleri platei</u> Northern Buller's Albatross, Pacific Albatross [82273]	Vulnerable	Species or species habitat may occur within area	In feature area
<u>Thalassarche carteri</u> Indian Yellow-nosed Albatross [64464]	Vulnerable	Species or species habitat likely to occur within area	In feature area
<u>Thalassarche cauta</u> Shy Albatross [89224]	Endangered	Foraging, feeding or related behaviour	In feature area

likely to occur within area

Thalassarche eremita Chatham Albatross [64457]

Endangered

Foraging, feeding or In feature area related behaviour likely to occur within area

Scientific Name	Threatened Category	Presence Text	Buffer Status
<u>Thalassarche impavida</u> Campbell Albatross, Campbell Black- browed Albatross [64459]	Vulnerable	Species or species habitat may occur within area	In feature area
Thalassarche melanophris Black-browed Albatross [66472]	Vulnerable	Foraging, feeding or related behaviour likely to occur within area	In feature area
<u>Thalassarche salvini</u> Salvin's Albatross [64463]	Vulnerable	Foraging, feeding or related behaviour likely to occur within area	In feature area
<u>Thalassarche steadi</u> White-capped Albatross [64462]	Vulnerable	Foraging, feeding or related behaviour known to occur within area	In feature area
FISH			
Epinephelus daemelii Black Rockcod, Black Cod, Saddled Rockcod [68449]	Vulnerable	Species or species habitat likely to occur within area	In feature area
<u>Hippocampus whitei</u> White's Seahorse, Crowned Seahorse, Sydney Seahorse [66240]	Endangered	Species or species habitat likely to occur within area	In feature area
Macquaria australasica Macquarie Perch [66632]	Endangered	Species or species habitat may occur within area	In feature area
Prototroctes maraena Australian Grayling [26179]	Vulnerable	Species or species habitat likely to occur within area	In feature area

Seriolella brama

Blue Warehou [69374]

Conservation Dependent

Species or species In feature area habitat known to occur within area

Thunnus maccoyii

Southern Bluefin Tuna [69402]

Conservation Dependent

Species or species In feature area habitat likely to occur within area

FROG

Scientific Name	Threatened Category	Presence Text	Buffer Status
Heleioporus australiacus	Thicklened Odlegoly		Dunci Olalus
Giant Burrowing Frog [1973]	Vulnerable	Species or species habitat likely to occur within area	In feature area
<u>Litoria aurea</u> Green and Golden Bell Frog [1870]	Vulnerable	Species or species habitat likely to occur within area	In feature area
Mixophyes balbus Stuttering Frog, Southern Barred Frog (in Victoria) [1942]	Vulnerable	Species or species habitat may occur within area	In feature area
MAMMAL			
Balaenoptera musculus Blue Whale [36]	Endangered	Species or species habitat may occur within area	In feature area
<u>Chalinolobus dwyeri</u> Large-eared Pied Bat, Large Pied Bat [183]	Vulnerable	Species or species habitat likely to occur within area	In feature area
Dasyurus maculatus maculatus (SE main Spot-tailed Quoll, Spotted-tail Quoll, Tiger Quoll (southeastern mainland population) [75184]	nland population) Endangered	Species or species habitat known to occur within area	In feature area
Eubalaena australis Southern Right Whale [40]	Endangered	Species or species habitat likely to occur within area	In feature area
Isoodon obesulus obesulus Southern Brown Bandicoot (eastern), Southern Brown Bandicoot (south- eastern) [68050]	Endangered	Species or species habitat likely to occur within area	In feature area
Petauroides volans Greater Glider [254]	Vulnerable	Species or species habitat likely to occur within area	In feature area

Petaurus australis australis

Yellow-bellied Glider (south-eastern) [87600] Vulnerable

Species or species In feature area habitat likely to occur within area

Petrogale penicillata

Brush-tailed Rock-wallaby [225]

Vulnerable

Species or species In feature area habitat likely to occur within area

Scientific Name	Threatened Category	Presence Text	Buffer Status
Phascolarctos cinereus (combined popula	ations of Qld, NSW and th	<u>e ACT)</u>	
Koala (combined populations of Queensland, New South Wales and the Australian Capital Territory) [85104]	Endangered	Species or species habitat known to occur within area	In feature area
Potorous tridactylus tridactylus Long-nosed Potoroo (northern) [66645]	Vulnerable	Species or species habitat likely to occur within area	In feature area
Pseudomys novaehollandiae New Holland Mouse, Pookila [96]	Vulnerable	Species or species habitat likely to occur within area	In feature area
Pteropus poliocephalus Grey-headed Flying-fox [186]	Vulnerable	Roosting known to occur within area	In feature area
OTHER			
Dendronephthya australis Cauliflower Soft Coral [90325]	Endangered	Species or species habitat may occur within area	In feature area
PLANT			
Acacia bynoeana Bynoe's Wattle, Tiny Wattle [8575]	Vulnerable	Species or species habitat may occur within area	In feature area
Acacia terminalis subsp. terminalis MS Sunshine Wattle (Sydney region) [88882]	Endangered	Species or species habitat may occur within area	In feature area
<u>Asterolasia elegans</u> [56780]	Endangered	Species or species habitat known to occur within area	In feature area
Caladenia tessellata Thick-lipped Spider-orchid, Daddy Long- legs [2119]	Vulnerable	Species or species habitat likely to occur	In feature area

within area

Cryptostylis hunteriana Leafless Tongue-orchid [19533]

Vulnerable

Species or species habitat likely to occur within area In feature area

Eucalyptus camfieldii Camfield's Stringybark [15460]

Vulnerable

Species or species In feature area habitat likely to occur within area

Scientific Name	Threatened Category	Presence Text	Buffer Status
Genoplesium baueri Yellow Gnat-orchid, Bauer's Midge Orchid, Brittle Midge Orchid [7528]	Endangered	Species or species habitat likely to occur within area	In feature area
Lasiopetalum joyceae [20311]	Vulnerable	Species or species habitat may occur within area	In feature area
<u>Melaleuca biconvexa</u> Biconvex Paperbark [5583]	Vulnerable	Species or species habitat may occur within area	In feature area
<u>Melaleuca deanei</u> Deane's Melaleuca [5818]	Vulnerable	Species or species habitat may occur within area	In feature area
<u>Persoonia hirsuta</u> Hairy Geebung, Hairy Persoonia [19006]	Endangered	Species or species habitat likely to occur within area	In feature area
<u>Pimelea curviflora var. curviflora</u> [4182]	Vulnerable	Species or species habitat may occur within area	In feature area
<u>Prostanthera densa</u> Villous Mintbush [12233]	Vulnerable	Species or species habitat may occur within area	In feature area
<u>Rhizanthella slateri</u> Eastern Underground Orchid [11768]	Endangered	Species or species habitat may occur within area	In buffer area only
<u>Rhodamnia rubescens</u> Scrub Turpentine, Brown Malletwood [15763]	Critically Endangered	Species or species habitat known to occur within area	In feature area

Rhodomyrtus psidioides Native Guava [19162]

Critically Endangered

Species or species In feature area habitat likely to occur within area

Syzygium paniculatum

Magenta Lilly Pilly, Magenta Cherry, Vulnerable Daguba, Scrub Cherry, Creek Lilly Pilly, Brush Cherry [20307] Species or species In feature area habitat known to occur within area

Scientific Name	Threatened Category	Presence Text	Buffer Status
Thesium australe			
Austral Toadflax, Toadflax [15202]	Vulnerable	Species or species habitat may occur within area	In feature area
REPTILE			
Caretta caretta			
Loggerhead Turtle [1763]	Endangered	Species or species habitat known to occur within area	In feature area
<u>Chelonia mydas</u>			
Green Turtle [1765]	Vulnerable	Foraging, feeding or related behaviour known to occur within area	
Dermochelys coriacea			
Leatherback Turtle, Leathery Turtle, Luth [1768]	Endangered	Foraging, feeding or related behaviour known to occur within area	In feature area
Eretmochelys imbricata			
Hawksbill Turtle [1766]	Vulnerable	Species or species habitat known to occur within area	In feature area
Hoplocephalus bungaroides			
Broad-headed Snake [1182]	Vulnerable	Species or species habitat may occur within area	In feature area
Natator depressus			
Flatback Turtle [59257]	Vulnerable	Foraging, feeding or related behaviour known to occur within area	In feature area
SHARK			
Carcharias taurus (east coast population)			
Grey Nurse Shark (east coast population) [68751]	Critically Endangered	Species or species habitat likely to occur within area	In feature area

Carcharodon carcharias

White Shark, Great White Shark [64470] Vulnerable

Species or species In feature area habitat known to occur within area

Galeorhinus galeus

School Shark, Eastern School Shark, Snapper Shark, Tope, Soupfin Shark [68453]

Conservation Dependent

Species or species I habitat may occur within area

In buffer area only

Scientific Name	Threatened Category	Presence Text	Buffer Status
Rhincodon typus Whale Shark [66680]	Vulnerable	Species or species	In feature area
	vuillerable	habitat may occur within area	in leature area
<u>Sphyrna lewini</u>			
Scalloped Hammerhead [85267]	Conservation Dependent	Species or species habitat likely to occur within area	In feature area
SNAIL			
<u>Meridolum maryae</u> Maroubra Woodland Snail, Maroubra Land Snail [89884]	Endangered	Species or species habitat known to occur within area	In feature area
Listed Migratory Species		[<u>Re</u>	source Information]
Scientific Name	Threatened Category	Presence Text	Buffer Status
Migratory Marine Birds			
Anous stolidus			
Common Noddy [825]		Species or species habitat likely to occur within area	
Apus pacificus			
Fork-tailed Swift [678]		Species or species habitat likely to occur within area	In feature area
Ardenna carneipes			
Flesh-footed Shearwater, Fleshy-footed Shearwater [82404]		Foraging, feeding or related behaviour likely to occur within area	In feature area
Ardenna grisea			
Sooty Shearwater [82651]		Species or species habitat likely to occur within area	In feature area
Calonectris leucomelas			
Streaked Shearwater [1077]		Species or species habitat known to	In feature area

occur within area

Diomedea antipodensis Antipodean Albatross [64458]

Vulnerable

Foraging, feeding or In feature area related behaviour likely to occur within area

Diomedea epomophora Southern Royal Albatross [89221]

Vulnerable

Foraging, feeding or In feature area related behaviour likely to occur within area

Scientific Name	Threatened Category	Presence Text	Buffer Status
Diomedea exulans Wandering Albatross [89223]	Vulnerable	Foraging, feeding or related behaviour likely to occur within area	In feature area
Diomedea sanfordi Northern Royal Albatross [64456]	Endangered	Species or species habitat may occur within area	In feature area
Fregata ariel Lesser Frigatebird, Least Frigatebird [1012]		Species or species habitat likely to occur within area	In feature area
Fregata minor Great Frigatebird, Greater Frigatebird [1013]		Species or species habitat may occur within area	In feature area
Macronectes giganteus Southern Giant-Petrel, Southern Giant Petrel [1060]	Endangered	Species or species habitat may occur within area	In feature area
Macronectes halli Northern Giant Petrel [1061]	Vulnerable	Foraging, feeding or related behaviour likely to occur within area	In feature area
Phaethon lepturus White-tailed Tropicbird [1014]		Species or species habitat may occur within area	In feature area
Phoebetria fusca Sooty Albatross [1075]	Vulnerable	Species or species habitat may occur within area	In buffer area only
<u>Sternula albifrons</u> Little Tern [82849]		Species or species habitat may occur	In feature area

habitat may occur within area

Thalassarche bulleri

Buller's Albatross, Pacific Albatross [64460]

Vulnerable

Species or species In feature area habitat may occur within area

Thalassarche carteri

Indian Yellow-nosed Albatross [64464] Vulnerable

Species or species In feature area habitat likely to occur within area

Scientific Name	Threatened Category	Presence Text	Buffer Status
<u>Thalassarche cauta</u> Shy Albatross [89224]	Endangered	Foraging, feeding or	In feature area
		related behaviour likely to occur within area	
Thalassarche eremita	Endongorod	Foreging fooding or	In facture area
Chatham Albatross [64457]	Endangered	Foraging, feeding or related behaviour likely to occur within area	In feature area
Thalassarche impavida			
Campbell Albatross, Campbell Black- browed Albatross [64459]	Vulnerable	Species or species habitat may occur within area	In feature area
Thalassarche melanophris			
Black-browed Albatross [66472]	Vulnerable	Foraging, feeding or related behaviour likely to occur within area	In feature area
Thalassarche salvini			
Salvin's Albatross [64463]	Vulnerable	Foraging, feeding or related behaviour likely to occur within area	In feature area
Thalassarche steadi			
White-capped Albatross [64462]	Vulnerable	Foraging, feeding or related behaviour known to occur within area	
Migratory Marine Species			
Balaenoptera edeni			
Bryde's Whale [35]		Species or species habitat may occur within area	In feature area
Balaenoptera musculus	-		
Blue Whale [36]	Endangered	Species or species habitat may occur within area	In feature area

Caperea marginata Pygmy Right Whale [39]

Foraging, feeding or In feature area related behaviour may occur within area

Carcharhinus longimanus Oceanic Whitetip Shark [84108]

Species or species In feature area habitat may occur within area

Scientific Name	Threatened Category	Presence Text	Buffer Status
Carcharodon carcharias			
White Shark, Great White Shark [64470]	Vulnerable	Species or species habitat known to occur within area	In feature area
Caretta caretta			
Loggerhead Turtle [1763]	Endangered	Species or species habitat known to occur within area	In feature area
<u>Chelonia mydas</u>			
Green Turtle [1765]	Vulnerable	Foraging, feeding or related behaviour known to occur within area	
Dermochelys coriacea			
Leatherback Turtle, Leathery Turtle, Luth [1768]	Endangered	Foraging, feeding or related behaviour known to occur within area	In feature area
Dugong dugon			
Dugong [28]		Species or species habitat may occur within area	In feature area
Eretmochelys imbricata			
Hawksbill Turtle [1766]	Vulnerable	Species or species habitat known to occur within area	In feature area
Eubalaena australis as Balaena glacialis	australis		
Southern Right Whale [40]	Endangered	Species or species habitat likely to occur within area	In feature area
Lagenorhynchus obscurus			
Dusky Dolphin [43]		Species or species habitat may occur within area	In feature area
Lamna nasus			
Porbeagle, Mackerel Shark [83288]		Species or species	In feature area

habitat likely to occur within area

Megaptera novaeangliae Humpback Whale [38]

Species or species In feature area habitat known to occur within area

Mobula alfredi as Manta alfredi

Reef Manta Ray, Coastal Manta Ray [90033]

Species or species In feature area habitat may occur within area

Scientific Name	Threatened Category	Presence Text	Buffer Status
Mobula birostris as Manta birostris	Thiodichica Galogory		
Giant Manta Ray [90034]		Species or species habitat may occur within area	In feature area
Natator depressus			
Flatback Turtle [59257]	Vulnerable	Foraging, feeding or related behaviour known to occur within area	
Orcinus orca			
Killer Whale, Orca [46]		Species or species habitat may occur within area	In buffer area only
Rhincodon typus			
Whale Shark [66680]	Vulnerable	Species or species habitat may occur within area	In feature area
<u>Sousa sahulensis as Sousa chinensis</u>			
Australian Humpback Dolphin [87942]		Species or species habitat likely to occur within area	In feature area
Migratory Terrestrial Species			
Cuculus optatus			
Oriental Cuckoo, Horsfield's Cuckoo [86651]		Species or species habitat may occur within area	In feature area
Hirundapus caudacutus			
White-throated Needletail [682]	Vulnerable	Species or species habitat known to occur within area	In feature area
Monarcha melanopsis			
Black-faced Monarch [609]		Species or species habitat known to occur within area	In feature area
Motacilla flava			
Yellow Wagtail [644]		Species or species habitat likely to occur	In feature area

within area

Myiagra cyanoleuca Satin Flycatcher [612]

<u>Rhipidura rufifrons</u> Rufous Fantail [592] Species or species In feature area habitat known to occur within area

Species or species In feature area habitat known to occur within area

Scientific Name	Threatened Category	Presence Text	Buffer Status
Symposiachrus trivirgatus as Monarcha t Spectacled Monarch [83946]	<u>rivirgatus</u>	Species or species habitat may occur within area	In feature area
Migratory Wetlands Species			
<u>Actitis hypoleucos</u> Common Sandpiper [59309]		Species or species habitat likely to occur within area	In feature area
Calidris acuminata			
Sharp-tailed Sandpiper [874]		Species or species habitat likely to occur within area	
Calidris canutus			
Red Knot, Knot [855]	Endangered	Species or species habitat likely to occur within area	In feature area
Calidris ferruginea			
Curlew Sandpiper [856]	Critically Endangered	Species or species habitat likely to occur within area	In feature area
Calidris melanotos			
Pectoral Sandpiper [858]		Species or species habitat may occur within area	In feature area
Charadrius leschenaultii			
Greater Sand Plover, Large Sand Plover [877]	Vulnerable	Species or species habitat may occur within area	In feature area
Gallinago hardwickii			
Latham's Snipe, Japanese Snipe [863]		Species or species habitat likely to occur within area	
Limosa lapponica			
Bar-tailed Godwit [844]		Species or species habitat likely to occur within area	In feature area

Numenius madagascariensis

Eastern Curlew, Far Eastern Curlew [847]

Critically Endangered

Species or species habitat known to In feature area occur within area

Tringa nebularia

Common Greenshank, Greenshank [832]

Species or species habitat likely to occur within area In feature area

Other Matters Protected by the EPBC Act

Commonwealth Lands	[<u>Re</u>	source Information]	
The Commonwealth area listed below may indicate the presence of Common the unreliability of the data source, all proposals should be checked as to w Commonwealth area, before making a definitive decision. Contact the State department for further information.	hether it impa	cts on a	
Commonwealth Land Name	State	Buffer Status	
Communications, Information Technology and the Arts - Australian Postal Corporation			
Commonwealth Land - Australian Postal Commission [13224]	NSW	In buffer area only	
Communications, Information Technology and the Arts - Telstra Corporation Limited			
Commonwealth Land - Australian Telecommunications Commission [13223]NSW	In buffer area only	

Commonwealth Land - Australian Telecommunications Commission [13222] NSW	In buffer area only

Commonwealth Land - Australian Telecommunications Commission [13221]NSW

Listed Marine Species		[<u>Res</u>	source Information]
Scientific Name	Threatened Category	Presence Text	Buffer Status
Bird			
Actitis hypoleucos			
Common Sandpiper [59309]		Species or species habitat likely to occur within area	In feature area
Anous stolidus			
Common Noddy [825]		Species or species habitat likely to occur within area	In feature area
Apus pacificus			
Fork-tailed Swift [678]		Species or species habitat likely to occur within area overfly marine area	In feature area

Ardenna carneipes as Puffinus carneipes

Flesh-footed Shearwater, Fleshy-footed Shearwater [82404]

Ardenna grisea as Puffinus griseus Sooty Shearwater [82651] Foraging, feeding or In feature area related behaviour likely to occur within area

In buffer area only

Species or species In feature area habitat likely to occur within area

Scientific Name	Threatened Category	Presence Text	Buffer Status
Bubulcus ibis as Ardea ibis Cattle Egret [66521]		Species or species habitat may occur within area overfly marine area	In feature area
Calidris acuminata Sharp-tailed Sandpiper [874]		Species or species habitat likely to occur within area	In feature area
<u>Calidris canutus</u> Red Knot, Knot [855]	Endangered	Species or species habitat likely to occur within area overfly marine area	In feature area
<u>Calidris ferruginea</u> Curlew Sandpiper [856]	Critically Endangered	Species or species habitat likely to occur within area overfly marine area	In feature area
<u>Calidris melanotos</u> Pectoral Sandpiper [858]		Species or species habitat may occur within area overfly marine area	In feature area
Calonectris leucomelas Streaked Shearwater [1077]		Species or species habitat known to occur within area	In feature area
<u>Charadrius leschenaultii</u> Greater Sand Plover, Large Sand Plover [877]	Vulnerable	Species or species habitat may occur within area	In feature area
Diomedea antipodensis Antipodean Albatross [64458]	Vulnerable	Foraging, feeding or related behaviour likely to occur within area	In feature area

Diomedea antipodensis gibsoni as Diomedea gi Gibson's Albatross [82270] Vulne		
Diomedea epomophora Southern Royal Albatross [89221]	Vulnerable	

Foraging, feeding or In feature area related behaviour likely to occur within area

Foraging, feeding or In feature area related behaviour likely to occur within area

Scientific Name	Threatened Category	Presence Text	Buffer Status
Diomedea exulans Wandering Albatross [89223]	Vulnerable	Foraging, feeding or related behaviour likely to occur within area	In feature area
Diomedea sanfordi Northern Royal Albatross [64456]	Endangered	Species or species habitat may occur within area	In feature area
Fregata ariel Lesser Frigatebird, Least Frigatebird [1012]		Species or species habitat likely to occur within area	In feature area
Fregata minor Great Frigatebird, Greater Frigatebird [1013]		Species or species habitat may occur within area	In feature area
<u>Gallinago hardwickii</u> Latham's Snipe, Japanese Snipe [863]		Species or species habitat likely to occur within area overfly marine area	In feature area
Haliaeetus leucogaster White-bellied Sea-Eagle [943]		Species or species habitat known to occur within area	In feature area
Hirundapus caudacutus White-throated Needletail [682]	Vulnerable	Species or species habitat known to occur within area overfly marine area	In feature area
Limosa lapponica Bar-tailed Godwit [844]		Species or species habitat likely to occur within area	In feature area
Macronectes giganteus Southern Giant-Petrel, Southern Giant	Endangered	Species or species	In feature area

Petrel [1060]

Species or species In feature area habitat may occur within area

> Foraging, feeding or related behaviour In feature area likely to occur within area

Macronectes halli

Northern Giant Petrel [1061]

Vulnerable

Scientific Name	Threatened Category	Presence Text	Buffer Status
Merops ornatus Rainbow Bee-eater [670]		Species or species habitat may occur within area overfly marine area	In feature area
Monarcha melanopsis Black-faced Monarch [609]		Species or species habitat known to occur within area overfly marine area	In feature area
<u>Motacilla flava</u> Yellow Wagtail [644]		Species or species habitat likely to occur within area overfly marine area	In feature area
Myiagra cyanoleuca Satin Flycatcher [612]		Species or species habitat known to occur within area overfly marine area	In feature area
Neophema chrysostoma Blue-winged Parrot [726]		Species or species habitat may occur within area overfly marine area	In feature area
Numenius madagascariensis Eastern Curlew, Far Eastern Curlew [847]	Critically Endangered	Species or species habitat known to occur within area	In feature area
Pachyptila turtur Fairy Prion [1066]		Species or species habitat known to occur within area	In feature area
Phaethon lepturus White-tailed Tropicbird [1014]		Species or species habitat may occur within area	In feature area

Phoebetria fusca

Sooty Albatross [1075]

Vulnerable

Species or species In buffer area only habitat may occur within area

Species or species In feature area habitat known to occur within area overfly marine area

<u>Rhipidura rufifrons</u> Rufous Fantail [592]

Scientific Name	Threatened Category	Presence Text	Buffer Status
Rostratula australis as Rostratula bengha	<u>alensis (sensu lato)</u>		
Australian Painted Snipe [77037]	Endangered	Species or species habitat likely to occur within area overfly marine area	In feature area
Sternula albifrons as Sterna albifrons Little Tern [82849]		Species or species habitat may occur within area	In feature area
Symposiachrus trivirgatus as Monarcha	trivirgatus		
Spectacled Monarch [83946]		Species or species habitat may occur within area overfly marine area	In feature area
Thalassarche bulleri			
Buller's Albatross, Pacific Albatross [64460]	Vulnerable	Species or species habitat may occur within area	In feature area
Thalaccarcha bullari platai an Thalaccarc	be co nov		
<u>Thalassarche bulleri platei as Thalassarc</u> Northern Buller's Albatross, Pacific Albatross [82273]	Vulnerable	Species or species habitat may occur within area	In feature area
Thalassarche carteri			
Indian Yellow-nosed Albatross [64464]	Vulnerable	Species or species habitat likely to occur within area	In feature area
Thalassarche cauta			
Shy Albatross [89224]	Endangered	Foraging, feeding or related behaviour likely to occur within area	In feature area
Thalassarche eremita			
Chatham Albatross [64457]	Endangered	Foraging, feeding or related behaviour likely to occur within area	In feature area

Thalassarche impavida

Campbell Albatross, Campbell Black- Vulnerable browed Albatross [64459]

Species or species In feature area habitat may occur within area

<u>Thalassarche melanophris</u> Black-browed Albatross [66472]

Vulnerable

Foraging, feeding or In feature area related behaviour likely to occur within area

Scientific Name	Threatened Category	Presence Text	Buffer Status
<u>Thalassarche salvini</u> Salvin's Albatross [64463]	Vulnerable	Foraging, feeding or related behaviour likely to occur within area	In feature area
Thalassarche steadi White-capped Albatross [64462]	Vulnerable	Foraging, feeding or related behaviour known to occur within area	In feature area
<u>Tringa nebularia</u> Common Greenshank, Greenshank [832]		Species or species habitat likely to occur within area overfly marine area	In feature area
Fish			
Acentronura tentaculata Shortpouch Pygmy Pipehorse [66187]		Species or species habitat may occur within area	In feature area
Festucalex cinctus Girdled Pipefish [66214]		Species or species habitat may occur within area	In feature area
Filicampus tigris Tiger Pipefish [66217]		Species or species habitat may occur within area	In feature area
Heraldia nocturna Upside-down Pipefish, Eastern Upside- down Pipefish, Eastern Upside-down Pipefish [66227]		Species or species habitat may occur within area	In feature area
<u>Hippichthys penicillus</u> Beady Pipefish, Steep-nosed Pipefish [66231]		Species or species habitat may occur within area	In feature area

Hippocampus abdominalis

Big-belly Seahorse, Eastern Potbelly Seahorse, New Zealand Potbelly Seahorse [66233]

Hippocampus whitei

White's Seahorse, Crowned Seahorse, Endangered Sydney Seahorse [66240]

Species or species In feature area habitat may occur within area

Species or species In feature area habitat likely to occur within area

Scientific Name	Thrastanad Catagory	Drocopoo Toyt	Duffor Statuo
	Threatened Category	Presence Text	Buffer Status
<u>Histiogamphelus briggsii</u> Crested Pipefish, Briggs' Crested Pipefish, Briggs' Pipefish [66242]		Species or species habitat may occur within area	In feature area
<u>Lissocampus runa</u> Javelin Pipefish [66251]		Species or species habitat may occur within area	In feature area
Maroubra perserrata Sawtooth Pipefish [66252]		Species or species habitat may occur within area	In feature area
Notiocampus ruber Red Pipefish [66265]		Species or species habitat may occur within area	In feature area
Phyllopteryx taeniolatus Common Seadragon, Weedy Seadragon [66268]		Species or species habitat may occur within area	In feature area
Solegnathus spinosissimus Spiny Pipehorse, Australian Spiny Pipehorse [66275]		Species or species habitat may occur within area	In feature area
Solenostomus cyanopterus Robust Ghostpipefish, Blue-finned Ghost Pipefish, [66183]	t	Species or species habitat may occur within area	In feature area
Solenostomus paradoxus Ornate Ghostpipefish, Harlequin Ghost Pipefish, Ornate Ghost Pipefish [66184]		Species or species habitat may occur within area	In feature area
Stigmatopora argus Spotted Pipefish, Gulf Pipefish, Peacock Pipefish [66276]		Species or species habitat may occur within area	In feature area

Stigmatopora nigra

Widebody Pipefish, Wide-bodied Pipefish, Black Pipefish [66277]

Syngnathoides biaculeatus

Double-end Pipehorse, Double-ended Pipehorse, Alligator Pipefish [66279] Species or species In feature area habitat may occur within area

Species or species In feature area habitat may occur within area

Scientific Name	Threatened Category	Presence Text	Buffer Status
Trachyrhamphus bicoarctatus			
Bentstick Pipefish, Bend Stick Pipefish, Short-tailed Pipefish [66280]		Species or species habitat may occur within area	In feature area
Urocampus carinirostris			
Hairy Pipefish [66282]		Species or species habitat may occur within area	In feature area
Vanacampus margaritifer			
Mother-of-pearl Pipefish [66283]		Species or species habitat may occur within area	In feature area
Mammal			
Arctocephalus forsteri			
Long-nosed Fur-seal, New Zealand Fur- seal [20]		Species or species habitat may occur within area	In feature area
Arctocephalus pusillus			
Australian Fur-seal, Australo-African Fur-seal [21]		Species or species habitat may occur within area	In feature area
Dugong dugon			
Dugong [28]		Species or species habitat may occur within area	In feature area
Reptile			
Caretta caretta			
Loggerhead Turtle [1763]	Endangered	Species or species habitat known to occur within area	In feature area
<u>Chelonia mydas</u>			
Green Turtle [1765]	Vulnerable	Foraging, feeding or related behaviour known to occur within area	
Dermochelys coriacea			
Leatherback Turtle, Leatherv Turtle, Luth	Endangered	Foraging, feeding or	In feature area

Leatherback Turtle, Leathery Turtle, Luth Endangered [1768]

Foraging, feeding or In feature area related behaviour known to occur within area

Eretmochelys imbricata Hawksbill Turtle [1766]

Vulnerable

Species or species In feature area habitat known to occur within area

Scientific Name	Threatened Category	Presence Text	Buffer Status
Natator depressus			
Flatback Turtle [59257]	Vulnerable	Foraging, feeding or related behaviour known to occur within area	In feature area
Pelamis platurus			
Yellow-bellied Seasnake [1091]		Species or species habitat may occur within area	In feature area

Whales and Other Cetaceans		<u>[Re</u>	source Information]
Current Scientific Name	Status	Type of Presence	Buffer Status
Mammal			
Balaenoptera acutorostrata			
Minke Whale [33]		Species or species habitat may occur within area	In buffer area only
Balaenoptera edeni			
Bryde's Whale [35]		Species or species habitat may occur within area	In feature area
Balaenoptera musculus			
Blue Whale [36]	Endangered	Species or species habitat may occur within area	In feature area
Caperea marginata			
Pygmy Right Whale [39]		Foraging, feeding or related behaviour ma occur within area	
<u>Delphinus delphis</u>			
Common Dolphin, Short-beaked Common Dolphin [60]		Species or species habitat may occur within area	In feature area
Eubalaena australis			
Southern Right Whale [40]	Endangered	Species or species habitat likely to occur within area	In feature area

within area

Grampus griseus

Risso's Dolphin, Grampus [64]

Species or species In buffer area only habitat may occur within area

Lagenorhynchus obscurus Dusky Dolphin [43]

Species or species In feature area habitat may occur within area

Current Scientific Name	Status	Type of Presence	Buffer Status
Megaptera novaeangliae Humpback Whale [38]		Species or species habitat known to occur within area	In feature area
<u>Orcinus orca</u> Killer Whale, Orca [46]		Species or species habitat may occur within area	In buffer area only
Sousa sahulensis as Sousa chinensis Australian Humpback Dolphin [87942]		Species or species habitat likely to occur within area	In feature area
<u>Stenella attenuata</u> Spotted Dolphin, Pantropical Spotted Dolphin [51]		Species or species habitat may occur within area	In feature area
Tursiops aduncus Indian Ocean Bottlenose Dolphin, Spotted Bottlenose Dolphin [68418]		Species or species habitat likely to occur within area	In feature area
<u>Tursiops truncatus s. str.</u> Bottlenose Dolphin [68417]		Species or species habitat may occur within area	In feature area

Extra Information

EPBC Act Referrals [Resource Informatio				
Title of referral	Reference	Referral Outcome	Assessment Status	Buffer Status
Not controlled action				
Construction of a high-capacity fibre optic submarine cable	2006/2914	Not Controlled Action	Completed	In buffer area only
Demolition of Ablutions Block, Snapper Island, NSW	2018/8303	Not Controlled Action	Completed	In buffer area only
Dog swimming area	2002/870	Not Controlled	Completed	In buffer area

Action

Only

Improving rabbit biocontrol: releasing another strain of RHDV, sthrn two thirds of Australia	2015/7522	Not Controlled Action	Completed	In buffer area only
Referral decision				
Breeding program for Grey Nurse Sharks	2007/3245	Referral Decision	Completed	In buffer area only

Biologically Important Areas			
Scientific Name	Behaviour	Presence	Buffer Status
Dolphins			
Tursiops aduncus			
Indo-Pacific/Spotted Bottlenose Dolphin [68418]	Breeding	Likely to occur	In feature area
Seabirds			
Ardenna pacifica			
Wedge-tailed Shearwater [84292]	Foraging	Likely to occur	In feature area
Sharks			
Carcharias taurus			
Grey Nurse Shark [64469]	Foraging	Known to occur	In feature area
Whales			
Megaptera novaeangliae			
Humpback Whale [38]	Foraging	Known to occur	In feature area

Bioregional Assessments			
SubRegion	BioRegion	Website	Buffer Status
Sydney	Sydney Basin	BA website	In feature area

Caveat

1 PURPOSE

This report is designed to assist in identifying the location of matters of national environmental significance (MNES) and other matters protected by the Environment Protection and Biodiversity Conservation Act 1999 (Cth) (EPBC Act) which may be relevant in determining obligations and requirements under the EPBC Act.

The report contains the mapped locations of:

- World and National Heritage properties;
- Wetlands of International and National Importance;
- Commonwealth and State/Territory reserves;
- distribution of listed threatened, migratory and marine species;
- listed threatened ecological communities; and
- other information that may be useful as an indicator of potential habitat value.

2 DISCLAIMER

This report is not intended to be exhaustive and should only be relied upon as a general guide as mapped data is not available for all species or ecological communities listed under the EPBC Act (see below). Persons seeking to use the information contained in this report to inform the referral of a proposed action under the EPBC Act should consider the limitations noted below and whether additional information is required to determine the existence and location of MNES and other protected matters.

Where data are available to inform the mapping of protected species, the presence type (e.g. known, likely or may occur) that can be determined from the data is indicated in general terms. It is the responsibility of any person using or relying on the information in this report to ensure that it is suitable for the circumstances of any proposed use. The Commonwealth cannot accept responsibility for the consequences of any use of the report or any part thereof. To the maximum extent allowed under governing law, the Commonwealth will not be liable for any loss or damage that may be occasioned directly or indirectly through the use of, or reliance

3 DATA SOURCES

Threatened ecological communities

For threatened ecological communities where the distribution is well known, maps are generated based on information contained in recovery plans, State vegetation maps and remote sensing imagery and other sources. Where threatened ecological community distributions are less well known, existing vegetation maps and point location data are used to produce indicative distribution maps.

Threatened, migratory and marine species

Threatened, migratory and marine species distributions have been discerned through a variety of methods. Where distributions are well known and if time permits, distributions are inferred from either thematic spatial data (i.e. vegetation, soils, geology, elevation, aspect, terrain, etc.) together with point locations and described habitat; or modelled (MAXENT or BIOCLIM habitat modelling) using

Where little information is available for a species or large number of maps are required in a short time-frame, maps are derived either from 0.04 or 0.02 decimal degree cells; by an automated process using polygon capture techniques (static two kilometre grid cells, alpha-hull and convex hull); or captured manually or by using topographic features (national park boundaries, islands, etc.).

In the early stages of the distribution mapping process (1999-early 2000s) distributions were defined by degree blocks, 100K or 250K map sheets to rapidly create distribution maps. More detailed distribution mapping methods are used to update these distributions

4 LIMITATIONS

The following species and ecological communities have not been mapped and do not appear in this report:

- threatened species listed as extinct or considered vagrants;
- some recently listed species and ecological communities;
- some listed migratory and listed marine species, which are not listed as threatened species; and
- migratory species that are very widespread, vagrant, or only occur in Australia in small numbers.

The following groups have been mapped, but may not cover the complete distribution of the species:

listed migratory and/or listed marine seabirds, which are not listed as threatened, have only been mapped for recorded
seals which have only been mapped for breeding sites near the Australian continent

The breeding sites may be important for the protection of the Commonwealth Marine environment.

Refer to the metadata for the feature group (using the Resource Information link) for the currency of the information.

Acknowledgements

This database has been compiled from a range of data sources. The department acknowledges the following custodians who have contributed valuable data and advice:

-Office of Environment and Heritage, New South Wales -Department of Environment and Primary Industries, Victoria -Department of Primary Industries, Parks, Water and Environment, Tasmania -Department of Environment, Water and Natural Resources, South Australia -Department of Land and Resource Management, Northern Territory -Department of Environmental and Heritage Protection, Queensland -Department of Parks and Wildlife, Western Australia -Environment and Planning Directorate, ACT -Birdlife Australia -Australian Bird and Bat Banding Scheme -Australian National Wildlife Collection -Natural history museums of Australia -Museum Victoria -Australian Museum -South Australian Museum -Queensland Museum -Online Zoological Collections of Australian Museums -Queensland Herbarium -National Herbarium of NSW -Royal Botanic Gardens and National Herbarium of Victoria -Tasmanian Herbarium -State Herbarium of South Australia -Northern Territory Herbarium -Western Australian Herbarium -Australian National Herbarium, Canberra -University of New England -Ocean Biogeographic Information System -Australian Government, Department of Defence Forestry Corporation, NSW -Geoscience Australia -CSIRO -Australian Tropical Herbarium, Cairns -eBird Australia -Australian Government – Australian Antarctic Data Centre -Museum and Art Gallery of the Northern Territory -Australian Government National Environmental Science Program

-Australian Institute of Marine Science

-Reef Life Survey Australia

-American Museum of Natural History

-Queen Victoria Museum and Art Gallery, Inveresk, Tasmania

-Tasmanian Museum and Art Gallery, Hobart, Tasmania


-Other groups and individuals

The Department is extremely grateful to the many organisations and individuals who provided expert advice and information on numerous draft distributions.

Please feel free to provide feedback via the Contact Us page.

© Commonwealth of Australia

Department of Agriculture Water and the Environment GPO Box 858 Canberra City ACT 2601 Australia +61 2 6274 1111



EPBC Act Protected Matters Report

This report provides general guidance on matters of national environmental significance and other matters protected by the EPBC Act in the area you have selected. Please see the caveat for interpretation of information provided here.

Report created: 21-Jun-2022

Summary Details Matters of NES Other Matters Protected by the EPBC Act Extra Information Caveat Acknowledgements

Summary

Matters of National Environment Significance

This part of the report summarises the matters of national environmental significance that may occur in, or may relate to, the area you nominated. Further information is available in the detail part of the report, which can be accessed by scrolling or following the links below. If you are proposing to undertake an activity that may have a significant impact on one or more matters of national environmental significance then you should consider the Administrative Guidelines on Significance.

World Heritage Properties:	None
National Heritage Places:	None
Wetlands of International Importance (Ramsar	None
Great Barrier Reef Marine Park:	None
Commonwealth Marine Area:	None
Listed Threatened Ecological Communities:	6
Listed Threatened Species:	88
Listed Migratory Species:	58

Other Matters Protected by the EPBC Act

This part of the report summarises other matters protected under the Act that may relate to the area you nominated. Approval may be required for a proposed activity that significantly affects the environment on Commonwealth land, when the action is outside the Commonwealth land, or the environment anywhere when the action is taken on Commonwealth land. Approval may also be required for the Commonwealth or Commonwealth agencies proposing to take an action that is likely to have a significant impact on the

The EPBC Act protects the environment on Commonwealth land, the environment from the actions taken on Commonwealth land, and the environment from actions taken by Commonwealth agencies. As heritage values of a place are part of the 'environment', these aspects of the EPBC Act protect the Commonwealth Heritage values of a Commonwealth Heritage place. Information on the new heritage laws can be found at http://www.environment.gov.au/heritage

A <u>permit</u> may be required for activities in or on a Commonwealth area that may affect a member of a listed threatened species or ecological community, a member of a listed migratory species, whales and other cetaceans, or a member of a listed marine species.

Commonwealth Lands:	5
Commonwealth Heritage Places:	None
Listed Marine Species:	77
Whales and Other Cetaceans:	11
Critical Habitats:	None
Commonwealth Reserves Terrestrial:	None
Australian Marine Parks:	None
Habitat Critical to the Survival of Marine Turtles:	None

This part of the report provides information that may also be relevant to the area you have

State and Territory Reserves:	None
Regional Forest Agreements:	None
Nationally Important Wetlands:	None
EPBC Act Referrals:	6
Key Ecological Features (Marine):	None
Biologically Important Areas:	2
Bioregional Assessments:	1
Geological and Bioregional Assessments:	None

Details

Matters of National Environmental Significance

Listed Threatened Ecological Communities

[Resource Information]

For threatened ecological communities where the distribution is well known, maps are derived from recovery plans, State vegetation maps, remote sensing imagery and other sources. Where threatened ecological community distributions are less well known, existing vegetation maps and point location data are used to produce indicative distribution maps.

Status of Vulnerable, Disallowed and Ineligible are not MNES under the EPBC Act.

Community Name	Threatened Category	Presence Text	Buffer Status
Coastal Swamp Oak (Casuarina glauca) Forest of New South Wales and South East Queensland ecological community	Endangered	Community likely to occur within area	In feature area
Coastal Swamp Sclerophyll Forest of New South Wales and South East Queensland	Endangered	Community likely to occur within area	In feature area
Coastal Upland Swamps in the Sydney Basin Bioregion	Endangered	Community may occurIn feature area within area	
Eastern Suburbs Banksia Scrub of the Sydney Region	Critically Endangered	Community may occurIn feature area within area	
Posidonia australis seagrass meadows of the Manning-Hawkesbury ecoregion	Endangered	Community likely to occur within area	In buffer area only
River-flat eucalypt forest on coastal floodplains of southern New South Wales and eastern Victoria	Critically Endangered	Community likely to occur within area	In feature area

Listed Threatened Species		[Re:	source Information]
Status of Conservation Dependent and Extinct are not MNES under the EPBC Act. Number is the current name ID.			
Scientific Name	Threatened Category	Presence Text	Buffer Status
BIRD			
Anthochaera phrygia			
Regent Honeyeater [82338]	Critically Endangered	Species or species habitat likely to occur	In feature area

within area

Botaurus poiciloptilus Australasian Bittern [1001]

Endangered

Species or species In feature area habitat known to occur within area

Scientific Name	Threatened Category	Presence Text	Buffer Status
<u>Calidris canutus</u> Red Knot, Knot [855]	Endangered	Species or species habitat known to occur within area	In feature area
<u>Calidris ferruginea</u> Curlew Sandpiper [856]	Critically Endangered	Species or species habitat likely to occur within area	In feature area
<u>Callocephalon fimbriatum</u> Gang-gang Cockatoo [768]	Endangered	Species or species habitat likely to occur within area	In feature area
<u>Charadrius leschenaultii</u> Greater Sand Plover, Large Sand Plover [877]	Vulnerable	Species or species habitat likely to occur within area	In feature area
Dasyornis brachypterus Eastern Bristlebird [533]	Endangered	Species or species habitat may occur within area	In feature area
Diomedea antipodensis Antipodean Albatross [64458]	Vulnerable	Species or species habitat likely to occur within area	In buffer area only
Diomedea antipodensis gibsoni Gibson's Albatross [82270]	Vulnerable	Species or species habitat likely to occur within area	In buffer area only
Diomedea epomophora Southern Royal Albatross [89221]	Vulnerable	Species or species habitat likely to occur within area	In buffer area only
Diomedea exulans Wandering Albatross [89223]	Vulnerable	Species or species habitat likely to occur within area	In buffer area only

Diomedea sanfordi

Northern Royal Albatross [64456]

Endangered

Species or species habitat may occur within area

In buffer area only

Falco hypoleucos Grey Falcon [929]

Vulnerable

Species or species In feature area habitat may occur within area

Scientific Name	Threatened Category	Presence Text	Buffer Status
Fregetta grallaria grallaria	5,		
White-bellied Storm-Petrel (Tasman Sea), White-bellied Storm-Petrel (Australasian) [64438]	Vulnerable	Species or species habitat likely to occur within area	In buffer area only
Grantiella picta			
Painted Honeyeater [470]	Vulnerable	Species or species habitat likely to occur within area	In feature area
Hirundapus caudacutus			
White-throated Needletail [682]	Vulnerable	Species or species habitat known to occur within area	In feature area
Lathamus discolor			
Swift Parrot [744]	Critically Endangered	Species or species habitat likely to occur within area	In buffer area only
Limosa lapponica baueri			
Nunivak Bar-tailed Godwit, Western Alaskan Bar-tailed Godwit [86380]	Vulnerable	Species or species habitat known to occur within area	In feature area
Macronectes giganteus			
Southern Giant-Petrel, Southern Giant Petrel [1060]	Endangered	Species or species habitat may occur within area	In buffer area only
Macronectes halli			
Northern Giant Petrel [1061]	Vulnerable	Foraging, feeding or related behaviour likely to occur within area	In buffer area only
Numenius madagascariensis			
Eastern Curlew, Far Eastern Curlew [847]	Critically Endangered	Species or species habitat likely to occur within area	In feature area
Pachyptila turtur subantarctica			
Fairy Prion (southern) [64445]	Vulnerable	Species or species habitat known to occur within area	In buffer area only

Pterodroma leucoptera leucoptera Gould's Petrel, Australian Gould's Petrel Endangered [26033]

Species or species In buffer area only habitat may occur within area

Pterodroma neglecta neglecta

Kermadec Petrel (western) [64450]

Vulnerable

Foraging, feeding or In buffer area only related behaviour may occur within area

Scientific Name	Threatened Category	Presence Text	Buffer Status
Pycnoptilus floccosus Pilotbird [525]	Vulnerable	Species or species habitat may occur within area	In feature area
Rostratula australis Australian Painted Snipe [77037]	Endangered	Species or species habitat likely to occur within area	In feature area
<u>Sternula nereis nereis</u> Australian Fairy Tern [82950]	Vulnerable	Foraging, feeding or related behaviour likely to occur within area	In feature area
<u>Thalassarche bulleri</u> Buller's Albatross, Pacific Albatross [64460]	Vulnerable	Species or species habitat may occur within area	In buffer area only
<u>Thalassarche bulleri platei</u> Northern Buller's Albatross, Pacific Albatross [82273]	Vulnerable	Species or species habitat may occur within area	In buffer area only
Thalassarche carteri Indian Yellow-nosed Albatross [64464]	Vulnerable	Species or species habitat likely to occur within area	In buffer area only
Thalassarche eremita Chatham Albatross [64457]	Endangered	Species or species habitat likely to occur within area	In buffer area only
Thalassarche impavida Campbell Albatross, Campbell Black- browed Albatross [64459]	Vulnerable	Species or species habitat may occur within area	In buffer area only
Thalassarche melanophris Black-browed Albatross [66472]	Vulnerable	Foraging, feeding or related behaviour likely to occur within	In buffer area only

area

<u>Thalassarche salvini</u> Salvin's Albatross [64463]

Vulnerable

Species or species In buffer area only habitat likely to occur within area

<u>Thalassarche steadi</u> White-capped Albatross [64462]

Vulnerable

Species or species In buffer area only habitat likely to occur within area



Scientific Name	Threatened Category	Presence Text	Buffer Status
Epinephelus daemelii Black Rockcod, Black Cod, Saddled Rockcod [68449]	Vulnerable	Species or species habitat likely to occur within area	In buffer area only
<u>Hippocampus whitei</u> White's Seahorse, Crowned Seahorse, Sydney Seahorse [66240]	Endangered	Species or species habitat known to occur within area	In buffer area only
Macquaria australasica Macquarie Perch [66632]	Endangered	Species or species habitat may occur within area	In feature area
Prototroctes maraena Australian Grayling [26179]	Vulnerable	Species or species habitat likely to occur within area	In buffer area only
<u>Seriolella brama</u> Blue Warehou [69374]	Conservation Dependent	Species or species habitat known to occur within area	In buffer area only
<u>Thunnus maccoyii</u> Southern Bluefin Tuna [69402]	Conservation Dependent	Species or species habitat likely to occur within area	In buffer area only
FROG			
Heleioporus australiacus Giant Burrowing Frog [1973]	Vulnerable	Species or species habitat likely to occur within area	In feature area
<u>Litoria aurea</u> Green and Golden Bell Frog [1870]	Vulnerable	Species or species habitat likely to occur within area	In feature area
Mixophyes balbus Stuttering Frog, Southern Barred Frog (in Victoria) [1942]	Vulnerable	Species or species habitat may occur within area	In feature area

MAMMAL			
Balaenoptera musculus			
Blue Whale [36]	Endangered	Species or species habitat may occur within area	In buffer area only
Chalinolobus dwyeri			
Large-eared Pied Bat, Large Pied Bat [183]	Vulnerable	Species or species habitat likely to occur within area	In feature area

Scientific Name	Threatened Category	Presence Text	Buffer Status
Dasyurus maculatus maculatus (SE mair	nland population)		
Spot-tailed Quoll, Spotted-tail Quoll, Tiger Quoll (southeastern mainland population) [75184]	Endangered	Species or species habitat likely to occur within area	In feature area
Eubalaena australis			
Southern Right Whale [40]	Endangered	Species or species habitat likely to occur within area	In buffer area only
Isoodon obesulus obesulus			
Southern Brown Bandicoot (eastern), Southern Brown Bandicoot (south- eastern) [68050]	Endangered	Species or species habitat likely to occur within area	In feature area
Petauroides volans			
Greater Glider [254]	Vulnerable	Species or species habitat likely to occur within area	In feature area
Petaurus australis australis			
	Vulnerable	Species or species habitat likely to occur within area	
Petrogale penicillata			
Brush-tailed Rock-wallaby [225]	Vulnerable	Species or species habitat likely to occur within area	In feature area
Phascolarctos cinereus (combined popul	ations of Old NSW and th		
Koala (combined populations of Queensland, New South Wales and the Australian Capital Territory) [85104]	Endangered	Species or species habitat known to occur within area	In feature area
<u>Pseudomys novaehollandiae</u> New Holland Mouse, Pookila [96]	Vulnerable	Species or species habitat likely to occur within area	In feature area
Ptoronus poliocopholus			
Pteropus poliocephalus Grey-headed Flying-fox [186]	Vulnerable	Roosting known to occur within area	In feature area

PLANT

Acacia bynoeana

Bynoe's Wattle, Tiny Wattle [8575]

Vulnerable

Species or species In feature area habitat may occur within area

Acacia terminalis subsp. terminalis MS

Sunshine Wattle (Sydney region) [88882]

Endangered

Species or species In feature area habitat known to occur within area

Scientific Name	Threatened Category	Presence Text	Buffer Status
<u>Asterolasia elegans</u> [56780]	Endangered	Species or species habitat may occur within area	In feature area
Caladenia tessellata Thick-lipped Spider-orchid, Daddy Long- legs [2119]	Vulnerable	Species or species habitat likely to occur within area	In feature area
Cryptostylis hunteriana Leafless Tongue-orchid [19533]	Vulnerable	Species or species habitat likely to occur within area	In feature area
Eucalyptus camfieldii Camfield's Stringybark [15460]	Vulnerable	Species or species habitat likely to occur within area	In feature area
<u>Genoplesium baueri</u> Yellow Gnat-orchid, Bauer's Midge Orchid, Brittle Midge Orchid [7528]	Endangered	Species or species habitat likely to occur within area	
<u>Haloragodendron lucasii</u> Hal [6480]	Endangered	Species or species habitat may occur within area	In feature area
Lasiopetalum joyceae [20311]	Vulnerable	Species or species habitat may occur within area	In feature area
<u>Melaleuca biconvexa</u> Biconvex Paperbark [5583]	Vulnerable	Species or species habitat may occur within area	In feature area
<u>Melaleuca deanei</u> Deane's Melaleuca [5818]	Vulnerable	Species or species habitat may occur within area	In feature area

Persicaria elatior

Knotweed, Tall Knotweed [5831]

Vulnerable

Species or species In feature area habitat may occur within area

Persoonia hirsuta

Hairy Geebung, Hairy Persoonia [19006] Endangered

Species or species In feature area habitat likely to occur within area

Scientific Name	Threatened Category	Presence Text	Buffer Status
<u>Pimelea curviflora var. curviflora</u> [4182]	Vulnerable	Species or species	In feature area
		habitat known to occur within area	
Prostanthera densa			In facture area
Villous Mintbush [12233]	Vulnerable	Species or species habitat may occur within area	In feature area
Prostanthera junonis			
Somersby Mintbush [64960]	Endangered	Species or species habitat likely to occur within area	In feature area
Prostanthera marifolia			
Seaforth Mintbush [7555]	Critically Endangered	Species or species habitat known to occur within area	In buffer area only
Rhizanthella slateri			
Eastern Underground Orchid [11768]	Endangered	Species or species habitat may occur within area	In feature area
Rhodamnia rubescens			
Scrub Turpentine, Brown Malletwood [15763]	Critically Endangered	Species or species habitat likely to occur within area	In feature area
Rhodomyrtus psidioides			
Native Guava [19162]	Critically Endangered	Species or species habitat may occur within area	In feature area
Syzygium paniculatum			
Magenta Lilly Pilly, Magenta Cherry, Daguba, Scrub Cherry, Creek Lilly Pilly, Brush Cherry [20307]	Vulnerable	Species or species habitat known to occur within area	In feature area
Thesium australe			
Austral Toadflax, Toadflax [15202]	Vulnerable	Species or species habitat may occur within area	In feature area



Caretta caretta

Loggerhead Turtle [1763]

Endangered

Species or species In buffer area only habitat known to occur within area

Chelonia mydas Green Turtle [1765]

Vulnerable

Species or species In buffer area only habitat known to occur within area

Scientific Name	Threatened Category	Presence Text	Buffer Status
Dermochelys coriacea Leatherback Turtle, Leathery Turtle, Luth [1768]	Endangered	Species or species habitat known to occur within area	In buffer area only
Eretmochelys imbricata Hawksbill Turtle [1766]	Vulnerable	Species or species habitat known to occur within area	In buffer area only
Hoplocephalus bungaroides Broad-headed Snake [1182]	Vulnerable	Species or species habitat likely to occur within area	In feature area
Natator depressus Flatback Turtle [59257]	Vulnerable	Species or species habitat known to occur within area	In buffer area only
SHARK			
Carcharias taurus (east coast population) Grey Nurse Shark (east coast population) [68751]	Critically Endangered	Species or species habitat likely to occur within area	In buffer area only
Carcharodon carcharias White Shark, Great White Shark [64470]	Vulnerable	Species or species habitat known to occur within area	In buffer area only
Rhincodon typus Whale Shark [66680]	Vulnerable	Species or species habitat may occur within area	In buffer area only
<u>Sphyrna lewini</u> Scalloped Hammerhead [85267]	Conservation Dependent	Species or species habitat likely to occur within area	In buffer area only
SNAIL			
<u>Meridolum maryae</u> Maroubra Woodland Snail, Maroubra Land Snail [89884]	Endangered	Species or species habitat likely to occur	In feature area

Lanu Shali [09004]

within area

Listed Migratory Species		[Res	source Information]
Scientific Name	Threatened Category	Presence Text	Buffer Status
Migratory Marine Birds			
Anous stolidus			
Common Noddy [825]		Species or species habitat likely to occur within area	In buffer area only

Scientific Name	Threatened Category	Presence Text	Buffer Status
Apus pacificus Fork-tailed Swift [678]		Species or species habitat likely to occur within area	In feature area
Ardenna carneipes Flesh-footed Shearwater, Fleshy-footed Shearwater [82404]		Foraging, feeding or related behaviour likely to occur within area	In buffer area only
Ardenna grisea Sooty Shearwater [82651]		Species or species habitat likely to occur within area	In buffer area only
Calonectris leucomelas Streaked Shearwater [1077]		Species or species habitat known to occur within area	In buffer area only
Diomedea antipodensis Antipodean Albatross [64458]	Vulnerable	Species or species habitat likely to occur within area	In buffer area only
Diomedea epomophora Southern Royal Albatross [89221]	Vulnerable	Species or species habitat likely to occur within area	In buffer area only
Diomedea exulans Wandering Albatross [89223]	Vulnerable	Species or species habitat likely to occur within area	In buffer area only
Diomedea sanfordi Northern Royal Albatross [64456]	Endangered	Species or species habitat may occur within area	In buffer area only
Fregata ariel Lesser Frigatebird, Least Frigatebird [1012]		Species or species habitat known to occur within area	In buffer area only

Fregata minor

Great Frigatebird, Greater Frigatebird [1013]

Species or species In buffer area only habitat may occur within area

Macronectes giganteus

Southern Giant-Petrel, Southern Giant Endangered Petrel [1060]

Species or species In buffer area only habitat may occur within area

Scientific Name	Threatened Category	Presence Text	Buffer Status
Macronectes halli			
Northern Giant Petrel [1061]	Vulnerable	Foraging, feeding or related behaviour likely to occur within area	In buffer area only
Phaethon lepturus			
White-tailed Tropicbird [1014]		Species or species habitat may occur within area	In buffer area only
Sternula albifrons			
Little Tern [82849]		Species or species habitat may occur within area	In buffer area only
Thalassarche bulleri			
Buller's Albatross, Pacific Albatross [64460]	Vulnerable	Species or species habitat may occur within area	In buffer area only
Thalassarche carteri			
Indian Yellow-nosed Albatross [64464]	Vulnerable	Species or species habitat likely to occur within area	In buffer area only
Thalassarche eremita			
Chatham Albatross [64457]	Endangered	Species or species habitat likely to occur within area	In buffer area only
Thalassarche impavida			
Campbell Albatross, Campbell Black- browed Albatross [64459]	Vulnerable	Species or species habitat may occur within area	In buffer area only
Thalassarche melanophris			
Black-browed Albatross [66472]	Vulnerable	Foraging, feeding or related behaviour likely to occur within area	In buffer area only
Thalassarche salvini			
Salvin's Albatross [64463]	Vulnerable	Species or species habitat likely to occur	In buffer area only

within area

<u>Thalassarche steadi</u> White-capped Albatross [64462]

Vulnerable

Species or species In buffer area only habitat likely to occur within area

Migratory Marine Species Balaenoptera edeni Bryde's Whale [35]

Species or species In buffer area only habitat may occur within area

Scientific Name	Threatened Category	Presence Text	Buffer Status
Balaenoptera musculus Blue Whale [36]	Endangered	Species or species habitat may occur within area	In buffer area only
Caperea marginata Pygmy Right Whale [39]		Foraging, feeding or related behaviour main occur within area	•
Carcharhinus longimanus Oceanic Whitetip Shark [84108]		Species or species habitat may occur within area	In buffer area only
Carcharodon carcharias White Shark, Great White Shark [64470]	Vulnerable	Species or species habitat known to occur within area	In buffer area only
Caretta caretta Loggerhead Turtle [1763]	Endangered	Species or species habitat known to occur within area	In buffer area only
Chelonia mydas Green Turtle [1765]	Vulnerable	Species or species habitat known to occur within area	In buffer area only
Dermochelys coriacea Leatherback Turtle, Leathery Turtle, Luth [1768]	Endangered	Species or species habitat known to occur within area	In buffer area only
Eretmochelys imbricata Hawksbill Turtle [1766]	Vulnerable	Species or species habitat known to occur within area	In buffer area only
Eubalaena australis as Balaena glacialis	australis		
Southern Right Whale [40]	Endangered	Species or species habitat likely to occur within area	In buffer area only

Lagenorhynchus obscurus Dusky Dolphin [43]

Lamna nasus

Porbeagle, Mackerel Shark [83288]

Species or species In buffer area only habitat may occur within area

Species or species In buffer area only habitat likely to occur within area

Scientific Name	Threatened Category	Presence Text	Buffer Status
Megaptera novaeangliae			
Humpback Whale [38]		Species or species habitat known to occur within area	In buffer area only
Mobula alfredi as Manta alfredi Reef Manta Ray, Coastal Manta Ray [90033]		Species or species habitat known to occur within area	In buffer area only
Mobula birostris as Manta birostris			
Giant Manta Ray [90034]		Species or species habitat may occur within area	In buffer area only
Natator depressus			
Flatback Turtle [59257]	Vulnerable	Species or species habitat known to occur within area	In buffer area only
Rhincodon typus			
Whale Shark [66680]	Vulnerable	Species or species habitat may occur within area	In buffer area only
Sousa sahulensis as Sousa chinensis			
Australian Humpback Dolphin [87942]		Species or species habitat likely to occur within area	In buffer area only
Migratory Terrestrial Species			
<u>Cuculus optatus</u>			
Oriental Cuckoo, Horsfield's Cuckoo [86651]		Species or species habitat may occur within area	In feature area
Hirundapus caudacutus			
White-throated Needletail [682]	Vulnerable	Species or species habitat known to occur within area	In feature area
Monarcha melanopsis			
Black-faced Monarch [609]		Species or species habitat known to occur within area	In feature area

Motacilla flava Yellow Wagtail [644]

Myiagra cyanoleuca Satin Flycatcher [612] Species or species In feature area habitat likely to occur within area

Species or species In feature area habitat known to occur within area

Scientific Name	Threatened Category	Presence Text	Buffer Status
Rhipidura rufifrons	0,		
Rufous Fantail [592]		Species or species habitat likely to occur within area	In feature area
Symposiachrus trivirgatus as Monarcha t	rivirgatus		
Spectacled Monarch [83946]		Species or species habitat may occur within area	In feature area
Migratory Wetlands Species			
Actitis hypoleucos			
Common Sandpiper [59309]		Species or species habitat known to occur within area	In feature area
Calidris acuminata			
Sharp-tailed Sandpiper [874]		Species or species habitat may occur within area	In feature area
Calidris canutus			
Red Knot, Knot [855]	Endangered	Species or species habitat known to occur within area	In feature area
Calidris ferruginea			
Curlew Sandpiper [856]	Critically Endangered	Species or species habitat likely to occur within area	In feature area
Calidris melanotos			
Pectoral Sandpiper [858]		Species or species habitat may occur within area	In feature area
Charadrius leschenaultii			
Greater Sand Plover, Large Sand Plover [877]	Vulnerable	Species or species habitat likely to occur within area	In feature area
Gallinago hardwickii			
Latham's Snipe, Japanese Snipe [863]		Species or species habitat likely to occur within area	In feature area

Limosa lapponica Bar-tailed Godwit [844]

Species or species In feature area habitat known to occur within area

Numenius madagascariensis

Eastern Curlew, Far Eastern Curlew [847]

Critically Endangered Species or species In feature area habitat likely to occur within area

Scientific Name	Threatened Category	Presence Text	Buffer Status
Pandion haliaetus			
Osprey [952]		Species or species habitat likely to occur within area	In feature area
Tringa nebularia			
Common Greenshank, Greenshank [832]		Species or species habitat likely to occur within area	In feature area

Other Matters Protected by the EPBC Act

Commonwealth Lands	[<u>Re</u>	source Information]		
The Commonwealth area listed below may indicate the presence of Commonwealth land in this vicinity. Due to the unreliability of the data source, all proposals should be checked as to whether it impacts on a Commonwealth area, before making a definitive decision. Contact the State or Territory government land department for further information.				
Commonwealth Land Name	State	Buffer Status		
Communications, Information Technology and the Arts - Australian Postal (Corporation			
Commonwealth Land - Australian Postal Corporation [13214]	NSW	In buffer area only		
Communications, Information Technology and the Arts - Telstra Corporatio	n Limited			
Commonwealth Land - Telstra Corporation Limited [13213]	NSW	In buffer area only		
Defence				
Defence - TRAINING SHIP CONDAMINE [11072]	NSW	In buffer area only		
Defence - TRAINING SHIP CONDAMINE [11073]	NSW	In buffer area only		
Defence - Defence Housing Authority				
Commonwealth Land - Defence Housing Authority [13212]	NSW	In buffer area only		

Listed Marine Species		[<u>R</u> e	esource Information]
Scientific Name	Threatened Category	Presence Text	Buffer Status
Bird			
Actitis hypoleucos			
Common Sandpiper [59309]		Species or species habitat known to occur within area	In feature area

Anous stolidus Common Noddy [825]

Apus pacificus Fork-tailed Swift [678] Species or species In buffer area only habitat likely to occur within area

Species or species In feature area habitat likely to occur within area overfly marine area

Scientific Name	Threatened Category	Presence Text	Buffer Status
Ardenna carneipes as Puffinus carneipes Flesh-footed Shearwater, Fleshy-footed Shearwater [82404]		Foraging, feeding or related behaviour likely to occur within area	In buffer area only
<u>Ardenna grisea as Puffinus griseus</u> Sooty Shearwater [82651]		Species or species habitat likely to occur within area	In buffer area only
Bubulcus ibis as Ardea ibis Cattle Egret [66521]		Species or species habitat may occur within area overfly marine area	In feature area
Calidris acuminata			
Sharp-tailed Sandpiper [874]		Species or species habitat may occur within area	In feature area
Calidria construe			
<u>Calidris canutus</u> Red Knot, Knot [855]	Endangered	Species or species habitat known to occur within area overfly marine area	In feature area
Calidris ferruginea			
Curlew Sandpiper [856]	Critically Endangered	Species or species habitat likely to occur within area overfly marine area	In feature area
Calidris melanotos Pectoral Sandpiper [858]		Species or species habitat may occur within area overfly marine area	In feature area
Calonectris leucomelas			
Streaked Shearwater [1077]		Species or species habitat known to occur within area	In buffer area only

Charadrius leschenaultii

Greater Sand Plover, Large Sand Plover Vulnerable [877]

Diomedea antipodensis Antipodean Albatross [64458]

Vulnerable

Species or species In feature area habitat likely to occur within area

Species or species In buffer area only habitat likely to occur within area

Scientific Name	Threatened Category	Presence Text	Buffer Status
Diomedea antipodensis gibsoni as Diome	<u>edea gibsoni</u>		
Gibson's Albatross [82270]	Vulnerable	Species or species habitat likely to occur within area	In buffer area only
Diomedea epomophora			
Southern Royal Albatross [89221]	Vulnerable	Species or species habitat likely to occur within area	In buffer area only
Diomedea exulans			
Wandering Albatross [89223]	Vulnerable	Species or species habitat likely to occur within area	In buffer area only
Diomedea sanfordi			
Northern Royal Albatross [64456]	Endangered	Species or species habitat may occur within area	In buffer area only
Fregata ariel			
Lesser Frigatebird, Least Frigatebird [1012]		Species or species habitat known to occur within area	In buffer area only
Fregata minor			
Great Frigatebird, Greater Frigatebird [1013]		Species or species habitat may occur within area	In buffer area only
Gallinago hardwickii			
Latham's Snipe, Japanese Snipe [863]		Species or species habitat likely to occur within area overfly marine area	In feature area
Haliaeetus leucogaster			
White-bellied Sea-Eagle [943]		Species or species habitat known to occur within area	In feature area
Hirundapus caudacutus			
White-throated Needletail [682]	Vulnerable	Species or species habitat known to occur within area	In feature area

overfly marine area

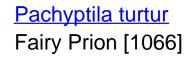
Lathamus discolor Swift Parrot [744]

Critically Endangered Species or species In buffer area only habitat likely to occur within area overfly marine area

Limosa lapponica Bar-tailed Godwit [844]

Species or species In feature area habitat known to occur within area

Scientific Name	Threatened Category	Presence Text	Buffer Status
<u>Macronectes giganteus</u> Southern Giant-Petrel, Southern Giant Petrel [1060]	Endangered	Species or species habitat may occur within area	In buffer area only
Macronectes halli Northern Giant Petrel [1061]	Vulnerable	Foraging, feeding or related behaviour likely to occur within area	In buffer area only
<u>Merops ornatus</u> Rainbow Bee-eater [670]		Species or species habitat may occur within area overfly marine area	In feature area
Monarcha melanopsis Black-faced Monarch [609]		Species or species habitat known to occur within area overfly marine area	In feature area
<u>Motacilla flava</u> Yellow Wagtail [644]		Species or species habitat likely to occur within area overfly marine area	In feature area
Myiagra cyanoleuca Satin Flycatcher [612]		Species or species habitat known to occur within area overfly marine area	In feature area
Neophema chrysostoma Blue-winged Parrot [726]		Species or species habitat may occur within area overfly marine area	In feature area
Numenius madagascariensis Eastern Curlew, Far Eastern Curlew [847]	Critically Endangered	Species or species habitat likely to occur within area	In feature area



Pandion haliaetus

Osprey [952]

Species or species In buffer area only habitat known to occur within area

Species or species In feature area habitat likely to occur within area

Scientific Name	Threatened Category	Presence Text	Buffer Status
Phaethon lepturus White-tailed Tropicbird [1014]		Species or species habitat may occur within area	In buffer area only
<u>Rhipidura rufifrons</u> Rufous Fantail [592]		Species or species habitat likely to occur within area overfly marine area	In feature area
Rostratula australis as Rostratula bengha	alensis (sensu lato)		
Australian Painted Snipe [77037]	Endangered	Species or species habitat likely to occur within area overfly marine area	In feature area
Sternula albifrons as Sterna albifrons Little Tern [82849]		Species or species habitat may occur within area	In buffer area only
Symposiachrus trivirgatus as Monarcha t Spectacled Monarch [83946]	<u>rivirgatus</u>	Species or species habitat may occur within area overfly marine area	In feature area
<u>Thalassarche bulleri</u> Buller's Albatross, Pacific Albatross [64460]	Vulnerable	Species or species habitat may occur within area	In buffer area only
Thalassarche bulleri platei as Thalassarc	he sp. nov.		
Northern Buller's Albatross, Pacific Albatross [82273]	Vulnerable	Species or species habitat may occur within area	In buffer area only
Thalassarche carteri Indian Yellow-nosed Albatross [64464]	Vulnerable	Species or species habitat likely to occur within area	In buffer area only
<u>Thalassarche eremita</u> Chatham Albatross [64457]	Endangered	Species or species	In buffer area only

habitat likely to occur within area

Thalassarche impavida

Campbell Albatross, Campbell Blackbrowed Albatross [64459]

Vulnerable

Species or species In buffer area only habitat may occur within area

Scientific Name	Threatened Category	Presence Text	Buffer Status
Thalassarche melanophris Black-browed Albatross [66472]	Vulnerable	Foraging, feeding or related behaviour likely to occur within area	In buffer area only
<u>Thalassarche salvini</u> Salvin's Albatross [64463]	Vulnerable	Species or species habitat likely to occur within area	In buffer area only
<u>Thalassarche steadi</u> White-capped Albatross [64462]	Vulnerable	Species or species habitat likely to occur within area	In buffer area only
<u>Tringa nebularia</u> Common Greenshank, Greenshank [832]		Species or species habitat likely to occur within area overfly marine area	In feature area
Fish			
Acentronura tentaculata Shortpouch Pygmy Pipehorse [66187]		Species or species habitat may occur within area	In buffer area only
Festucalex cinctus Girdled Pipefish [66214]		Species or species habitat may occur within area	In buffer area only
Filicampus tigris Tiger Pipefish [66217]		Species or species habitat may occur within area	In buffer area only
<u>Heraldia nocturna</u> Upside-down Pipefish, Eastern Upside- down Pipefish, Eastern Upside-down Pipefish [66227]		Species or species habitat may occur within area	In buffer area only
<u>Hippichthys penicillus</u> Beady Pipefish, Steep-nosed Pipefish		Species or species	In buffer area only

[66231]

Hippocampus abdominalis

Big-belly Seahorse, Eastern Potbelly Seahorse, New Zealand Potbelly Seahorse [66233]

Hippocampus whitei

White's Seahorse, Crowned Seahorse, Endangered Sydney Seahorse [66240]

habitat may occur within area

Species or species In buffer area only habitat may occur within area

Species or species In but habitat known to occur within area

In buffer area only

Scientific Name	Threatened Category	Presence Text	Buffer Status
Histiogamphelus briggsii Crested Pipefish, Briggs' Crested Pipefish, Briggs' Pipefish [66242]		Species or species habitat may occur within area	In buffer area only
<u>Lissocampus runa</u> Javelin Pipefish [66251]		Species or species habitat may occur within area	In buffer area only
Maroubra perserrata Sawtooth Pipefish [66252]		Species or species habitat may occur within area	In buffer area only
Notiocampus ruber Red Pipefish [66265]		Species or species habitat may occur within area	In buffer area only
Phyllopteryx taeniolatus Common Seadragon, Weedy Seadragon [66268]		Species or species habitat may occur within area	In buffer area only
Solegnathus spinosissimus Spiny Pipehorse, Australian Spiny Pipehorse [66275]		Species or species habitat may occur within area	In buffer area only
Solenostomus cyanopterus Robust Ghostpipefish, Blue-finned Ghost Pipefish, [66183]	t	Species or species habitat may occur within area	In buffer area only
Solenostomus paradoxus Ornate Ghostpipefish, Harlequin Ghost Pipefish, Ornate Ghost Pipefish [66184]		Species or species habitat may occur within area	In buffer area only
Stigmatopora argus Spotted Pipefish, Gulf Pipefish, Peacock Pipefish [66276]		Species or species habitat may occur within area	In buffer area only

Stigmatopora nigra

Widebody Pipefish, Wide-bodied Pipefish, Black Pipefish [66277]

Syngnathoides biaculeatus

Double-end Pipehorse, Double-ended Pipehorse, Alligator Pipefish [66279] Species or species In buffer area only habitat may occur within area

Species or species In buffer area only habitat may occur within area

Scientific Name	Threatened Category	Presence Text	Buffer Status
Trachyrhamphus bicoarctatus Bentstick Pipefish, Bend Stick Pipefish, Short-tailed Pipefish [66280]		Species or species habitat may occur within area	In buffer area only
<u>Urocampus carinirostris</u> Hairy Pipefish [66282]		Species or species habitat may occur within area	In buffer area only
Vanacampus margaritifer Mother-of-pearl Pipefish [66283]		Species or species habitat may occur within area	In buffer area only
Mammal			
Arctocephalus forsteri Long-nosed Fur-seal, New Zealand Fur- seal [20]		Species or species habitat may occur within area	In buffer area only
Arctocephalus pusillus Australian Fur-seal, Australo-African Fur-seal [21]		Species or species habitat may occur within area	In buffer area only
Reptile			
Caretta caretta Loggerhead Turtle [1763]	Endangered	Species or species habitat known to occur within area	In buffer area only
<u>Chelonia mydas</u> Green Turtle [1765]	Vulnerable	Species or species habitat known to occur within area	In buffer area only
Dermochelys coriacea Leatherback Turtle, Leathery Turtle, Luth [1768]	Endangered	Species or species habitat known to occur within area	In buffer area only
Eretmochelys imbricata Hawksbill Turtle [1766]	Vulnerable	Species or species habitat known to	In buffer area only

occur within area

Natator depressus Flatback Turtle [59257]

Vulnerable

Species or species In buffer area only habitat known to occur within area

<u>Pelamis platurus</u>

Yellow-bellied Seasnake [1091]

Species or species In buffer area only habitat may occur within area

Whales and Other Cetaceans		[<u>Re</u>	source Information]
Current Scientific Name	Status	Type of Presence	Buffer Status
Mammal			
<u>Balaenoptera edeni</u> Bryde's Whale [35]		Species or species habitat may occur within area	In buffer area only
Balaenoptera musculus			
Blue Whale [36]	Endangered	Species or species habitat may occur within area	In buffer area only
Caperea marginata Pygmy Right Whale [39]		Foraging, feeding or related behaviour ma occur within area	-
Delphinus delphis Common Dolphin, Short-beaked Common Dolphin [60]		Species or species habitat may occur within area	In buffer area only
Eule de sus sustantis			
Eubalaena australis Southern Right Whale [40]	Endangered	Species or species habitat likely to occur within area	In buffer area only
Lagenorhynchus obscurus			
Dusky Dolphin [43]		Species or species habitat may occur within area	In buffer area only
Megaptera novaeangliae			
Humpback Whale [38]		Species or species habitat known to occur within area	In buffer area only
Sousa sahulensis as Sousa chinensis			
Australian Humpback Dolphin [87942]		Species or species habitat likely to occur within area	In buffer area only

Stenella attenuata

Spotted Dolphin, Pantropical Spotted Dolphin [51]

Tursiops aduncus

Indian Ocean Bottlenose Dolphin, Spotted Bottlenose Dolphin [68418]

<u>Tursiops truncatus s. str.</u> Bottlenose Dolphin [68417] Species or species In buffer area only habitat may occur within area

Species or species In buffer area only habitat likely to occur within area

Species or species In buffer area only habitat may occur within area

Extra Information

EPBC Act Referrals			[Res	ource Information]
Title of referral	Reference	Referral Outcome	Assessment Stat	us Buffer Status
Not controlled action				
<u>Fuel Reduction Proposal Redfield</u> Road, East Killara	2003/1238	Not Controlled Action	Completed	In buffer area only
Improving rabbit biocontrol: releasing another strain of RHDV, sthrn two thirds of Australia	2015/7522	Not Controlled Action	Completed	In feature area
Rehabilitation works of the Coogee Sewer Diversion Submain - Maxwell Avenue, Mar	2004/1683	Not Controlled Action	Completed	In buffer area only
sewage treatmemt plant process and reliability renewals project	2005/2186	Not Controlled Action	Completed	In feature area
Subdivision of Precincts 3 and 12, St Patricks Estate	2004/1925	Not Controlled Action	Completed	In feature area
Referral decision				
<u>Breeding program for Grey Nurse</u> <u>Sharks</u>	2007/3245	Referral Decision	Completed	In buffer area only
Biologically Important Areas				
Scientific Name		Behaviour	Presence	Buffer Status
Dolphins				
Tursiops aduncus Indo-Pacific/Spotted Bottlenose Dolph	in [68418]	Breeding	Likely to occur	In buffer area only



Carcharias taurus

Grey Nurse Shark [64469]

Foraging

Known to occur In buffer area only

Bioregional Assessments			
SubRegion	BioRegion	Website	Buffer Status

SubRegion	BioRegion	Website	Buffer Status
Sydney	Sydney Basin	BA website	In feature area

Caveat

1 PURPOSE

This report is designed to assist in identifying the location of matters of national environmental significance (MNES) and other matters protected by the Environment Protection and Biodiversity Conservation Act 1999 (Cth) (EPBC Act) which may be relevant in determining obligations and requirements under the EPBC Act.

The report contains the mapped locations of:

- World and National Heritage properties;
- Wetlands of International and National Importance;
- Commonwealth and State/Territory reserves;
- distribution of listed threatened, migratory and marine species;
- listed threatened ecological communities; and
- other information that may be useful as an indicator of potential habitat value.

2 DISCLAIMER

This report is not intended to be exhaustive and should only be relied upon as a general guide as mapped data is not available for all species or ecological communities listed under the EPBC Act (see below). Persons seeking to use the information contained in this report to inform the referral of a proposed action under the EPBC Act should consider the limitations noted below and whether additional information is required to determine the existence and location of MNES and other protected matters.

Where data are available to inform the mapping of protected species, the presence type (e.g. known, likely or may occur) that can be determined from the data is indicated in general terms. It is the responsibility of any person using or relying on the information in this report to ensure that it is suitable for the circumstances of any proposed use. The Commonwealth cannot accept responsibility for the consequences of any use of the report or any part thereof. To the maximum extent allowed under governing law, the Commonwealth will not be liable for any loss or damage that may be occasioned directly or indirectly through the use of, or reliance

3 DATA SOURCES

Threatened ecological communities

For threatened ecological communities where the distribution is well known, maps are generated based on information contained in recovery plans, State vegetation maps and remote sensing imagery and other sources. Where threatened ecological community distributions are less well known, existing vegetation maps and point location data are used to produce indicative distribution maps.

Threatened, migratory and marine species

Threatened, migratory and marine species distributions have been discerned through a variety of methods. Where distributions are well known and if time permits, distributions are inferred from either thematic spatial data (i.e. vegetation, soils, geology, elevation, aspect, terrain, etc.) together with point locations and described habitat; or modelled (MAXENT or BIOCLIM habitat modelling) using

Where little information is available for a species or large number of maps are required in a short time-frame, maps are derived either from 0.04 or 0.02 decimal degree cells; by an automated process using polygon capture techniques (static two kilometre grid cells, alpha-hull and convex hull); or captured manually or by using topographic features (national park boundaries, islands, etc.).

In the early stages of the distribution mapping process (1999-early 2000s) distributions were defined by degree blocks, 100K or 250K map sheets to rapidly create distribution maps. More detailed distribution mapping methods are used to update these distributions

4 LIMITATIONS

The following species and ecological communities have not been mapped and do not appear in this report:

- threatened species listed as extinct or considered vagrants;
- some recently listed species and ecological communities;
- some listed migratory and listed marine species, which are not listed as threatened species; and
- migratory species that are very widespread, vagrant, or only occur in Australia in small numbers.

The following groups have been mapped, but may not cover the complete distribution of the species:

listed migratory and/or listed marine seabirds, which are not listed as threatened, have only been mapped for recorded
seals which have only been mapped for breeding sites near the Australian continent

The breeding sites may be important for the protection of the Commonwealth Marine environment.

Refer to the metadata for the feature group (using the Resource Information link) for the currency of the information.

Acknowledgements

This database has been compiled from a range of data sources. The department acknowledges the following custodians who have contributed valuable data and advice:

-Office of Environment and Heritage, New South Wales -Department of Environment and Primary Industries, Victoria -Department of Primary Industries, Parks, Water and Environment, Tasmania -Department of Environment, Water and Natural Resources, South Australia -Department of Land and Resource Management, Northern Territory -Department of Environmental and Heritage Protection, Queensland -Department of Parks and Wildlife, Western Australia -Environment and Planning Directorate, ACT -Birdlife Australia -Australian Bird and Bat Banding Scheme -Australian National Wildlife Collection -Natural history museums of Australia -Museum Victoria -Australian Museum -South Australian Museum -Queensland Museum -Online Zoological Collections of Australian Museums -Queensland Herbarium -National Herbarium of NSW -Royal Botanic Gardens and National Herbarium of Victoria -Tasmanian Herbarium -State Herbarium of South Australia -Northern Territory Herbarium -Western Australian Herbarium -Australian National Herbarium, Canberra -University of New England -Ocean Biogeographic Information System -Australian Government, Department of Defence Forestry Corporation, NSW -Geoscience Australia -CSIRO -Australian Tropical Herbarium, Cairns -eBird Australia -Australian Government – Australian Antarctic Data Centre -Museum and Art Gallery of the Northern Territory -Australian Government National Environmental Science Program

-Australian Institute of Marine Science

-Reef Life Survey Australia

-American Museum of Natural History

-Queen Victoria Museum and Art Gallery, Inveresk, Tasmania

-Tasmanian Museum and Art Gallery, Hobart, Tasmania


-Other groups and individuals

The Department is extremely grateful to the many organisations and individuals who provided expert advice and information on numerous draft distributions.

Please feel free to provide feedback via the Contact Us page.

© Commonwealth of Australia

Department of Agriculture Water and the Environment GPO Box 858 Canberra City ACT 2601 Australia +61 2 6274 1111



EPBC Act Protected Matters Report

This report provides general guidance on matters of national environmental significance and other matters protected by the EPBC Act in the area you have selected. Please see the caveat for interpretation of information provided here.

Report created: 21-Jun-2022

Summary Details Matters of NES Other Matters Protected by the EPBC Act Extra Information Caveat Acknowledgements

Summary

Matters of National Environment Significance

This part of the report summarises the matters of national environmental significance that may occur in, or may relate to, the area you nominated. Further information is available in the detail part of the report, which can be accessed by scrolling or following the links below. If you are proposing to undertake an activity that may have a significant impact on one or more matters of national environmental significance then you should consider the Administrative Guidelines on Significance.

World Heritage Properties:	None
National Heritage Places:	None
Wetlands of International Importance (Ramsar	None
Great Barrier Reef Marine Park:	None
Commonwealth Marine Area:	None
Listed Threatened Ecological Communities:	5
Listed Threatened Species:	89
Listed Migratory Species:	62

Other Matters Protected by the EPBC Act

This part of the report summarises other matters protected under the Act that may relate to the area you nominated. Approval may be required for a proposed activity that significantly affects the environment on Commonwealth land, when the action is outside the Commonwealth land, or the environment anywhere when the action is taken on Commonwealth land. Approval may also be required for the Commonwealth or Commonwealth agencies proposing to take an action that is likely to have a significant impact on the

The EPBC Act protects the environment on Commonwealth land, the environment from the actions taken on Commonwealth land, and the environment from actions taken by Commonwealth agencies. As heritage values of a place are part of the 'environment', these aspects of the EPBC Act protect the Commonwealth Heritage values of a Commonwealth Heritage place. Information on the new heritage laws can be found at http://www.environment.gov.au/heritage

A <u>permit</u> may be required for activities in or on a Commonwealth area that may affect a member of a listed threatened species or ecological community, a member of a listed migratory species, whales and other cetaceans, or a member of a listed marine species.

Commonwealth Lands:	4
Commonwealth Heritage Places:	None
Listed Marine Species:	80
Whales and Other Cetaceans:	14
Critical Habitats:	None
Commonwealth Reserves Terrestrial:	None
Australian Marine Parks:	None
Habitat Critical to the Survival of Marine Turtles:	None

Extra Information

This part of the report provides information that may also be relevant to the area you have

State and Territory Reserves:	1
Regional Forest Agreements:	None
Nationally Important Wetlands:	None
EPBC Act Referrals:	5
Key Ecological Features (Marine):	None
Biologically Important Areas:	3
Bioregional Assessments:	1
Geological and Bioregional Assessments:	None

Details

Matters of National Environmental Significance

Listed Threatened Ecological Communities

[Resource Information]

For threatened ecological communities where the distribution is well known, maps are derived from recovery plans, State vegetation maps, remote sensing imagery and other sources. Where threatened ecological community distributions are less well known, existing vegetation maps and point location data are used to produce indicative distribution maps.

Status of Vulnerable, Disallowed and Ineligible are not MNES under the EPBC Act.

Community Name	Threatened Category	Presence Text	Buffer Status
Coastal Swamp Oak (Casuarina glauca) Forest of New South Wales and South East Queensland ecological community	Endangered	Community likely to occur within area	In feature area
Coastal Swamp Sclerophyll Forest of New South Wales and South East Queensland	Endangered	Community known to occur within area	In feature area
Coastal Upland Swamps in the Sydney Basin Bioregion	Endangered	Community may occu within area	Irln feature area
Eastern Suburbs Banksia Scrub of the Sydney Region	Critically Endangered	Community may occu within area	Irln feature area
River-flat eucalypt forest on coastal floodplains of southern New South Wales and eastern Victoria	Critically Endangered	Community likely to occur within area	In feature area

Listed Threatened Species		[Re	source Information]
Status of Conservation Dependent and Number is the current name ID.	Extinct are not MNES und	er the EPBC Act.	
Scientific Name	Threatened Category	Presence Text	Buffer Status
BIRD			
Anthochaera phrygia			
Regent Honeyeater [82338]	Critically Endangered	Species or species habitat known to occur within area	In feature area
<u>Botaurus poiciloptilus</u> Australasian Bittern [1001]	Endangered	Species or species	In feature area

habitat known to occur within area

Calidris canutus

Red Knot, Knot [855]

Endangered

Species or species In feature area habitat known to occur within area

Scientific Name	Threatened Category	Presence Text	Buffer Status
<u>Calidris ferruginea</u> Curlew Sandpiper [856]	Critically Endangered	Species or species habitat likely to occur within area	In feature area
<u>Callocephalon fimbriatum</u> Gang-gang Cockatoo [768]	Endangered	Species or species habitat known to occur within area	In feature area
Charadrius leschenaultii Greater Sand Plover, Large Sand Plover [877]	Vulnerable	Species or species habitat likely to occur within area	In feature area
Dasyornis brachypterus Eastern Bristlebird [533]	Endangered	Species or species habitat may occur within area	In feature area
Diomedea antipodensis Antipodean Albatross [64458]	Vulnerable	Foraging, feeding or related behaviour likely to occur within area	In buffer area only
Diomedea antipodensis gibsoni Gibson's Albatross [82270]	Vulnerable	Foraging, feeding or related behaviour likely to occur within area	In buffer area only
Diomedea epomophora Southern Royal Albatross [89221]	Vulnerable	Foraging, feeding or related behaviour likely to occur within area	In buffer area only
Diomedea exulans Wandering Albatross [89223]	Vulnerable	Foraging, feeding or related behaviour likely to occur within area	In buffer area only

Diomedea sanfordi

Northern Royal Albatross [64456]

Endangered

Species or species In buffer area only habitat may occur within area

Falco hypoleucos Grey Falcon [929]

Vulnerable

Species or species In feature area habitat may occur within area

Scientific Name	Threatened Category	Presence Text	Buffer Status
Fregetta grallaria grallaria White-bellied Storm-Petrel (Tasman Sea), White-bellied Storm-Petrel	Vulnerable	Species or species habitat likely to occur	In buffer area only
(Australasian) [64438]		within area	
<u>Grantiella picta</u> Painted Honeyeater [470]	Vulnerable	Species or species habitat likely to occur within area	In feature area
Hirundapus caudacutus White-throated Needletail [682]	Vulnerable	Species or species habitat known to occur within area	In feature area
Lathamus discolor Swift Parrot [744]	Critically Endangered	Species or species habitat known to occur within area	In feature area
<u>Limosa lapponica baueri</u> Nunivak Bar-tailed Godwit, Western Alaskan Bar-tailed Godwit [86380]	Vulnerable	Species or species habitat known to occur within area	In feature area
Macronectes giganteus Southern Giant-Petrel, Southern Giant Petrel [1060]	Endangered	Species or species habitat may occur within area	In buffer area only
Macronectes halli Northern Giant Petrel [1061]	Vulnerable	Foraging, feeding or related behaviour likely to occur within area	In buffer area only
Numenius madagascariensis Eastern Curlew, Far Eastern Curlew [847]	Critically Endangered	Species or species habitat likely to occur within area	In feature area
Pachyptila turtur subantarctica Fairy Prion (southern) [64445]	Vulnerable	Species or species habitat known to occur within area	In feature area

Phoebetria fusca			
Sooty Albatross [1075]	Vulnerable	Species or species habitat may occur within area	In buffer area only
Pterodroma leucoptera leucoptera			
Gould's Petrel, Australian Gould's Petrel [26033]	Endangered	Species or species habitat may occur within area	In buffer area only

Scientific Name	Threatened Category	Presence Text	Buffer Status
Pterodroma neglecta neglecta	0,		
Kermadec Petrel (western) [64450]	Vulnerable	Foraging, feeding or related behaviour may occur within area	In buffer area only y
Pycnoptilus floccosus Pilotbird [525]	Vulnerable	Species or species habitat may occur within area	In feature area
Rostratula australis Australian Painted Snipe [77037]	Endangered	Species or species habitat known to occur within area	In feature area
<u>Sternula nereis nereis</u> Australian Fairy Tern [82950]	Vulnerable	Breeding likely to occur within area	In feature area
<u>Thalassarche bulleri</u> Buller's Albatross, Pacific Albatross [64460]	Vulnerable	Species or species habitat may occur within area	In buffer area only
<u>Thalassarche bulleri platei</u> Northern Buller's Albatross, Pacific Albatross [82273]	Vulnerable	Species or species habitat may occur within area	In buffer area only
<u>Thalassarche carteri</u> Indian Yellow-nosed Albatross [64464]	Vulnerable	Species or species habitat likely to occur within area	In buffer area only
<u>Thalassarche cauta</u> Shy Albatross [89224]	Endangered	Foraging, feeding or related behaviour likely to occur within area	In buffer area only
<u>Thalassarche eremita</u> Chatham Albatross [64457]	Endangered	Foraging, feeding or related behaviour likely to occur within	In buffer area only

area

Thalassarche impavida

Campbell Albatross, Campbell Black- Vulnerable browed Albatross [64459]

Species or species In buffer area only habitat may occur within area

<u>Thalassarche melanophris</u> Black-browed Albatross [66472]

Vulnerable

Foraging, feeding or In buffer area only related behaviour likely to occur within area

Scientific Name	Threatened Category	Presence Text	Buffer Status
<u>Thalassarche salvini</u> Salvin's Albatross [64463]	Vulnerable	Foraging, feeding or related behaviour likely to occur within area	In buffer area only
Thalassarche steadi White-capped Albatross [64462]	Vulnerable	Foraging, feeding or related behaviour known to occur within area	
FISH			
Epinephelus daemelii Black Rockcod, Black Cod, Saddled Rockcod [68449]	Vulnerable	Species or species habitat likely to occur within area	In buffer area only
Hippocampus whitei White's Seahorse, Crowned Seahorse, Sydney Seahorse [66240]	Endangered	Species or species habitat likely to occur within area	In buffer area only
Macquaria australasica Macquarie Perch [66632]	Endangered	Species or species habitat may occur within area	In feature area
Prototroctes maraena Australian Grayling [26179]	Vulnerable	Species or species habitat likely to occur within area	In buffer area only
<u>Seriolella brama</u> Blue Warehou [69374]	Conservation Dependent	Species or species habitat known to occur within area	In buffer area only
<u>Thunnus maccoyii</u> Southern Bluefin Tuna [69402]	Conservation Dependent	Species or species habitat likely to occur within area	In buffer area only

FROG Heleioporus australiacus

Giant Burrowing Frog [1973]

Vulnerable

Species or species habitat known to In feature area occur within area

Litoria aurea

Green and Golden Bell Frog [1870]

Vulnerable

Species or species In feature area habitat likely to occur within area

Scientific Name	Threatened Category	Presence Text	Buffer Status
<u>Mixophyes balbus</u>			
Stuttering Frog, Southern Barred Frog (in Victoria) [1942]	Vulnerable	Species or species habitat may occur within area	In feature area
MAMMAL			
Balaenoptera musculus			
Blue Whale [36]	Endangered	Species or species habitat may occur within area	In buffer area only
Chalinolobus dwyeri			
Large-eared Pied Bat, Large Pied Bat [183]	Vulnerable	Species or species habitat known to occur within area	In feature area
Dasyurus maculatus maculatus (SE mair	nland population)		
Spot-tailed Quoll, Spotted-tail Quoll, Tiger Quoll (southeastern mainland population) [75184]	Endangered	Species or species habitat known to occur within area	In feature area
Eubalaena australis			
Southern Right Whale [40]	Endangered	Species or species habitat likely to occur within area	
Isoodon obesulus obesulus			
Southern Brown Bandicoot (eastern), Southern Brown Bandicoot (south- eastern) [68050]	Endangered	Species or species habitat known to occur within area	In feature area
Petauroides volans			
Greater Glider [254]	Vulnerable	Species or species habitat likely to occur within area	In feature area
Petaurus australis australis			
Yellow-bellied Glider (south-eastern) [87600]	Vulnerable	Species or species habitat likely to occur within area	In feature area
Petrogale penicillata			
Brush-tailed Rock-wallaby [225]	Vulnerable	Species or species habitat likely to occur within area	In feature area

Phascolarctos cinereus (combined populations of Qld, NSW and the ACT)

Koala (combined populations of Queensland, New South Wales and the Australian Capital Territory) [85104]

Species or species In feature area habitat known to occur within area

Pseudomys novaehollandiae New Holland Mouse, Pookila [96]

Vulnerable

Endangered

Species or species In feature area habitat likely to occur within area

Scientific Name	Threatened Category	Presence Text	Buffer Status
Pteropus poliocephalus Grey-headed Flying-fox [186] PLANT	Vulnerable	Roosting known to occur within area	In feature area
<u>Acacia bynoeana</u>			
Bynoe's Wattle, Tiny Wattle [8575]	Vulnerable	Species or species habitat may occur within area	In feature area
Acacia terminalis subsp. terminalis MS			
Sunshine Wattle (Sydney region) [88882]	Endangered	Species or species habitat likely to occur within area	In feature area
Asterolasia elegans			
[56780]	Endangered	Species or species habitat likely to occur within area	In feature area
Caladenia tessellata			
Thick-lipped Spider-orchid, Daddy Long- legs [2119]	Vulnerable	Species or species habitat likely to occur within area	In feature area
Cryptostylis hunteriana			
Leafless Tongue-orchid [19533]	Vulnerable	Species or species habitat likely to occur within area	In feature area
Cynanchum elegans			
White-flowered Wax Plant [12533]	Endangered	Species or species habitat likely to occur within area	In buffer area only
Eucalyptus camfieldii			
Camfield's Stringybark [15460]	Vulnerable	Species or species habitat likely to occur within area	In feature area
<u>Genoplesium baueri</u>			
Yellow Gnat-orchid, Bauer's Midge Orchid, Brittle Midge Orchid [7528]	Endangered	Species or species habitat likely to occur within area	In feature area



Vulnerable

Species or species In feature area habitat likely to occur within area

Melaleuca biconvexa Biconvex Paperbark [5583]

Vulnerable

Species or species In feature area habitat may occur within area

Scientific Name	Threatened Category	Presence Text	Buffer Status
Melaleuca deanei			
Deane's Melaleuca [5818]	Vulnerable	Species or species habitat likely to occur within area	In feature area
Persicaria elatior			
Knotweed, Tall Knotweed [5831]	Vulnerable	Species or species habitat may occur within area	In feature area
Persoonia hirsuta			
Hairy Geebung, Hairy Persoonia [19006]	Endangered	Species or species habitat likely to occur within area	In feature area
Pimelea curviflora var. curviflora			
[4182]	Vulnerable	Species or species habitat likely to occur within area	In feature area
Prostanthera densa			
Villous Mintbush [12233]	Vulnerable	Species or species habitat known to occur within area	In feature area
Prostanthera junonis			
Somersby Mintbush [64960]	Endangered	Species or species habitat may occur within area	In buffer area only
Rhizanthella slateri			
Eastern Underground Orchid [11768]	Endangered	Species or species habitat may occur within area	In feature area
Rhodamnia rubescens			
Scrub Turpentine, Brown Malletwood [15763]	Critically Endangered	Species or species habitat likely to occur within area	In feature area
Rhodomyrtus psidioides			
Native Guava [19162]	Critically Endangered	Species or species habitat likely to occur within area	In feature area

Syzygium paniculatum

Magenta Lilly Pilly, Magenta Cherry, Vulnerable Daguba, Scrub Cherry, Creek Lilly Pilly, Brush Cherry [20307]

Thesium australe

Austral Toadflax, Toadflax [15202]

Vulnerable

Species or species habitat known to occur within area

In feature area

Species or species In feature area habitat may occur within area



Scientific Name	Threatened Category	Presence Text	Buffer Status
Caretta caretta Loggerhead Turtle [1763]	Endangered	Species or species habitat known to occur within area	In buffer area only
<u>Chelonia mydas</u> Green Turtle [1765]	Vulnerable	Species or species habitat known to occur within area	In buffer area only
Dermochelys coriacea Leatherback Turtle, Leathery Turtle, Luth [1768]	Endangered	Species or species habitat known to occur within area	In buffer area only
Eretmochelys imbricata Hawksbill Turtle [1766]	Vulnerable	Species or species habitat known to occur within area	In buffer area only
Hoplocephalus bungaroides Broad-headed Snake [1182]	Vulnerable	Species or species habitat likely to occur within area	In feature area
<u>Natator depressus</u> Flatback Turtle [59257]	Vulnerable	Species or species habitat known to occur within area	In buffer area only
SHARK			
Carcharias taurus (east coast population) Grey Nurse Shark (east coast population) [68751]	Critically Endangered	Species or species habitat known to occur within area	In buffer area only
Carcharodon carcharias White Shark, Great White Shark [64470]	Vulnerable	Species or species habitat known to occur within area	In buffer area only
<u>Rhincodon typus</u> Whale Shark [66680]	Vulnerable	Species or species habitat may occur within area	In buffer area only

Sphyrna lewini

Scalloped Hammerhead [85267]

Conservation Dependent Species or species In buffer area only habitat likely to occur within area

SNAIL

Meridolum maryae

Maroubra Woodland Snail, Maroubra Land Snail [89884] Endangered

Species or species In buffer area only habitat likely to occur within area

Listed Migratory Species		[Res	source Information]
Scientific Name	Threatened Category	Presence Text	Buffer Status
Migratory Marine Birds			
Anous stolidus			
Common Noddy [825]		Species or species habitat likely to occur within area	In feature area
Apus pacificus			
Fork-tailed Swift [678]		Species or species habitat likely to occur within area	In feature area
Ardenna carneipes			
Flesh-footed Shearwater, Fleshy-footed Shearwater [82404]		Foraging, feeding or related behaviour likely to occur within area	In buffer area only
Ardenna grisea			
Sooty Shearwater [82651]		Species or species habitat likely to occur within area	In buffer area only
Calonectris leucomelas			
Streaked Shearwater [1077]		Species or species habitat known to occur within area	In buffer area only
Diomedea antipodensis			
Antipodean Albatross [64458]	Vulnerable	Foraging, feeding or related behaviour likely to occur within area	In buffer area only
Diomedea epomophora			
Southern Royal Albatross [89221]	Vulnerable	Foraging, feeding or related behaviour likely to occur within area	In buffer area only
Diomedea exulans			
Wandering Albatross [89223]	Vulnerable	Foraging, feeding or related behaviour likely to occur within area	In buffer area only

Diomedea sanfordi

Northern Royal Albatross [64456]

Endangered

Species or species In buffer area only habitat may occur within area

Fregata ariel Lesser Frigatebird, Least Frigatebird [1012]

Species or species In buffer area only habitat likely to occur within area

Scientific Name	Threatened Category	Presence Text	Buffer Status
Fregata minor Great Frigatebird, Greater Frigatebird [1013]		Species or species habitat may occur within area	In buffer area only
Macronectes giganteus Southern Giant-Petrel, Southern Giant Petrel [1060]	Endangered	Species or species habitat may occur within area	In buffer area only
Macronectes halli Northern Giant Petrel [1061]	Vulnerable	Foraging, feeding or related behaviour likely to occur within area	In buffer area only
Phaethon lepturus White-tailed Tropicbird [1014]		Species or species habitat may occur within area	In buffer area only
Phoebetria fusca Sooty Albatross [1075]	Vulnerable	Species or species habitat may occur within area	In buffer area only
Sternula albifrons Little Tern [82849]		Species or species habitat may occur within area	In buffer area only
<u>Thalassarche bulleri</u> Buller's Albatross, Pacific Albatross [64460]	Vulnerable	Species or species habitat may occur within area	In buffer area only
Thalassarche carteri Indian Yellow-nosed Albatross [64464]	Vulnerable	Species or species habitat likely to occur within area	In buffer area only
<u>Thalassarche cauta</u> Shy Albatross [89224]	Endangered	Foraging, feeding or related behaviour likely to occur within	In buffer area only

area

Thalassarche eremita Chatham Albatross [64457]

Endangered

Foraging, feeding or In buffer area only related behaviour likely to occur within area

Thalassarche impavida

Campbell Albatross, Campbell Blackbrowed Albatross [64459] Vulnerable

Species or species In buffer area only habitat may occur within area

Scientific Name	Threatened Category	Presence Text	Buffer Status
Thalassarche melanophris Black-browed Albatross [66472]	Vulnerable	Foraging, feeding or related behaviour likely to occur within area	In buffer area only
<u>Thalassarche salvini</u> Salvin's Albatross [64463]	Vulnerable	Foraging, feeding or related behaviour likely to occur within area	In buffer area only
Thalassarche steadi White-capped Albatross [64462]	Vulnerable	Foraging, feeding or related behaviour known to occur within area	In buffer area only
Migratory Marine Species			
Balaenoptera edeni Bryde's Whale [35]		Species or species habitat may occur within area	In buffer area only
Balaenoptera musculus Blue Whale [36]	Endangered	Species or species habitat may occur within area	In buffer area only
Caperea marginata Pygmy Right Whale [39]		Foraging, feeding or related behaviour may occur within area	In buffer area only y
Carcharhinus longimanus Oceanic Whitetip Shark [84108]		Species or species habitat may occur within area	In buffer area only
Carcharodon carcharias White Shark, Great White Shark [64470]	Vulnerable	Species or species habitat known to occur within area	In buffer area only

Caretta caretta

Loggerhead Turtle [1763]

Endangered

Species or species habitat known to occur within area

In buffer area only

Chelonia mydas Green Turtle [1765]

Vulnerable

Species or species In buffer area only habitat known to occur within area

Scientific Name	Threatened Category	Presence Text	Buffer Status
Dermochelys coriacea Leatherback Turtle, Leathery Turtle, Luth [1768]	Endangered	Species or species habitat known to occur within area	In buffer area only
Dugong dugon Dugong [28]		Species or species habitat may occur within area	In buffer area only
Eretmochelys imbricata Hawksbill Turtle [1766]	Vulnerable	Species or species habitat known to occur within area	In buffer area only
Eubalaena australis as Balaena glacialis Southern Right Whale [40]	<u>australis</u> Endangered	Species or species habitat likely to occur within area	In buffer area only
Lagenorhynchus obscurus Dusky Dolphin [43]		Species or species habitat may occur within area	In buffer area only
Lamna nasus Porbeagle, Mackerel Shark [83288]		Species or species habitat likely to occur within area	In buffer area only
Megaptera novaeangliae Humpback Whale [38]		Species or species habitat known to occur within area	In buffer area only
Mobula alfredi as Manta alfredi Reef Manta Ray, Coastal Manta Ray [90033]		Species or species habitat may occur within area	In buffer area only
Mobula birostris as Manta birostris Giant Manta Ray [90034]		Species or species habitat may occur within area	In buffer area only

Natator depressus

Flatback Turtle [59257]

Vulnerable

Species or species habitat known to occur within area

In buffer area only

<u>Orcinus orca</u> Killer Whale, Orca [46]

Species or species In buffer area only habitat may occur within area

Scientific Name	Threatened Category	Presence Text	Buffer Status
<u>Rhincodon typus</u> Whale Shark [66680]	Vulnerable	Species or species habitat may occur within area	In buffer area only
Sousa sahulensis as Sousa chinensis Australian Humpback Dolphin [87942]		Species or species habitat likely to occur within area	In buffer area only
Migratory Terrestrial Species			
<u>Cuculus optatus</u> Oriental Cuckoo, Horsfield's Cuckoo [86651]		Species or species habitat may occur within area	In feature area
Hirundapus caudacutus White-throated Needletail [682]	Vulnerable	Species or species habitat known to occur within area	In feature area
Monarcha melanopsis Black-faced Monarch [609]		Species or species habitat known to occur within area	In feature area
<u>Motacilla flava</u> Yellow Wagtail [644]		Species or species habitat likely to occur within area	In feature area
Myiagra cyanoleuca Satin Flycatcher [612]		Species or species habitat known to occur within area	In feature area
<u>Rhipidura rufifrons</u> Rufous Fantail [592]		Species or species habitat known to occur within area	In feature area
Symposiachrus trivirgatus as Monarcha (Spectacled Monarch [83946]	trivirgatus	Species or species habitat may occur within area	In feature area

Migratory Wetlands Species

Actitis hypoleucos

Common Sandpiper [59309]

Calidris acuminata Sharp-tailed Sandpiper [874] Species or species habitat likely to occur within area In feature area

Species or species habitat known to In feature area occur within area

Scientific Name	Threatened Category	Presence Text	Buffer Status
<u>Calidris canutus</u> Red Knot, Knot [855]	Endangered	Species or species habitat known to occur within area	In feature area
<u>Calidris ferruginea</u> Curlew Sandpiper [856]	Critically Endangered	Species or species habitat likely to occur within area	In feature area
<u>Calidris melanotos</u> Pectoral Sandpiper [858]		Species or species habitat may occur within area	In feature area
<u>Charadrius leschenaultii</u> Greater Sand Plover, Large Sand Plover [877]	Vulnerable	Species or species habitat likely to occur within area	In feature area
<u>Gallinago hardwickii</u> Latham's Snipe, Japanese Snipe [863]		Species or species habitat known to occur within area	In feature area
Limosa Iapponica Bar-tailed Godwit [844]		Species or species habitat known to occur within area	In feature area
Numenius madagascariensis Eastern Curlew, Far Eastern Curlew [847]	Critically Endangered	Species or species habitat likely to occur within area	In feature area
Pandion haliaetus Osprey [952]		Species or species habitat known to occur within area	In feature area
<u>Tringa nebularia</u> Common Greenshank, Greenshank [832]		Species or species habitat likely to occur within area	In feature area

Other Matters Protected by the EPBC Act

Commonwealth Lands

[Resource Information]

The Commonwealth area listed below may indicate the presence of Commonwealth land in this vicinity. Due to the unreliability of the data source, all proposals should be checked as to whether it impacts on a Commonwealth area, before making a definitive decision. Contact the State or Territory government land department for further information.

Commonwealth Land Name State Buffer Status
Communications, Information Technology and the Arts - Australian Postal Corporation

StateBuffer Status6525]NSWIn buffer area only
Teletra Corporation Limited
- Telstra Corporation Limited Commission [13226]NSW In buffer area only
Commission [13225]NSW In buffer area only
NSW In buffer area only
[Resource Information]
Category Presence Text Buffer Status
Species or species In feature area habitat likely to occur within area
Species or species In feature area habitat likely to occur within area
Species or species In feature area habitat likely to occur within area overfly marine area
Foraging, feeding or In buffer area only related behaviour likely to occur within area
Species or species In buffer area only habitat likely to occur within area
S S

Bubulcus ibis as Ardea ibis

Cattle Egret [66521]

Calidris acuminata Sharp-tailed Sandpiper [874] Species or species habitat may occur within area overfly marine area

In feature area

Species or species In feature area habitat known to occur within area

Scientific Name	Threatened Category	Presence Text	Buffer Status
<u>Calidris canutus</u> Red Knot, Knot [855]	Endangered	Species or species habitat known to occur within area overfly marine area	In feature area
Calidris ferruginea Curlew Sandpiper [856]	Critically Endangered	Species or species habitat likely to occur within area overfly marine area	In feature area
Calidris melanotos Pectoral Sandpiper [858]		Species or species habitat may occur within area overfly marine area	In feature area
Calonectris leucomelas Streaked Shearwater [1077]		Species or species habitat known to occur within area	In buffer area only
Charadrius leschenaultii Greater Sand Plover, Large Sand Plover [877]	Vulnerable	Species or species habitat likely to occur within area	In feature area
Diomedea antipodensis Antipodean Albatross [64458]	Vulnerable	Foraging, feeding or related behaviour likely to occur within area	In buffer area only
Diomedea antipodensis gibsoni as Diomedea Gibson's Albatross [82270]	<u>edea gibsoni</u> Vulnerable	Foraging, feeding or related behaviour likely to occur within area	In buffer area only
Diomedea epomophora Southern Royal Albatross [89221]	Vulnerable	Foraging, feeding or related behaviour likely to occur within area	In buffer area only

Diomedea exulans

Wandering Albatross [89223]

Vulnerable

Foraging, feeding or In buffer area only related behaviour likely to occur within area

Diomedea sanfordi

Northern Royal Albatross [64456]

Endangered

Species or species habitat may occur within area In buffer area only

Scientific Name	Threatened Category	Presence Text	Buffer Status
Fregata ariel Lesser Frigatebird, Least Frigatebird [1012]		Species or species habitat likely to occur within area	In buffer area only
<u>Fregata minor</u> Great Frigatebird, Greater Frigatebird [1013]		Species or species habitat may occur	In buffer area only
<u>Gallinago hardwickii</u> Latham's Snipe, Japanese Snipe [863]		within area Species or species	In feature area
Latham's Onpe, Japanese Onpe [003]		habitat known to occur within area overfly marine area	in leature area
Haliaeetus leucogaster White-bellied Sea-Eagle [943]		Species or species habitat known to occur within area	In feature area
Hirundapus caudacutus White-throated Needletail [682]	Vulnerable	Species or species habitat known to occur within area overfly marine area	In feature area
Lathamus discolor Swift Parrot [744]	Critically Endangered	Species or species habitat known to occur within area overfly marine area	In feature area
Limosa lapponica Bar-tailed Godwit [844]		Species or species habitat known to occur within area	In feature area
Macronectes giganteus Southern Giant-Petrel, Southern Giant Petrel [1060]	Endangered	Species or species habitat may occur within area	In buffer area only
Macronectes halli Northern Giant Petrel [1061]	Vulnerable	Foraging, feeding or	In buffer area only

related behaviour likely to occur within area

Species or species In feature area habitat may occur within area overfly marine area

Merops ornatus

Rainbow Bee-eater [670]

Scientific Name	Threatened Category	Presence Text	Buffer Status
Monarcha melanopsis Black-faced Monarch [609]		Species or species habitat known to occur within area overfly marine area	In feature area
<u>Motacilla flava</u> Yellow Wagtail [644]		Species or species habitat likely to occur within area overfly marine area	In feature area
Myiagra cyanoleuca Satin Flycatcher [612]		Species or species habitat known to occur within area overfly marine area	In feature area
Neophema chrysostoma Blue-winged Parrot [726]		Species or species habitat may occur within area overfly marine area	In feature area
Numenius madagascariensis Eastern Curlew, Far Eastern Curlew [847]	Critically Endangered	Species or species habitat likely to occur within area	In feature area
Pachyptila turtur Fairy Prion [1066]		Species or species habitat known to occur within area	In feature area
Pandion haliaetus Osprey [952]		Species or species habitat known to occur within area	In feature area
Phaethon lepturus White-tailed Tropicbird [1014]		Species or species habitat may occur within area	In buffer area only

Phoebetria fusca

Sooty Albatross [1075]

Vulnerable

Species or species In buffer area only habitat may occur within area

Species or species In feature area habitat known to occur within area overfly marine area

<u>Rhipidura rufifrons</u> Rufous Fantail [592]

Scientific Name	Threatened Category	Presence Text	Buffer Status
Rostratula australis as Rostratula bengha	<u>alensis (sensu lato)</u>		
Australian Painted Snipe [77037]	Endangered	Species or species habitat known to occur within area overfly marine area	In feature area
Sternula albifrons as Sterna albifrons Little Tern [82849]		Species or species habitat may occur within area	In buffer area only
Symposiachrus trivirgatus as Monarcha t	rivirgatus		
Spectacled Monarch [83946]		Species or species habitat may occur within area overfly marine area	In feature area
Thalassarche bulleri			
Buller's Albatross, Pacific Albatross [64460]	Vulnerable	Species or species habitat may occur within area	In buffer area only
Thelesserels bulleri platei es Thelesser			
<u>Thalassarche bulleri platei as Thalassarc</u> Northern Buller's Albatross, Pacific Albatross [82273]	Vulnerable	Species or species habitat may occur within area	In buffer area only
Thalassarche carteri			
Indian Yellow-nosed Albatross [64464]	Vulnerable	Species or species habitat likely to occur within area	In buffer area only
Thalassarche cauta			
Shy Albatross [89224]	Endangered	Foraging, feeding or related behaviour likely to occur within area	In buffer area only
Thalassarche eremita			
Chatham Albatross [64457]	Endangered	Foraging, feeding or related behaviour likely to occur within area	In buffer area only

Thalassarche impavida

Campbell Albatross, Campbell Black- Vulnerable browed Albatross [64459]

Species or species In buffer area only habitat may occur within area

<u>Thalassarche melanophris</u> Black-browed Albatross [66472]

Vulnerable

Foraging, feeding or In buffer area only related behaviour likely to occur within area

Scientific Name	Threatened Category	Presence Text	Buffer Status
<u>Thalassarche salvini</u> Salvin's Albatross [64463]	Vulnerable	Foraging, feeding or related behaviour likely to occur within area	In buffer area only
Thalassarche steadi White-capped Albatross [64462]	Vulnerable	Foraging, feeding or related behaviour known to occur within area	-
<u>Tringa nebularia</u> Common Greenshank, Greenshank [832]		Species or species habitat likely to occur within area overfly marine area	In feature area
Fish			
Acentronura tentaculata Shortpouch Pygmy Pipehorse [66187]		Species or species habitat may occur within area	In buffer area only
Festucalex cinctus Girdled Pipefish [66214]		Species or species habitat may occur within area	In buffer area only
Filicampus tigris Tiger Pipefish [66217]		Species or species habitat may occur within area	In buffer area only
<u>Heraldia nocturna</u> Upside-down Pipefish, Eastern Upside- down Pipefish, Eastern Upside-down Pipefish [66227]		Species or species habitat may occur within area	In buffer area only
<u>Hippichthys penicillus</u> Beady Pipefish, Steep-nosed Pipefish [66231]		Species or species habitat may occur within area	In buffer area only

Hippocampus abdominalis

Big-belly Seahorse, Eastern Potbelly Seahorse, New Zealand Potbelly Seahorse [66233]

Hippocampus whitei

White's Seahorse, Crowned Seahorse, Endangered Sydney Seahorse [66240]

Species or species In buffer area only habitat may occur within area

Species or species In buffer area only habitat likely to occur within area

Scientific Name	Threatened Category	Presence Text	Buffer Status
Histiogamphelus briggsii Crested Pipefish, Briggs' Crested Pipefish, Briggs' Pipefish [66242]		Species or species habitat may occur within area	In buffer area only
<u>Lissocampus runa</u> Javelin Pipefish [66251]		Species or species habitat may occur within area	In buffer area only
Maroubra perserrata Sawtooth Pipefish [66252]		Species or species habitat may occur within area	In buffer area only
Notiocampus ruber Red Pipefish [66265]		Species or species habitat may occur within area	In buffer area only
Phyllopteryx taeniolatus Common Seadragon, Weedy Seadragon [66268]		Species or species habitat may occur within area	In buffer area only
Solegnathus spinosissimus Spiny Pipehorse, Australian Spiny Pipehorse [66275]		Species or species habitat may occur within area	In buffer area only
Solenostomus cyanopterus Robust Ghostpipefish, Blue-finned Ghost Pipefish, [66183]	t	Species or species habitat may occur within area	In buffer area only
Solenostomus paradoxus Ornate Ghostpipefish, Harlequin Ghost Pipefish, Ornate Ghost Pipefish [66184]		Species or species habitat may occur within area	In buffer area only
Stigmatopora argus Spotted Pipefish, Gulf Pipefish, Peacock Pipefish [66276]		Species or species habitat may occur within area	In buffer area only

Stigmatopora nigra

Widebody Pipefish, Wide-bodied Pipefish, Black Pipefish [66277]

Syngnathoides biaculeatus

Double-end Pipehorse, Double-ended Pipehorse, Alligator Pipefish [66279] Species or species In buffer area only habitat may occur within area

Species or species In buffer area only habitat may occur within area

Scientific Name	Threatened Category	Presence Text	Buffer Status
Trachyrhamphus bicoarctatus			
Bentstick Pipefish, Bend Stick Pipefish, Short-tailed Pipefish [66280]		Species or species habitat may occur within area	In buffer area only
Urocampus carinirostris			
Hairy Pipefish [66282]		Species or species habitat may occur within area	In buffer area only
Vanacampus margaritifer			
Mother-of-pearl Pipefish [66283]		Species or species habitat may occur within area	In buffer area only
Mammal			
Arctocephalus forsteri			
Long-nosed Fur-seal, New Zealand Fur- seal [20]		Species or species habitat may occur within area	In buffer area only
Arctocephalus pusillus			
Australian Fur-seal, Australo-African Fur-seal [21]		Species or species habitat may occur within area	In buffer area only
Dugong dugon			
Dugong [28]		Species or species habitat may occur within area	In buffer area only
Reptile			
Caretta caretta			
Loggerhead Turtle [1763]	Endangered	Species or species habitat known to occur within area	In buffer area only
<u>Chelonia mydas</u>			
Green Turtle [1765]	Vulnerable	Species or species habitat known to occur within area	In buffer area only
Dermochelys coriacea			
Leatherback Turtle, Leathery Turtle, Luth [1768]	Endangered	Species or species habitat known to	In buffer area only

[1700]

occur within area

Eretmochelys imbricata Hawksbill Turtle [1766]

Vulnerable

Species or species In buffer area only habitat known to occur within area

Natator depressus Flatback Turtle [59257]

Vulnerable

Species or species In buffer area only habitat known to occur within area

Scientific Name	Threatened Category	Presence Text	Buffer Status
Pelamis platurus Yellow-bellied Seasnake [1091]		Species or species habitat may occur within area	In buffer area only

Whales and Other Cetaceans		[<u>Re</u>	source Information]
Current Scientific Name	Status	Type of Presence	Buffer Status
Mammal			
Balaenoptera acutorostrata Minke Whale [33]		Species or species habitat may occur within area	In buffer area only
Balaenoptera edeni			
Bryde's Whale [35]		Species or species habitat may occur within area	In buffer area only
Balaenoptera musculus			
Blue Whale [36]	Endangered	Species or species habitat may occur within area	In buffer area only
Caperea marginata			
Pygmy Right Whale [39]		Foraging, feeding or related behaviour ma occur within area	-
<u>Delphinus delphis</u> Common Dolphin, Short-beaked Common Dolphin [60]		Species or species habitat may occur within area	In buffer area only
Eubalaena australis			
Southern Right Whale [40]	Endangered	Species or species habitat likely to occur within area	In buffer area only
Grampus griseus			
Risso's Dolphin, Grampus [64]		Species or species habitat may occur within area	In buffer area only

Lagenorhynchus obscurus Dusky Dolphin [43]

Megaptera novaeangliae Humpback Whale [38] Species or species In buffer area only habitat may occur within area

Species or species In buffer area only habitat known to occur within area

Current Scientific Name	Status	Type of Presence	Buffer Status
Orcinus orca			
Killer Whale, Orca [46]		Species or species habitat may occur within area	In buffer area only
Sousa sahulensis as Sousa chinensis			
Australian Humpback Dolphin [87942]		Species or species habitat likely to occur within area	•
Stenella attenuata			
Spotted Dolphin, Pantropical Spotted Dolphin [51]		Species or species habitat may occur within area	In buffer area only
Tursiops aduncus			
Indian Ocean Bottlenose Dolphin, Spotted Bottlenose Dolphin [68418]		Species or species habitat likely to occur within area	•
Tursiops truncatus s. str.			
Bottlenose Dolphin [68417]		Species or species habitat may occur within area	In buffer area only

Extra Information

State and Territory Reserves			[Resource Information]
Protected Area Name	Reserve Type	State	Buffer Status
Narrabeen	Aquatic Reserve	NSW	In buffer area only

EPBC Act Referrals			[Resou	rce Information]
Title of referral	Reference	Referral Outcome	Assessment Status	Buffer Status
Not controlled action				
Construction of a high-capacity fibre optic submarine cable	2006/2914	Not Controlled Action	Completed	In feature area
Demolition of Ablutions Block, Snapper Island, NSW	2018/8303	Not Controlled Action	Completed	In buffer area only
Improving rabbit biocontrol: releasing another strain of RHDV, sthrn two	2015/7522	Not Controlled Action	Completed	In feature area

another strain of RHDV, sthrn two thirds of Australia

Not controlled action (particular mann	er)			
<u>Japan-Guam-Australia (JGA) Fibre</u> Optic Cable project	2016/7795	Not Controlled Action (Particular Manner)	Post-Approval	In buffer area only

Referral decision

Title of referral	Reference	Referral Outcome	Assessment Status	Buffer Status
Referral decision				
Breeding program for Grey Nurse Sharks	2007/3245	Referral Decision	Completed	In buffer area only

Biologically Important Areas			
Scientific Name	Behaviour	Presence	Buffer Status
Dolphins			
Tursiops aduncus Indo-Pacific/Spotted Bottlenose Dolphin [68418]	Breeding	Likely to occur	In buffer area only
Sharks			
Carcharias taurus Grey Nurse Shark [64469]	Foraging	Known to occur	In buffer area only
Whales			
Megaptera novaeangliae Humpback Whale [38]	Foraging	Known to occur	In buffer area only

Bioregional Assessments			
SubRegion	BioRegion	Website	Buffer Status
Sydney	Sydney Basin	BA website	In feature area

Caveat

1 PURPOSE

This report is designed to assist in identifying the location of matters of national environmental significance (MNES) and other matters protected by the Environment Protection and Biodiversity Conservation Act 1999 (Cth) (EPBC Act) which may be relevant in determining obligations and requirements under the EPBC Act.

The report contains the mapped locations of:

- World and National Heritage properties;
- Wetlands of International and National Importance;
- Commonwealth and State/Territory reserves;
- distribution of listed threatened, migratory and marine species;
- listed threatened ecological communities; and
- other information that may be useful as an indicator of potential habitat value.

2 DISCLAIMER

This report is not intended to be exhaustive and should only be relied upon as a general guide as mapped data is not available for all species or ecological communities listed under the EPBC Act (see below). Persons seeking to use the information contained in this report to inform the referral of a proposed action under the EPBC Act should consider the limitations noted below and whether additional information is required to determine the existence and location of MNES and other protected matters.

Where data are available to inform the mapping of protected species, the presence type (e.g. known, likely or may occur) that can be determined from the data is indicated in general terms. It is the responsibility of any person using or relying on the information in this report to ensure that it is suitable for the circumstances of any proposed use. The Commonwealth cannot accept responsibility for the consequences of any use of the report or any part thereof. To the maximum extent allowed under governing law, the Commonwealth will not be liable for any loss or damage that may be occasioned directly or indirectly through the use of, or reliance

3 DATA SOURCES

Threatened ecological communities

For threatened ecological communities where the distribution is well known, maps are generated based on information contained in recovery plans, State vegetation maps and remote sensing imagery and other sources. Where threatened ecological community distributions are less well known, existing vegetation maps and point location data are used to produce indicative distribution maps.

Threatened, migratory and marine species

Threatened, migratory and marine species distributions have been discerned through a variety of methods. Where distributions are well known and if time permits, distributions are inferred from either thematic spatial data (i.e. vegetation, soils, geology, elevation, aspect, terrain, etc.) together with point locations and described habitat; or modelled (MAXENT or BIOCLIM habitat modelling) using

Where little information is available for a species or large number of maps are required in a short time-frame, maps are derived either from 0.04 or 0.02 decimal degree cells; by an automated process using polygon capture techniques (static two kilometre grid cells, alpha-hull and convex hull); or captured manually or by using topographic features (national park boundaries, islands, etc.).

In the early stages of the distribution mapping process (1999-early 2000s) distributions were defined by degree blocks, 100K or 250K map sheets to rapidly create distribution maps. More detailed distribution mapping methods are used to update these distributions

4 LIMITATIONS

The following species and ecological communities have not been mapped and do not appear in this report:

- threatened species listed as extinct or considered vagrants;
- some recently listed species and ecological communities;
- some listed migratory and listed marine species, which are not listed as threatened species; and
- migratory species that are very widespread, vagrant, or only occur in Australia in small numbers.

The following groups have been mapped, but may not cover the complete distribution of the species:

listed migratory and/or listed marine seabirds, which are not listed as threatened, have only been mapped for recorded
seals which have only been mapped for breeding sites near the Australian continent

The breeding sites may be important for the protection of the Commonwealth Marine environment.

Refer to the metadata for the feature group (using the Resource Information link) for the currency of the information.

Acknowledgements

This database has been compiled from a range of data sources. The department acknowledges the following custodians who have contributed valuable data and advice:

-Office of Environment and Heritage, New South Wales -Department of Environment and Primary Industries, Victoria -Department of Primary Industries, Parks, Water and Environment, Tasmania -Department of Environment, Water and Natural Resources, South Australia -Department of Land and Resource Management, Northern Territory -Department of Environmental and Heritage Protection, Queensland -Department of Parks and Wildlife, Western Australia -Environment and Planning Directorate, ACT -Birdlife Australia -Australian Bird and Bat Banding Scheme -Australian National Wildlife Collection -Natural history museums of Australia -Museum Victoria -Australian Museum -South Australian Museum -Queensland Museum -Online Zoological Collections of Australian Museums -Queensland Herbarium -National Herbarium of NSW -Royal Botanic Gardens and National Herbarium of Victoria -Tasmanian Herbarium -State Herbarium of South Australia -Northern Territory Herbarium -Western Australian Herbarium -Australian National Herbarium, Canberra -University of New England -Ocean Biogeographic Information System -Australian Government, Department of Defence Forestry Corporation, NSW -Geoscience Australia -CSIRO -Australian Tropical Herbarium, Cairns -eBird Australia -Australian Government – Australian Antarctic Data Centre -Museum and Art Gallery of the Northern Territory -Australian Government National Environmental Science Program

-Australian Institute of Marine Science

-Reef Life Survey Australia

-American Museum of Natural History

-Queen Victoria Museum and Art Gallery, Inveresk, Tasmania

-Tasmanian Museum and Art Gallery, Hobart, Tasmania

-Other groups and individuals

The Department is extremely grateful to the many organisations and individuals who provided expert advice and information on numerous draft distributions.

Please feel free to provide feedback via the Contact Us page.

© Commonwealth of Australia

Department of Agriculture Water and the Environment GPO Box 858 Canberra City ACT 2601 Australia +61 2 6274 1111